# FOR FACILITY SITE IMPROVEMENTS

# SITE DEVELOPMENT PLANS HEARD COUNTY EMA

#### PROJECT CONSULTANTS AND CONTACT INFORMATION

OWNER / DEVELOPER HEARD COUNTY BOARD OF COMMISSIONERS 201 PARK AVENUE FRANKLIN, GA 30217 CONTACT: 706-675-3821 24-HOUR CONTACT: FELICIA ADAMS FELICIAADAMS@HEARDCOUNTYGA.COM CIVIL ENGINEER CARTER ENGINEERING CONSULTANTS, INC. 1010 COMMERCE DRIVE BOGART, GA 30622 CONTACT: 770.725.1200 BRIAN KIMSEY, P.E. BRIAN@CARTERENGINEERING.COM

SURVEYOR CARTER ENGINEERING CONSULTANTS 1010 COMMERCE DRIVE BOGART, GA 30622 CONTACT: 770.725.1200 MICHAEL FOLEY, GA RLS #3346

DESIGN BENCHMARK 50% DD OWNER REVIEW DRAWING STATUS NOT FOR CONSTRUCTION

ENGINEERING

**DCARTER** 

## **PROJECT LOCATION**

HIGHWAY 100 FRANKLIN, GA 30217

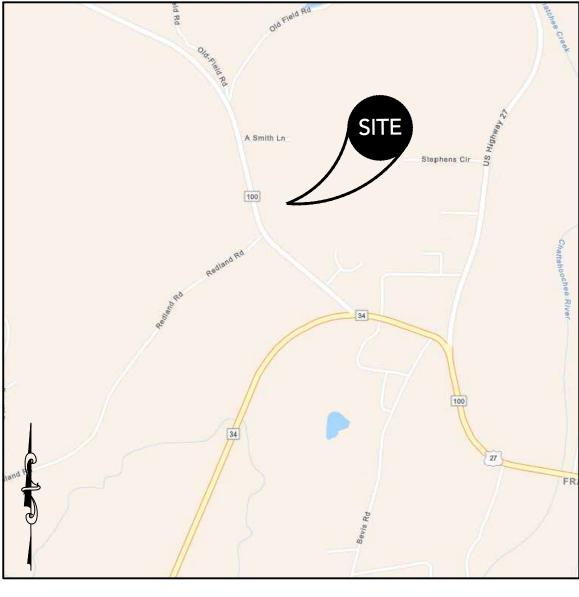
# CONSTRUCTION ENTRANCE

33.291182 NORTH -85.118333 WEST

### PARCEL ID NUMBER

0030 0073

25.33 ACRES DISTURBED AREA 1.8 ACRES PROJECT TRACT



SITE LOCATION MAP NOT TO SCALE

IEET NUMBER	SHEET TITLE
C 1.0	COVER SHEET
C 1.0	GENERAL NOTES
C 3.0	EXISTING SITE PLAN
C 4.0	OVERALL SITE PLAN
C 4.1	SITE AND GRADING PLAN
C 4.2	UTILITY PLAN
C 5.0 - C 5.5	EROSION CONTROL PLAN
C 6.0	STANDARD DETAILS
C 7.0	STRUCTURAL DETAILS
S-1	STRUCTURAL NOTES PLAN DETAILS
RE	EVISION BLOCK
VISION NUMBER	REVISION DATE & DESCRIPTION
ISSUE 1	12.12.23 - INITIAL SUBMITTAL
	02.02.24 - FOUNDATION PLAN ADDED
ISSUE 2	
ISSUE 3	
ISSUE 3 ISSUE 4 ISSUE 5	 
ISSUE 3 ISSUE 4	 
ISSUE 3 ISSUE 4 ISSUE 5	
ISSUE 3 ISSUE 4 ISSUE 5 ISSUE 6	
ISSUE 3 ISSUE 4 ISSUE 5 ISSUE 6 ISSUE 7	

# ALL RIGHTS RESERVED

THIS DRAWING AND ALL THE INFORMATION CONTAINED HEREIN IS THE PROPERTY OF CARTER ENGINEERING CONSULTANTS INC. AND IS TO BE RETAINED IN CONFIDENCE. WITHOUT WRITTEN PERMISSION OF AN OFFICER OF CARTER ENGINEERING CONSULTANTS, INC. THIS PLAN IS NOT TO BE DUPLICATED, SENT, SHOWN OR USED FOR ANY OTHER PURPOSE THAN TC DISCLOSE TO THE RECIPIENT A DESIGN CONCEPT SPECIFIC TO THE PROJECT SHOWN HEREIN. THIS PLAN SET, INCLUDING ALL IARD COPIES AND ELECTRONIC FILES, IS TO BE RETURNED TO CARTER ENGINEERING CONSULTANTS, INC. UPON DEMAND

# **GENERAL PLAN SET NOTES**

- THE ENGINEER IS NOT RESPONSIBLE FOR COST CHANGES DURING CONCEPTUAL, PRELIMINARY, OR DESIGN PHASE. BIDS & QUOTES SHALL BE BASED ON PLAN SETS LABELED "ISSUE FOR BID" ON THE REVISION BLOCK.
- BIDS & QUOTES SHALL BE REVISED BASED ON PLANS LABELED "ISSUE FOR CONSTRUCTION" ON THE REVISION BLOCK. IF DISCREPANCIES ARE ENCOUNTERED DURING CONSTRUCTION THAT REQUIRE DEVIATION FROM THIS PLAN SET, THE
- ENGINEER SHOULD BE NOTIFIED FOR UPDATED PLANS AND/ OR FIELD CHANGES.
- THE ENGINEER IS NOT RESPONSIBLE FOR DESIGN OR CONSTRUCTION COST ASSOCIATED WITH FIELD CHANGES OR DEVIATION FROM THIS PLAN SET DUE TO UNFORESEEN SITE CONDITIONS, CLIENT MODIFICATION REQUEST AND/ OR CONTRACTOR CHANGES.
- THE ENGINEER IS NOT RESPONSIBLE FOR THE EFFICACY OF FIELD CHANGES OR DEVIATION FROM THIS PLAN SET IN ANYWAY, UNLESS CHANGES ARE DIRECTED BY THE ENGINEER
- Z ARTER ENGINEERING 51 MARS HILL ROAD JITE 2000 /ATKINSVILLE, GA 30677 770.725.1200 770.725.1204 ww.carterengineering.cor NO. 26703 PEOFESSIONAL Huw FUGINEER BRIAN KIT GSWCC Level II Certification No. 00000003007 Ο 2 S D SIT ш SHEET TITLE: COVER SHEET NUMBER: C 1.0 PROJECT NUMBER: 23002HCG

12.12.23

- 1. THE DRAWINGS AND SPECIFICATIONS ARE INTENDED TO COVER A COMPLETE PROJECT, READY TO USE, AND ALL ITEMS NECESSARY FOR A COMPLETE AND WORKABLE JOB SHALL BE FURNISHED AND INSTALLED. ANY DISCREPANCY SHALL BE IMMEDIATELY REPORTED TO THE OWNER OR HIS REPRESENTATIVE.
- NOTIFY THE INSPECTOR OF THE LOCAL GOVERNING AUTHORITY 24 HOURS BEFORE EVERY PHASE OF CONSTRUCTION
- ALL WORK SHALL COMPLY WITH ALL APPLICABLE LOCAL, STATE, AND FEDERAL CODES. ALL NECESSARY LICENSES AND PERMITS SHALL BE OBTAINED BY THE CONTRACTOR, AT HIS EXPENSE, UNLESS ALREADY OBTAINED BY THE OWNER.
- THE CONTRACTOR SHALL COORDINATE LOCATION AND INSTALLATION OF ALL UNDERGROUND UTILITIES AND APPURTENANCES TO MINIMIZE DISTURBING CURBING, PAVING, AND ALL OTHER UTILITIES.
- THE EXISTING UTILITIES SHOWN ARE FOR THE CONTRACTOR'S CONVENIENCE ONLY. THERE MAY BE OTHER UTILITIES NOT SHOWN ON THESE DRAWINGS. THE UTILITIES SHOWN ARE THOSE LOCATED BY THE SURVEYOR OF RECORD. THE ENGINEER ASSUMES NO RESPONSIBILITY FOR THE LOCATION OF THE UTILITIES SHOWN. IT SHALL BE THE CONTRACTOR'S RESPONSIBILITY TO VERIFY THE LOCATIONS OF ALL UTILITIES WITHIN THE LIMITS OF WORK. ALL DAMAGE MADE TO EXISTING UTILITIES BY THE CONTRACTOR SHALL BE THE SOLE RESPONSIBILITY OF THE CONTRACTOR.
- DEVIATIONS FROM THESE PLANS AND SPECIFICATIONS WITHOUT PRIOR CONSENT OF THE ENGINEER AND THE MUNICIPALITY MAY CAUSE FOR THE WORK TO BE UNACCEPTABLE.
- 7. ALL MATERIALS SHALL BE NEW UNLESS USED OR SALVAGED MATERIALS ARE AUTHORIZED BY THE OWNFR 8. THE CONTRACTOR SHALL FURNISH AND MAINTAIN ALL NECESSARY BARRICADES AROUND THE WORK
- AND SHALL PROVIDE PROTECTION AGAINST WATER DAMAGE AND SOIL EROSION.
- ALL WORK SHALL BE PERFORMED IN A FINISHED AND WORKMANLIKE MANNER TO THE ENTIRE SATISFACTION OF THE OWNER, AND IN ACCORDANCE WITH THE BEST RECOGNIZED TRADE PRACTICES. ). THE CONTRACTOR SHALL PROVIDE SHEETING AND SHORING FOR ALL TRENCH CONSTRUCTION IN
- ACCORDANCE WITH OSHA GUIDELINES. 11. ALL PIPE LENGTHS SHOWN ARE TO THE CENTERLINE OF THE STRUCTURES UNLESS SPECIFICALLY NOTED.
- 12. PIPES (STORM AND SANITARY SEWER) SHALL BE LAID ON SMOOTH, CONTINUOUS GRADES WITH NO VISIBLE BENDS AT THE JOINTS
- BEDDING REQUIREMENTS SPECIFIED HEREIN ARE TO BE CONSIDERED AS MINIMUM REQUIRED FOR RELATIVELY DRY STABLE EARTH CONDITIONS. ADDITIONAL BEDDING SHALL BE REQUIRED FOR ROCK TRENCHES TO PROVIDE SUCH ADDITIONAL BEDDING AS REQUIRED TO PROPERLY CONSTRUCT WORK.
- 14. ALL STORM DRAINAGE INLET STRUCTURES SHALL HAVE METAL RING AND COVER FOR ACCESS.
- 15. ALL ANGLES SHOWN ARE 90 DEGREES UNLESS SHOWN OTHERWISE.
- 16. ALL GRADES SHOWN ARE FINISHED GRADES. CONTRACTOR SHALL VERIFY DIMENSIONS, GRADES, AND EXISTING ELEVATIONS PRIOR TO CONSTRUCTION. 17. CONCRETE CURBS SHALL BE CONSTRUCTED IN ACCORDANCE WITH THE DETAILS SHOWN ON PLANS.
- MATERIALS, EQUIPMENT, METHODS OF CONSTRUCTION AND WORKMANSHIP SHALL CONFORM TO STATE D.O.T. STANDARD SPECIFICATIONS.
- 18. ALL CONCRETE SHALL HAVE 3000 PSI COMPRESSIVE STRENGTH AFTER 28 DAYS, WITH A MAXIMUM SLUMP OF FOUR (4) INCHES, UNLESS SPECIFIED OTHERWISE.
- 19. ALL EXPOSED CONCRETE SHALL HAVE A FINE HAIR BROOMED FINISH.
- ). PARKING AND DRIVEWAY BASE COURSE AND ASPHALTIC CONCRETE SURFACE AND PRIME MATERIALS, EQUIPMENT, METHODS FOR CONSTRUCTION AND WORKMANSHIP SHALL CONFORM TO STATE D.O.T. STANDARD SPECIFICATIONS.
- 21. CONTRACTOR TO FIELD VERIFY ALL STORM, SANITARY, WATER AND OTHER UTILITIES LOCATIONS AND INVERTS PRIOR TO INSTALLATION OF ANY UTILITIES. NOTIFY ENGINEER PRIOR TO PROCEEDING WITH ANY WORK IF DISCREPANCIES FOUND.
- 22. THE USE OF CONCRETE THRUST BLOCKS FOR THE INSTALLATION OF WATER MAINS IS STRICTLY PROHIBITED. PRESSURE PIPE FITTINGS AND OTHER ITEMS REQUIRING RESTRAINT SHALL BE RESTRAINED USING METHODS SPECIFIED AND APPROVED BY COUNTY/CITY TECHNICAL STANDARDS, SPECIFICATIONS AND REGULATIONS. THE PREFERRED METHOD OF RESTRAINT IS THROUGH THE USE OF "MEGA-LUGS" OR "MJR" DEVICES.
- 23. ALL DIMENSIONS ARE MEASURED TO THE BACK OF CURB UNLESS OTHERWISE NOTED.

#### EARTHWORK SPECIFICATIONS

- CLEARING AND GRUBBING
- CLEARING AND GRUBBING SHALL CONSIST OF CLEARING THE SURFACE OF THE GROUND OF THE DESIGNATED AREAS OF ALL TREES, LOGS, SNAGS, BRUSH, UNDERGROWTH, HEAVY GROWTH OF GRASS WEEDS, FENCE STRUCTURES, DEBRIS AND RUBBISH OF ANY NATURE, NATURAL OBSTRUCTIONS SUCH AS OBJECTIONABLE SOIL MATERIAL UNSATISFACTORY FOR FOUNDATIONS. IT SHALL ALSO CONSIST OF GRUBBING OF STUMPS, ROOTS FOUNDATIONS AND DISPOSAL OF ALL SUCH MATERIAL. ALL HOLES REMAINING AFTER THE GRUBBING OPERATION IN EMBANKMENT AREAS AND IN EXCAVATION AREAS LESS THAN TWO (2) FEET IN DEPTH, SHALL HAVE SIDES BROKEN DOWN AND LEVELED IF NECESSARY TO FLATTEN OUT SLOPES. REFILLED WITH ACCEPTABLE MATERIAL THAT IS PROPERLY COMPACTED IN LAYERS BY TAMPERS, ROLLERS OR CONSTRUCTION EQUIPMENT.
- BURNING ON SITE IS NOT PERMITTED WITHOUT WRITTEN APPROVAL OF THE LOCAL GOVERNING AUTHORITIES HAVING JURISDICTION.
- EXISTING TREES OUTSIDE OF GRADING LIMITS LINE:
- TREES AND VEGETATION TO BE SAVED SHALL BE PROTECTED FROM DAMAGE BY A FENCE BARRICADE PRIOR TO, OR DURING, CLEARING OPERATIONS. TREES TO BE REMOVED FROM THE AREA OUTSIDE THE LIMITS OF GRADING OR FROM SPECIFICALLY DESIGNATED AREAS WITHIN THE CONSTRUCTION AREAS. IF, IN THE OPINION OF THE ENGINEER, A CONTRACTOR DAMAGES A TREE NOT TO BE REMOVED, THE CONTRACTOR WILL BE FINED A PREDETERMINED AMOUNT FOR FACH DAMAGED TREE. THE CONTRACT SHALL ALSO BE RESPONSIBLE FOR ALL COSTS ASSOCIATED IN REMOVING THE DAMAGED TREE FROM THE SITE.
- FILL:
- ALL VEGETATION SUCH AS ROOTS, BRUSH, HEAVY GROWTH OF GRASS, TOPSOIL, ALL DECAYED VEGETABLE MATTER, RUBBISH, AND OTHER UNSUITABLE MATERIAL WITHIN THE AREA UPON WHICH FILL IS TO BE PLACED SHALL BE STRIPPED OR BE OTHERWISE REMOVED BEFORE THE FILL OPERATION IS STARTED. IN NO CASE SHALL UNSUITABLE MATERIAL REMAIN IN OR UNDER THE FILL AREA. SLOPED GROUND SURFACE STEEPER THAN ON VERTICAL TO FOUR HORIZONTAL, ON WHICH FILL IS TO BE PLACED, SHALL BE PLACED, STEPPED OR BENCHED IN SUCH A MANNER THAT THE FILL TO BE PLACED SHALL BE 97 PERCENT OF THE MAXIMUM LABORATORY DRY DENSITY ACCORDING TO STANDARD PROCTOR (AASHTO T99, ASTM D-698). MOISTURE CONTENT SHALL BE WITHIN 3 PERCENT OF THE OPTIMUM MOISTURE CONTENT. PROOF ROLL THE AREAS TO BE FILLED OR ON WHICH STRUCTURES ARE TO BE PLACED. A LOADED DUMP TRUCK OR OTHER RUBBER TIRED EQUIPMENT SHALL BE USED FOR PROOF ROLLING. OVERLAPPING PASSES OF A VEHICLES SHOULD BE MADE ACROSS THE SITE IN ONE DIRECTION AND THEN PERPENDICULAR TO THE ORIGINAL DIRECTION OF ROLLING.
- 2. ANY YIELDING, PUMPING OR SOFT AREAS SHOULD BE CUT OUT AND REPLACED WITH FILL COMPACTED AS DESCRIBED HEREIN.
- GM, GC, SW, SM, SC, ML AND CL. SOIL CLASSIFIED AS PT, OH, OL, CH AND MH ARE NOT SATISFACTORY AS COMPACTED FILL
- 4. FILLS AND EMBANKMENTS SHALL BE CONSTRUCTED AT THE LACTATIONS AND TO THE LINES AND GRADES INDICATED ON CONSTRUCTION PLANS. THE SLOPE SHALL NOT EXCEED 2 FOOT HORIZONTAL TO 1 FOOT VERTICAL (3 FOOT HORIZONTAL TO 1 FOOT VERTICAL IN THE PUBLIC RIGHT OF WAY). THE COMPLETED FILL SHALL CORRESPOND TO THE SHAPE OF THE TYPICAL SECTIONS INDICATED ON THE CONSTRUCTION PLANS. MATERIAL REMOVED FROM THE EXCAVATION SHALL BE USED IN FORMING THE FILL. FILL MATERIAL SHALL BE REASONABLY FREE FROM ROOTS, OTHER ORGANIC MATERIAL, TRASH AND STONES HAVING MAXIMUM DIMENSIONS GREATER THAN 6 INCHES (4 INCHES IN TRENCHES FOR UTILITIES). NO FROZEN MATERIAL WILL BE PERMITTED IN THE FILL. STONES HAVING A MAXIMUM DIMENSION OF 4 INCHES WILL NOT BE PERMITTED IN THE UPPER SIX INCHES OF FILL OR EMBANKMENT OR UTILITY TRENCH. THE MATERIAL SHALL BE PLACED IN SUCCESSIVE HORIZONTAL LAYERS NOT MORE THAN 8 INCHES THICK. UNLESS OTHERWISE NOTED. IN LOOSE DEPTH FOR THE WIDTH OF THE CROSS-SECTION AND SHALL BE COMPACTED TO AT LEAST 97 PERCENT OF THE MAXIMUM LABORATORY DRY DENSITY ACCORDING TO STANDARD PROCTOR (ASTM D-698, AASHTO T-99). MOISTURE SHALL BE WITHIN 3 PERCENT OF THE OPTIMUM MOISTURE CONTENT. THE TOP 12 INCHES OF THE PAVING, PARKING AND/OR ROADWAY SUB-GRADE SHALL BE COMPACTED TO 97 PERCENT OF THE MAXIMUM DRY DENSITY (STANDARD PROCTOR). EACH LIFT SHALL BE ROLLED WITH A VIBRATORY ROLLER, A SHEEPSFOOT ROLLER, OR A LOADED RUBBER TIRED DUMP TRUCK, SCRAPER OR LOADER. IF THE SOIL IS TOO DRY, A WATER TRUCK WITH SPREADER BAR OR SPRAY HOSE SHALL BE USED TO BRING THE SOIL TO THE PROPER MOISTURE RANGE. THE WATER SHALL BE THOROUGHLY AND PROPERLY MIXED WITH THE SOIL PRIOR TO COMPACTION
- STORM DRAIN PIPES SHALL BE PLACED ON FIRM BOTTOM AND HAND TAMPED TO SAFE UP THE PIPE. A CUSHION OF SOIL SHALL BE TAMPED ABOVE THE CROWN OF THE PIPE IN ACCORDANCE WITH THE PIPE MANUFACTURER'S RECOMMENDATIONS SO THAT THE HEAVIER COMPACTION EQUIPMENT CAN THEN BE USED TO BRING THE SOIL TO A DENSITY AS DESCRIBED ABOVE FOR FILL AREAS.
- . IF SOILS INVESTIGATION REPORT IS PROVIDED, THEN FOLLOW THE RECOMMENDATIONS OF THE REPORT IF THEY EXCEED THE RECOMMENDATIONS OF THESE SPECIFICATIONS. TOPSOIL:
- UNLESS OTHERWISE SPECIFIED, AREAS DESIGNATED FOR GRADING OPERATIONS THAT CONTAIN A BLANKET OF TOPSOIL SHALL BE STRIPPED AND PLACED IN CONVENIENT STOCKPILES FOR LATER USE AS A TOPSOIL BLANKET ON THE NEW GRADED AREAS SPECIFIED HEREIN, OR AS DESIGNATED, TOPSOIL SHALL BE STRIPPED FROM ALL AREAS DESIGNATED TO RECEIVE FILL. THE STRIPPING OF MATERIAL FOR TOPSOIL SHALL BE CAREFULLY DETERMINED AND ONLY THE QUANTITY REQUIRED SHALL BE STOCKPILED. MATERIAL STOCKPILED SHALL BE STORED IN A SATISFACTORY MANNER TO AFFORD PROPER DRAINAGE. WHEN GRADING OPERATIONS PERMIT, INSTEAD OF STOCKPILING, THE TOPSOIL SHALL BE HAULED AND SPREAD DIRECTLY ON THE AREAS DESIGNATED TO RECEIVE TOPSOIL.
- ROCK EXCAVATION:
- 1. IF ROCK IS ENCOUNTERED, CLEAR AWAY EARTH TO EXPOSE MATERIAL. NOTIFY OWNER AND RECEIVE WRITTEN INSTRUCTIONS PRIOR TO EXCAVATION, REMOVE ROCK TO A DEPTH OF 6 INCHES BELOW AND 8 INCHES ON EACH SIDE OF PIPES IN TRENCHES. A MEASUREMENT OF EXTENT OF ROCK TO BE REMOVED SHALL BE MADE. ROCK EXCAVATION SHALL BE PAID FOR IN ACCORDANCE WITH AGREEMENT WITH THE OWNER.

DEMOLITION NOTES

- EXISTING STRUCTURES & FACILITIES:
- 1. THE LOCATIONS OF ALL EXISTING FACILITIES SHOWN ON THIS PLAN HAVE BEEN DETERMINED FROM THE BEST INFORMATION AVAILABLE AND ARE GIVEN FOR THE CONVENIENCE OF THE CONTRACTOR. THE ENGINEER / LANDSCAPE ARCHITECT ASSUMES NO RESPONSIBILITY FOR THEIR ACCURACY. PRIOR TO THE START OF ANY DEMOLITION ACTIVITY, THE CONTRACTOR SHALL NOTIFY THE UTILITY COMPANIES FOR ON-SITE LOCATIONS OF EXISTING UTILITIES.
- 2. THE CONTRACTOR SHALL FURNISH ALL MATERIALS, LABOR, SUPERVISION AND EQUIPMENT REQUIRED FOR THE ORDERLY DEMOLITION AND REMOVAL OF EXISTING STRUCTURES, PAVEMENT, AND UTILITIES AS SHOWN ON THE DRAWINGS AND DESCRIBED HEREIN.
- 3. THE CONTRACTOR IS REQUIRED TO FAMILIARIZE HIM/HERSELF WITH THE STRUCTURES TO BE DEMOLISHED, A BRIEF DESCRIPTION OF THE STRUCTURES PROPOSED TO BE INSTALLED AND DEMOLISHED ARE INCLUDED FOR THE CONTRACTOR'S CONVENIENCE ONLY.
- 4. THE FOLLOWING LIST OF STRUCTURES REQUIRING DEMOLITION IS INCLUDED FOR THE CONTRACTOR'S CONVENIENCE ONLY. THE DRAWINGS INDICATE THE SCOPE OF THE DEMOLITION WHERE DEMOLITION IS REQUIRED (SEE CORRESPONDING PLANS):
- 4.1. DEMOLITION AND REMOVAL OF EXISTING ON-SITE ASPHALT, CONCRETE, PAVING, AND CURBING TO LIMITS OF DISTURBANCE/DEMOLITION AS SHOWN ON THE CORRESPONDING PLANS. CONTRACTOR TO VERIFY AND COORDINATE ANY DISCREPANCIES AND/OR CONCERNS WITH ENGINEER/LANDSCAPE ARCHITECT ACCORDINGLY.
- 5. ALL ON-SITE UNDERGROUND STRUCTURES AND PIPING MUST BE COMPLETELY REMOVED AND OVER-EXCAVATED BY A MINIMUM OF 12" BENEATH THE STRUCTURES. CONTRACTOR SHALL USE APPROVED FILLING MATERIAL FOR FILLING THESE AREAS. FILL SHALL BE CLEAN WITH LESS THAN 50% PASSING THE #200 SIEVE, PLASTICITY INDEX LESS THAN 10, WITH MAXIMUM PARTICLE SIZE OF 1.25 INCHES, AND SHALL BE PLACED IN LOOSE LIFTS NOT EXCEEDING 8 INCHES IN THICKNESS AND
- 6. ALL EXISTING STRUCTURES, PAVEMENTS, SLABS, FOUNDATIONS, STEPS AND OTHER EXISTING FEATURES INDICATED ON THE DRAWINGS TO BE REMOVED SHALL BE DEMOLISHED AND REMOVED BY THE CONTRACTOR. REMOVE NO STRUCTURE SUBSTANTIALLY AS A WHOLE. DEMOLISH COMPLETELY ON THE PREMISES
- 7. ALL EXISTING SEWERS, PIPING, UTILITIES SHOWN ARE NOT TO BE INTERPRETED AS THE EXACT LOCATION, OR AS THE ONLY OBSTACLES THAT MAY OCCUR ON THE SITE. CONTRACTOR SHALL VERIFY EXISTING CONDITIONS AND PROCEED WITH CAUTION AROUND ANY ANTICIPATED FEATURES. CONTRACTOR SHALL GIVE NOTICE TO ALL UTILITY COMPANIES REGARDING DESTRUCTION AND REMOVAL OF ALL SERVICE LINES AND CAP ALL LINES BEFORE PROCEEDING WITH THE WORK.
- 8. CONTRACTOR SHALL PROVIDE ADEQUATE PROTECTION FOR PERSON AND PROPERTY AT ALL TIMES. HE OR SHE SHALL EXECUTE THE WORK IN A MANNER THAT AVOIDS HAZARDS TO PERSONS AND PROPERTY AND THAT PREVENTS INTERFERENCE WITH THE USE AND ACCESS TO ADJACENT PROPERTIES, BUILDINGS, AND ADJACENT STREETS. STREETS AND SIDEWALKS SHALL NOT BE BLOCKED BY DEBRIS AND FOUIPMENT
- 9. CONTRACTOR MUST STOP OPERATION AND NOTIFY THE OWNER FOR PROPER DIRECTION IF ANY ENVIRONMENTAL OR HEALTH RELATED CONTAMINATE IS ENCOUNTERED DURING THE DEMOLITION AND/OR EXCAVATION PROCESS.
- DISPOSAL:
- 10. REMOVE AND LEGALLY DISPOSE OF ALL OTHER RUBBISH, RUBBLE, AND DEBRIS. ALL REFUSE AND MISCELLANEOUS ITEMS TO BE REMOVED, THAT ARE NOT TO BE STOCKPILED FOR LATER USE ON THE PROJECT OR DELIVERED TO THE OWNER, SHALL BE LEGALLY DIPOSED OF OFF-SITE BY THE CONTRACTOR IN ACCORDANCE WITH ANY AND ALL APPLICABLE LAWS, STANDARDS, AND REGULATIONS SET FORTH BY LOCAL, STATE, AND FEDERAL OFFICIALS THAT GOVERN THE DISPOSAL OF WASTE AND DEBRIS.
- PAVEMENT REMOVAL:
- 11. WHERE EXISTING PAVEMENT IS TO BE REMOVED, CONTRACTOR SHALL SAW-CUT THE SURFACING LEAVING A UNIFORM AND STRAIGHT EDGE WITH THE MINIMAL DISTURBANCE POSSIBLE TO THE REMAINING ADJACENT SURFACING. IF CONSTRUCTION RESULTS IN RAVELING OF THE SAW-CUT SURFACE, RECUT BACK FROM THE RAVELED EDGE PRIOR TO RESTORATION.
- 12. WHERE EXISTING PAVEMENT, CURB, CURB AND GUTTER, SIDEWALK, DRIVEWAY OR VALLEY GUTTER IS TO BE REMOVED FOR THE PURPOSE OF CONSTRUCTION OR REMOVING BOX CULVERTS, PIPE, INLETS, MANHOLES, APPURTENANCES, FACILITIES OR STRUCTURES, SAID PAVEMENT, ETC., THE SAID OR PROPOSED STRUCTURE SHALL BE REPLACED AND RESTORED IN EQUAL OR BETTER CONDITION THAN THE ORIGINAL. THE CONTRACTOR SHALL PROVIDE ALL NECESSARY LABOR, MATERIALS, EQUIPMENT, TOOLS, SUPPLIES, AND ANY OTHER NECESSARY EQUIPMENT AS REQUIRED BY PROJECT AND SITE REQUIREMENTS.
- ACCESS:
- 13. CONTINUOUS ACCESS SHALL BE MAINTAINED FOR THE SURROUNDING PROPERTIES AT ALL TIMES DURING THE DEMOLITION PROCESS OF THE EXISTING FACILITIES AND SITE.

PERMITTING:

- 14. IT IS THE CONTRACTOR'S RESPONSIBILITY TO OBTAIN ANY REQUIRED PERMITTING FOR DEMOLITION WITH ALL REQUIREMENTS PRIOR TO COMMENCING OF DEMOTION WORK.
- 15. IT IS THE CONTRACTOR'S SOLE RESPONSIBILITY TO DETERMINE THE EXTENT OF DEMOLITION REQUIRED IN ORDER TO PERFORM THE CONTRACT WORK FOR THIS PROJECT. THE CONTRACTOR SHALL CONDUCT SITE VISITS AND SHALL EXAMINE ALL OF THE INFORMATION WITHIN THESE DOCUMENTS AND ALL DISCREPANCIES AND/OR OMISSIONS SHALL BE BROUGHT TO THE ATTENTION OF THE LEAD ENGINEER/ARCHITECT PRIOR TO BID SUBMITTAL.
- 16. CONTRACTOR SHALL LIMIT ALL DEMOLITION ACTIVITY TO THAT AREA DELINEATED IN THE DRAWING AND APPROVED BY OFFICIALS.
- 17. ALL OTHER EXISTING UTILITIES INCLUDING BUT NOT LIMITED TO STORM DRAINAGE, GAS, ELECTRIC, TELEPHONE, AND WATER & SEWER SHALL BE PRESERVED AND PROTECTED AT ALL TIMES AS NEEDED AND AS REQUIRED.

STAKING AND SURVEYING NOTES

- STAKING:
- 1. THE CONTRACTOR SHALL PERFORM ALL CONSTRUCTION STAKING AND CONSTRUCTION ACTIVITIES BASED ON THE LATEST APPROVED DESIGN PLANS AND/OR DESIGN FILE(S) AS PROVIDED AND AS WARRANTED BY CLIENT AND PROJECT NEEDS.
- 2. PRIOR TO COMMENCING CONSTRUCTION STAKING OR CONSTRUCTION ACTIVITIES, THE CONTRACTOR AND/OR STAKING SURVEYOR SHALL CONFIRM WITH THE PROJECT LEAD ENGINEER/ARCHITECT, WHO'S RESPONSIBLE FOR THIS PROJECT, THAT THE LATEST PLANS AND/OR DESIGN FILE(S) ARE BEING UTILIZED.
- 3. THE ENGINEER/LANDSCAPE ARCHITECT IS NOT RESPONSIBLE FOR OWNERS, CONTRACTORS OR SURVEYORS STAKING OR PERFORMING CONSTRUCTION ACTIVITIES BASED ON OUT-OF-DATE DESIGN PLANS AND/OR DESIGN FILES.
- 4. CONSTRUCTION STAKING SHALL ADHERE TO THE HORIZONTAL AND VERTICAL DATUM LISTED IN THIS CONSTRUCTION SET AND AS PROVIDED IN THE CORRESPONDING FILES, NOTES, AND/OR DRAWINGS.

TOLERANCES & DISCREPANCIES:

- 5. IF, DURING CONSTRUCTION STAKING OR CONSTRUCTION ACTIVITIES, SURVEY DISCREPANCIES ARE ENCOUNTERED WITH REGARD TO THE DESIGN PLANS OR DESIGN FILE, WORK SHOULD CEASE AND THE LEAD ENGINEER/LANDSCAPE ARCHITECT SHOULD BE NOTIFIED IMMEDIATELY TO RESOLVE THE ISSUE OR ISSUES. THE ENGINEER / LANDSCAPE ARCHITECT CAN NOT BE HELD RESPONSIBLE OR LIABLE FOR ISSUES THAT THEY HAVE NOT RECEIVED NOTIFICATION.
- 6. THE CONSTRUCTION TOLERANCES SHOWN IN THE CORRESPONDING DRAWINGS, NOTES, AND/OR FILES, IN GENERAL, REPRESENT INDUSTRY STANDARDS. HOWEVER, EXCEPTIONS CAN BE MADE IF IT DETERMINED THAT CERTAIN DEVIATED CONSTRUCTION ACTIVITIES DO NOT ADVERSELY AFFECT THE DESIGN REQUIREMENTS OR FUNCTIONALITY. THE LEAD ENGINEER/LANDSCAPE ARCHITECT WILL EVALUATE CONSTRUCTION ACTIVITIES THAT DEVIATE FROM THE DESIGN PLANS ON A CASE-BY-CASE BASIS. IF IT IS DETERMINED THAT THE CERTAIN DEVIATED CONSTRUCTION ACTIVITIES DO ADVERSELY AFFECT THE DESIGN REQUIREMENTS, FUNCTIONALITY, AND INTENT OF THE PROJECT, THE CONTRACTOR SHALL BE RESPONSIBLE FOR REPLACING OR REPAIRING ALL ITEMS TO THE PLANS AND SPECIFICATIONS AS DETERMINED AND REQUIRED BY DESIGN PROFESSIONAL, AT THE CONTRACTOR'S EXPENSE.

CIVIL ENGINEERING DESIGN TOLERANCES FOR PROJECT:

GENERAL GRADING:	±0.10 FEET	RETAINING WALLS:
ALL PIPE/CONDUITS:	±0.05 FEET	SITE FEATURES (SPC
DRAINAGE STRUCTURES:	±0.05 FEET	UTILITY ELEVATIONS
SANITARY SEWER STRUCTURES:	±0.05 FEET	EROSION CONTROL
STORMWATER POND FEATURES:	±0.05 FEET	

AS-BUILT & SPECIFICATIONS:

- 7. THE ENGINEER/LANDSCAPE ARCHITECT SHOULD BE PROVIDED WITH AN AS-BUILT SURVEY OF THE PROJECT FOR REVIEW AND APPROVAL AFTER THE PROJECT IS COMPLETE. CONTRACTOR IS RESPONSIBLE FOR COORDINATING EFFORTS WITH DESIGN PROFESSIONAL
- 8. SEE THE PROJECT SPECIFICATIONS FOR ADDITIONAL SITE SPECIFIC REQUIREMENTS REGARDING CONSTRUCTION, MATERIALS, TESTING, AND CERTIFICATIONS.

- THE PROPOSED FILL SHOULD BE LIMITED TO SOILS CLASSIFIED IN ACCORDANCE WITH ASTM D-2487 AS

COMPACTED TO AT LEAST 98% OF THE MODIFIED PROCTOR MAXIMUM DRY DENSITY (AASHTO T99).

±0.05 FEET ES (SPOT ELEV., ETC.) ±0.05 FEET TIONS: ±0.10 FFFT NTROL BMPS: ±0.05 FEET

PROJECT GEOGRAPHICAL INFORMATION PROJECT PROJECTION & DATUM: HORIZONTAL DATUM: NAD83 GEORGIA STATE PLANES, WEST ZONE, US FOOT VERTICAL DATUM: NORTH AMERICAL VERTICAL DATUM OF 1988 (NAVD88) BOUNDARY SURVEY: SURVEYOR NAME: N/A DATE OF SURVEY: N/A TRACT OR PARCEL: HORIZONTAL DATUM: NAD83 GEORGIA STATE PLANES, WEST ZONE, US FOOT VERTICAL DATUM: NORTH AMERICA VERTICAL DATUM OF 1988 (NAVD88) TOPOGRAPHIC SURVEY: SURVEYOR NAME: MICHAEL FOLEY, GA RLS #3346 DATE OF SURVEY: 10.06.23 TRACT OR PARCEL: \* HORIZONTAL DATUM: NAD83 GEORGIA STATE PLANES, WEST ZONE, US FOOT VERTICAL DATUM: NORTH AMERICAN VERTICAL DATUM OF 1988 (NAVD88)

GEOGRAPHICAL INFORMATION SYSTEMS (GIS) DATA UTILIZED: TOPOGRAPHIC DATA: FIELD RUN SURVEY PARCEL DATA: HEARD COUNTY Q PUBLIC ADDITIONAL DATA: --

GEORGIA COMP. R. & REGS. R. 180-6-.09:

THE TOPOGRAPHIC AND ELEVATION DATA SHOWN HEREON WAS OBTAINED FROM FIELD RUN SURVEY AND IS NOT CERTIFIED AS CORRECT BY THIS ENGINEER. USERS OF THIS DATA DO SO AT THEIR OWN

CIVIL	ENGINEERING	LANDSCAPE ARCH	ITECTURE	LAND	PLANNING	LAND S	SURVEY	ING	N	UNI	CIP	AL	SEI	RVI	CES
									ISSUE REVISION DATE & DESCRIPTION 1 12 12 23 - INITIAL STRMITTAL					0 7	
									*	X.		0 1 - E 8	TP LINE	8	
									GS		Level I 00000		3007		
											R' N E				
								36 SL W P: F:	51 M. ITE 2 ATKIN 770.7 770.7	ARS H 000 ISVIL 25.12 25.12		) A 306	) 677	1	
									SITE DEVELOPMENT PLANS		FOR	HEARD COUNTY EMA FACHITY SITE		IMPROVEMENIS	HIGHWAY 100 - FRANKLIN, GA 30217
								G	EN		AL		٩C	)T	ES
								PR	ł	ΗE	аме О <b>Г</b> О <b>Г</b>	R	D T `	{	
									OJE		IBER: 2 UMB	.0 ER:			
								DA	TE:		)2  12			<u>.</u>	
										(		. —	-		



CIVIL ENGINEERIN	G   LANDSCAPE ARCHITECTURE	LAND PLANNING   LAND SURVE	YINC	IM   د ا	UNIC	IPAL S	SERVIO	CES
	a R Other a R A Smith Ln	Ad Rd						
	Rediard Rd	Chattahoochee River						
Mo SWB Mo Mo SWB	iand B	100 27 FR		REVISION DATE & DESCRIPTION 12.12.23 - INITIAL SUBMITTAL				
		Bavia Rd						
	LOCATIO SCALE:		REVISIO	ISSUE 1	0 N	4 10	0 9 1	~ 8
La	PROJECT INFORMATION							
				//	E O	RG		
	DRAWING SET PREPARED BY:					- P.	$\langle \gamma \rangle$	
Street Street	CARTER ENGINEERING CONSULTANTS, INC.	HEARD COUNTY BOARD OF COMMISSIONERS		★		26703 ESSIONAL		
Sup.	1010 COMMERCE DRIVE	201 PARK AVENUE		$\langle \rangle$	L DI	KOU X	-1/10	
Street I I I I I I I I I I I I I I I I I I	BOGART, GA 30622 CONTACT: BRIAN KIMSEY, P.E.	FRANKLIN, GA 30217 CONTACT: FELICIA ADAMS		Ň	, NG	INEED	ş±]]	
	PHONE: 770.725.1200	706-675-3821		<u> </u>	WCC Lev			
A CONTRACT OF	BRIAN@CARTERENGINEERING.COM	FELICIAADAMS@HEARDCOUNTYGA.COM		GS		el II Cert 0000003		
Bang c 3 1	SITE INFORMATION							
SNB 7	JURISDICTION	HEARD COUNTY						
	PROPERTY LOCATION	HIGHWAY 100						
	PARCEL NUMBER	FRANKLIN, GA 30217 0030 0073						
	CURRENT ZONING	I (INDUSTRIAL DISTRICT)						
Sweet States	PROPOSED ZONING	I (INDUSTRIAL DISTRICT)						
	EXISTING USE PROPOSED USE	GOVERNMENT USE GOVERNMENT USE						
	BUFFERS REQUIRED	N/A						
Surg		FRONT: 60-FEET				$\mathbf{T}$	E	R
	REQUIRED BUILDING SETBACKS	SIDE: 15-FEET						
Bus I I I I I I I I I I I I I I I I I I I	MAXIMUM LOT COVERAGE	REAR: 15-FEET		EN	GIN	EER	ING	'
	MINIMUM LANDSCAPE	%			ENGIN	EEDING		
	MAXIMUM BUILDING HEIGHT	75-FEET	30	651 MA	ARS HILL			
	SANITARY SEWER SERVICE	*SANITARY PROVIDER		UITE 20 /ATKIN	000 ISVILLE,	GA 306	77	
s~~~~~~~~~~~~~~~~~~~~~~~~~~~~~~~~~~~~~	WATER SERVICE	*WATER PROVIDER			25.1200			
			F:	770.7	25.1204			
	FEMA FLOOD INSURANCE RATE MAP NO.	13149C0161D	w	ww.ca	rterengir	neering.o	:om	
	FEMA FIRM DATE FEMA SFHA ZONE	04/19/2017 ZONE X						
						ш		
	UNDERGROUND UTILITY DISCLAIMER: THE UNDERGROUND UTILITIES SHOWN HERE			ANS	)			
	INFORMATION AND/OR EXISTING DRAWINGS	. CARTER ENGINEERING DOES NOT		Ζ		S		
	WARRANT THAT THE UNDERGROUND UTILITII THE AREA, EITHER IN SERVICE OR ABANDONE							
	WARRANT THAT THE UNDERGROUND UTILITII INDICATED. THE OWNER, HIS/HER EMPLOYEE				ì			
	SHALL HEREBY DISTINCTLY UNDERSTAND THA RESPONSIBLE FOR THE CORRECTNESS OR SUI	AT THE CARTER ENGINEERING IS NOT			•			17
	REGARDING THE UNDERGROUND UTILITIES A	ND STRUCTURES RELATED TO						302
	UNDERGROUND UTILITIES SHOWN HEREON. I CONTRACTOR TO FIELD LOCATE <u>ALL</u> UTILITIE	S PRIOR TO COMMENCING WORK AND				Ū	S	A 3
	NOTIFY ENGINEER IF A DISCREPANCY IS FOUR VERIFY THE INVERT ELEVATIONS OF ALL EXIST			<b>_</b>	,	4	$\vdash$	G
	STRUCTURES PRIOR TO COMMENCEMENT OF			Z L		ц	7	zÌ
	CONSTRUCTION.			Ц	l	∢	Щ	ANKLIN
				PMI	- ~		Σ	ž
					FOR	Ы Ш	Ш >	RA
					сĭ	<u> </u>	>	- FR
							O	0
								10
				ĻL	I	Z	Σ	≻
				>		$\cap$	2	$\hat{\mathbf{x}}$
				Ĺ		Ö		Ξ
			1	$\bigcap$		$\mathcal{O}$		HIGHWAY
					•	$\cap$		
				ĻL	I	R		
				⊢	•	Ā		
					-	Ш		
					,	Ī		
			сı	┥╒╒┯╶	TITLE:			
/				ICC I	E:			
			E	XIS	ΓING	SITE	E PLA	١N
				-				

CIVIL ENGINEERING | LANDSCAPE ARCHITECTURE | LAND PLANNING | LAND SURVEYING | MUNICIPAL SERVICES



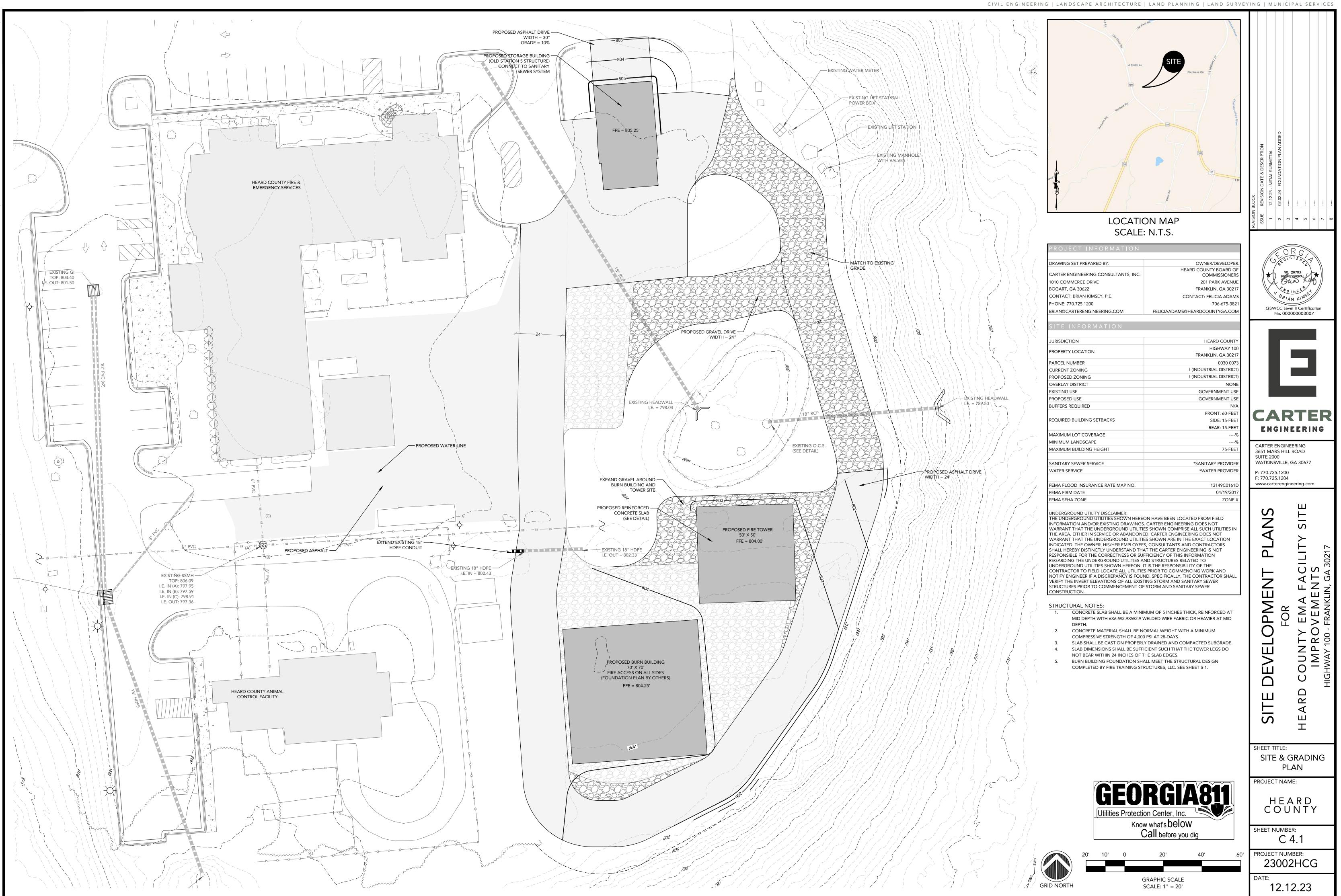


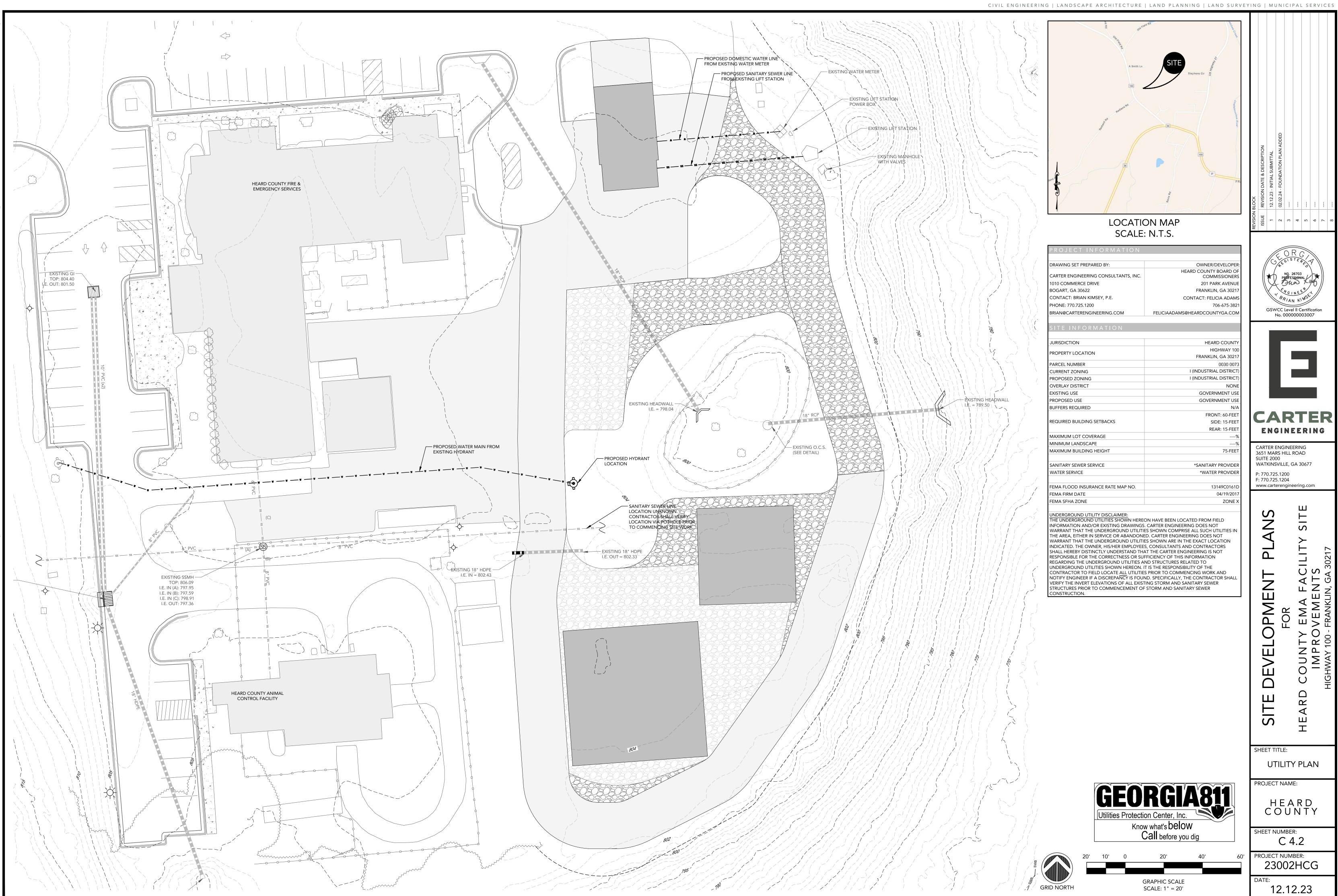
BMS BMS BMS BMS BMS BMS BMS BMS BMS BMS	Grand Britts Lar	SITE Stephens Cir 10 10 10 10 10 10 FR	REVISION BLOCKISSUEREVISION DATE & DESCRIPTION112.12.23 - INITIAL SUBMITTAL202.02.24 - FOUNDATION PLAN ADDED345678
	SCALE:		REV ISS
BUR STATE	PROJECT INFORMATION DRAWING SET PREPARED BY: CARTER ENGINEERING CONSULTANTS, INC. 1010 COMMERCE DRIVE BOGART, GA 30622 CONTACT: BRIAN KIMSEY, P.E. PHONE: 770.725.1200 BRIAN@CARTERENGINEERING.COM	OWNER/DEVELOPER: HEARD COUNTY BOARD OF COMMISSIONERS 201 PARK AVENUE FRANKLIN, GA 30217 CONTACT: FELICIA ADAMS 706-675-3821 FELICIAADAMS@HEARDCOUNTYGA.COM	NO. 26703 PEOFESSIONAL PEOFESSI
BURS BURS BURS BURS BURS BURS BURS BURS	SITE INFORMATION         JURISDICTION         PROPERTY LOCATION         PARCEL NUMBER         CURRENT ZONING         PROPOSED ZONING         OVERLAY DISTRICT         EXISTING USE         PROPOSED USE         BUFFERS REQUIRED         REQUIRED BUILDING SETBACKS         MAXIMUM LOT COVERAGE         MINIMUM LANDSCAPE         MAXIMUM BUILDING HEIGHT         SANITARY SEWER SERVICE         WATER SERVICE	HEARD COUNTY HIGHWAY 100 FRANKLIN, GA 30217 0030 0073 I (INDUSTRIAL DISTRICT) I (INDUSTRIAL DISTRICT) I (INDUSTRIAL DISTRICT) NONE GOVERNMENT USE GOVERNMENT USE GOVERNMENT USE N/A FRONT: 60-FEET SIDE: 15-FEET REAR: 15-FEET % % 75-FEET *SANITARY PROVIDER *WATER PROVIDER	CARTER ENGINEERING 3651 MARS HILL ROAD SUITE 2000 WATKINSVILLE, GA 30677 P: 770.725.1200 F: 770.725.1204 www.carterengineering.com
	FEMA FLOOD INSURANCE RATE MAP NO. FEMA FIRM DATE FEMA SFHA ZONE UNDERGROUND UTILITY DISCLAIMER: THE UNDERGROUND UTILITIES SHOWN HEREC INFORMATION AND/OR EXISTING DRAWINGS. WARRANT THAT THE UNDERGROUND UTILITIE THE AREA, EITHER IN SERVICE OR ABANDONE WARRANT THAT THE UNDERGROUND UTILITIES INDICATED. THE OWNER, HIS/HER EMPLOYEES SHALL HEREBY DISTINCTLY UNDERSTAND THA RESPONSIBLE FOR THE CORRECTNESS OR SUF REGARDING THE UNDERGROUND UTILITIES AN UNDERGROUND UTILITIES SHOWN HEREON. IT CONTRACTOR TO FIELD LOCATE ALL UNDERGROUND UTILITIES NOTIFY ENGINEER IF A DISCREPANCY IS FOUN VERIFY THE INVERT ELEVATIONS OF ALL EXIST STRUCTURES PRIOR TO COMMENCEMENT OF CONSTRUCTION.	CARTER ENGINEERING DOES NOT S SHOWN COMPRISE ALL SUCH UTILITIES IN D. CARTER ENGINEERING DOES NOT S SHOWN ARE IN THE EXACT LOCATION G, CONSULTANTS AND CONTRACTORS IT THE CARTER ENGINEERING IS NOT FICIENCY OF THIS INFORMATION ND STRUCTURES RELATED TO T IS THE RESPONSIBILITY OF THE S PRIOR TO COMMENCING WORK AND ID. SPECIFICALLY, THE CONTRACTOR SHALL ING STORM AND SANITARY SEWER	SITE DEVELOPMENT PLANS FOR HEARD COUNTY EMA FACILITY SITE IMPROVEMENTS HIGHWAY 100 - FRANKLIN, GA 30217
			SHEET TITLE: OVERALL SITE PLAN
			PROJECT NAME:

11

CIVIL ENGINEERING | LANDSCAPE ARCHITECTURE | LAND PLANNING | LAND SURVEYING | MUNICIPAL SERVICES

GRID NORTH





ENGINIEED/DECIGNIED NOT DECEDONICIDI E EOD COC

#4 24 HOUR CONTACT	RECOMMENDATIONS. CONCRETE TRUCK WASHING - CONCRETE TRUCKS WILL BE ALLOWED TO WASH OUT OR DISCHARGE SURPLUS CONCRETE OR D
FELICIA ADAMS: 706-675-3821 #5 PRIMARY PERMITTEE	WASH WATER ONSITE AT THE SPECIFIED LOCATION. FERTILIZER/HERBICIDES - THESE PRODUCTS WILL BE APPLIED AT RATES THAT DO NOT EXCEED THE MANUFACTURER'S SPECIFIC/
HEARD COUNTY BOARD OF COMMISSIONERS 201 PARK AVENUE	OR ABOVE THE GUIDELINES SET FORTH IN THE CROP ESTABLISHMENT OR IN THE GSWCG MANUAL FOR EROSION AND SEDIMEN CONTROL IN GEORGIA. ANY STORAGE OF THESE MATERIALS WILL BE UNDER ROOF IN SEALED CONTAINERS.
FRANKLIN, GA 30217 PHONE: 706-675-3821	BUILDING MATERIALS - NO BUILDING OR CONSTRUCTION MATERIALS WILL BE BURIED OR DISPOSED OF ONSITE. ALL SUCH MAT WILL BE DISPOSED OF IN PROPER WASTE DISPOSAL PROCEDURES.
EMAIL: FELICIAADAMS@HEARDCOUNTYGA.COM #6 PROJECT AREA	SPILL CLEANUP AND CONTROL PRACTICES
TOTAL SITE AREA: 25.33 ACRES	LOCAL, STATE, AND MANUFACTURER'S RECOMMENDED METHODS FOR SPILL CLEANUP WILL BE CLEARLY POSTED AND     DROCEDURES WILL BE MADE AVAILABLE TO SITE PERSONNEL
TOTAL DISTURBED AREA 1.8 ACRES #7 CONSTRUCTION EXIST LOCATION	<ul> <li>PROCEDURES WILL BE MADE AVAILABLE TO SITE PERSONNEL.</li> <li>MATERIAL AND EQUIPMENT, NECESSARY OF SPILL CLEANUP WILL BE KEPT IN THE MATERIAL STORAGE AREAS. TYPICAL MAND EQUIPMENT INCLUDES, BUT IS NOT LIMITED TO, BROOMS, DUSTPANS, MAPS, RAGS, GLOVES, GOGGLES, CAT LITTE</li> </ul>
LONGITUDE: -85.118333 WEST LATITUDE: 33.291182 NORTH	SAWDUST AND PROPERLY LABELED PLASTIC AND METAL WASTE CONTAINERS. <li>SPLIT PREVENTION PRACTICES AND PROCEDURES WILL BE REVIEWED AFTER A SPILL AND ADJUSTED AS NECESSARY TO FUTURE SPILLS.</li>
#9 DESCRIPTION OF THE CONSTRUCTION ACTIVITY	<ul> <li>ALL SPILLS WILL BE CLEANED UP IMMEDIATELY UPON DISCOVERY. ALL SPILLS WILL BE REPORTED AS REQUIRED BY LOCAL AND FEDERAL REGULATIONS.</li> </ul>
THE EXISTING SITE CONSISTS OF AN ABANDONED GAS STATION FACILITY. THE PROJECT INCLUDES THE CONSTRUCTION AND INSTALLATION OF ADDITIONAL GOVERNMENT FACILITIES.	<ul> <li>FOR SPILLS THAT IMPACT SURFACE WATER (LEAVE A SHEEN ON SURFACE WATER). THE NATIONAL RESPONSE CENTER (N BE CONTACTED WITHIN 24 HOURS AT 1 - 800 - 424 - 8802.</li> <li>FOR SPILLS OF AN UNKNOWN AMOUNT, THE NATIONAL CENTER (NRC) WILL BE CONTACTED WITH 24 HOURS AT 1 - 800 - 424 - 8802.</li> </ul>
#11 PROJECT RECEIVING WATERS	<ul> <li>8802.</li> <li>FOR SPILLS GREATER THAN 25 GALLONS AND NO SURFACE WATER IMPACTS. THE GEORGIA EPD WILL BE CONTACTED W</li> </ul>
THE RECEIVING WATERS OF THIS PROJECT ARE AN UNNAMED TRIBUTARY TO CENTRALHATCHEE CREEK	HOURS. -FOR SPILLS LESS THAT 25 GALLONS AND NO SURFACE WATER IMPACTS. THE SPILL WILL BE CLEANED UP AND LOCAL AGENCIES
#12 SITE VISIT CERTIFICATION	CONTACTED AS REQUIRED.
MYSELF OR MY AUTHORIZED AGENT, UNDER MY DIRECT SUPERVISION.	THE CONTRACTOR SHALL NOTIFY THE LICENSED PROFESSIONAL WHO PREPARED THIS PLAN IF MORE THAN 1320 GALLONS OF STORED ONSITE (THIS INCLUDES CAPACITIES OF EQUIPMENT).THE CONTRACTOR WILL NEED A SPILL PREVENTION CONTAINMEN COUNTERMEASURES PLAN PREPARED BY THAT LICENSED PROFESSIONAL.
DELAN KIMSEY, P.E. DATE	#26 POLLUTANT CONTROL AFTER CONSTRUCTION IS COMPLETED
P.E. #26703	ALL DISTURBED AREAS WILL BE PERMANENTLY STABILIZED ONCE CONSTRUCTION ACTIVITY IS COMPLETED. ALL RUNOFF FROM IMPERVIOUS AREAS ON SITE WILL FLOW TO THE PROPOSED INLETS AND BE CAPTURED WITHIN THE UNDERGROUND DETENTION IN THE PROPOSED INLETS AND BE CAPTURED WITHIN THE UNDERGROUND DETENTION.
E&SC CERTIFICATION NUMBER 00000003007 #13 SOIL & EROSION CONTROL BMP CERTIFICATION	A HYDRODYNAMIC SEPARATOR HAS BEEN PROPOSED FOR THE SITE FOR POLLUTANT CONTROL. #27 COVER FOR BUILDING MATERIALS
I CERTIFY UNDER PENALTY OF LAW THAT THIS PLAN WAS PREPARED AFTER A SITE VISIT TO THE LOCATIONS DESCRIBED HEREIN BY MYSELF OR MY AUTHORIZED AGENT, UNDER MY DIRECT SUPERVISION.I CERTIFY THAT THE PERMITTEE'S EROSION, SEDIMENTATION	THE CONTRACTOR SHALL LOCATE ALL BUILDING MATERIALS, BUILDING PRODUCTS, CONSTRUCTION WASTES, TRASH, LANDSCA
AND POLLUTION CONTROL PLAN PROVIDES FOR AN APPROPRIATE AND COMPREHENSIVE SYSTEM OF BEST MANAGEMENT PRACTICES REQUIRED BY THE GEORGIA WATER QUALITY CONTROL ACT AND THE DOCUMENT "MANUAL FOR EROSION AND	MATERIALS, FERTILIZERS, PESTICIDES, HERBICIDES, DETERGENTS, SANITARY WASTES, AND OTHER MATERIALS IN A LOCATION FF STORMWATER RUNOFF. IN ADDITION, THE CONTRACTOR SHALL PROTECT THESE MATERIALS FROM PRECIPITATION BY COVERIN PLASTIC SHEETING OR A TEMPORARY ROOF THROUGHOUT THE DURATION OF THE CONSTRUCTION PERIOD.
SEDIMENT CONTROL IN GEORGIA" (MANUAL) PUBLISHED BY THE GEORGIA SOIL AND WATER CONSERVATION COMMISSION AS OF JANUARY 1 OF THE YEAR IN WHICH THE LAND-DISTURBING ACTIVITY WAS PERMITTED, PROVIDES FOR THE SAMPLING OF THE RECEIVING WATER(S) OR THE SAMPLING OF THE STORM WATER OUTFALLS AND THAT THE DESIGNED SYSTEM OF BEST	#28 STORM WATER POLLUTION BMPS
MANAGEMENT PRACTICES AND SAMPLING METHODS IS EXPECTED TO MEET THE REQUIREMENTS CONTAINED IN THE GENERAL NPDES PERMIT NO GAR 100001."	POTENTIAL SOURCES OF STORM WATER POLLUTION INCLUDE: SEDIMENT DISPLACEMENT FROM EARTHWORK AND EROSION, CONSTRUCTION TRASH FROM CONSTRUCTION WORKERS AND EQUIPMENT LEAKAGE / SPILLAGE OF FUEL, OIL, AND FLUIDS FRO
Q. Bus King 12.12.23	CONSTRUCTION EQUIPMENT. THE PROPOSED TEMPORARY SEDIMENT TRAPS AND SILT FENCE WILL REDUCE POLLUTANTS IN STORMWATER DISCHARGES DURING CONSTRUCTION. NO ADVERSE IMPACTS ARE EXPECTED DUE TO THE NATURE OF THIS CONSTRUCTION ACTIVITY.
BRIAN KIMSEY, P.E. DATE P.E. #26703	#29 ACTIVITY SCHEDULE
E&SC CERTIFICATION NUMBER 00000003007	MONTHS (2024)
#14 CERTIFY INSPECTION THE DESIGN PROFESSIONAL WHO PREPARED THE ES&PC PLAN IS TO INSPECT THE INSTALLATION OF THE INITIAL SEDIMENT STORAGE	
REQUIREMENTS AND PERIMETER CONTROL BMP'S WITHIN 7 DAYS AFTER INSTALLATION. #15 NON-EXEMPT ACTIVITIES	
NON-EXEMPT ACTIVITIES SHALL NOT BE CONDUCTED WITHIN THE 25 OR 50-FOOT UNDISTURBED STREAM BUFFERS AS MEASURED FROM	INSPECT AND MAINTAIN ALL EROSION COMTROL BMP CONSTRUCTION EXIT AND PERIMETER SILT FENCE
THE POINT OF WRESTED VEGETATION OR WITHIN 25-FEET OF THE COASTAL MARSHLAND BUFFERS AS MEASURED FORM THE JURISDICTIONAL DETERMINATION LINE WITHOUT FIRST ACQUIRING THE NECESSARY VARIANCES AND PERMITS	CLEARING & GRUBBING       DEMO       ROUGH GRADING
#16 BUFFER ENCROACHMENT THERE ARE NO WARRANTED OR NECESSARY ENCROACHMENTS TO ANY BUFFERS. VARIANCE IS NOT REQUIRED.	TEMPORARY STABILIZATION (GRASSING)
#17 AMENDMENT/REVISION STATEMENT	FINAL STABILIZATION PAVING
AMENDMENTS/ REVISIONS TO THE ES&PC PLAN WHICH HAVE A SIGNIFICANT EFFECT ON BMP'S WITH A HYDRAULIC COMPONENT MUST BE CERTIFIED BY THE DESIGN PROFESSIONAL.	FINAL LANDSCAPING, GRASSING, CLEANING OF STORM DRAINS         DISPOSITION OF TEMPORARY SEDIMENT CONTROL MEASURES
#18 WASTE MATERIAL STATEMENT	#30 INSPECTIONS
WASTE MATERIAL SHALL NOT BE DISCHARGED TO WATERS OF THE STATE, EXCEPT AS AUTHORIZED BY A SECTION 404 PERMIT.	A. PERMITTEE REQUIREMENTS
WASTE MATERIALS	1. EACH DAY WHEN ANY TYPE OF CONSTRUCTION ACTIVITY HAS TAKEN PLACE AT A PRIMARY PERMITTEE'S SITE, CERTIF PERSONNEL PROVIDED BY THE PRIMARY PERMITTEE SHALL INSPECT: (A) ALL AREAS AT THE PRIMARY PERMITTEE'S SITE
SOLID WASTE MANAGEMENT REGULATIONS. ALL TRASH AND CONSTRUCTION DEBRIS FROM THE SITE WILL BE DEPOSITED IN THE DUMPSTER. THE DUMPSTER WILL BE EMPTIED A MINIMUM OF ONCE PER WEEK OR MORE OFTEN IF NECESSARY AND TRASH WILL BE HAULED AS REQUIRED BY LOCAL REGULATIONS. NO CONSTRUCTION WASTE WILL BE BURIED ONSITE.	WHERE PETROLEUM PRODUCTS ARE STORED, USED, OR HANDLED FOR SPILLS AND LEAKS FROM VEHICLES AND EQUIPMENT; (B) ALL LOCATIONS AT THE PRIMARY PERMITTEE'S SITE WHERE VEHICLES ENTER OR EXIT THE SITE FOR
	EVIDENCE OF OFF-SITE SEDIMENT TRACKING THESE INSPECTIONS MUST BE CONDUCTED UNTIL A NOTICE OF
ALL PERSONNEL WILL BE INSTRUCTED ON PROPER PROCEDURES FOR WASTE DISPOSAL. A NOTICE STATING THESE PRACTICES WILL BE	EVIDENCE OF OFF-SITE SEDIMENT TRACKING. THESE INSPECTIONS MUST BE CONDUCTED UNTIL A NOTICE OF TERMINATION IS SUBMITTED.
ALL PERSONNEL WILL BE INSTRUCTED ON PROPER PROCEDURES FOR WASTE DISPOSAL. A NOTICE STATING THESE PRACTICES WILL BE POSTED AT THE JOBSITE AND THE CONTRACTOR WILL BE RESPONSIBLE FOR SEEING THAT THESE PROCEDURES ARE FOLLOWED. ALL HAZARDOUS WASTE MATERIALS WILL BE DISPOSED OF IN THE MANNER SPECIFIED BY LOCAL, STATE, AND/OR FEDERAL REGULATIONS	
POSTED AT THE JOBSITE AND THE CONTRACTOR WILL BE RESPONSIBLE FOR SEEING THAT THESE PROCEDURES ARE FOLLOWED. ALL HAZARDOUS WASTE MATERIALS WILL BE DISPOSED OF IN THE MANNER SPECIFIED BY LOCAL, STATE, AND/OR FEDERAL REGULATIONS AND BY THE MANUFACTURER OF SUCH PRODUCTS. THE JOB SITE SUPERINTENDENT, WHO WILL ALSO BE RESPONSIBLE FOR SEEING THAT THESE PRACTICES ARE FOLLOWED, WILL INSTRUCT SITE PERSONNEL IN THESE PRACTICES.	<ul> <li>TERMINATION IS SUBMITTED.</li> <li>2. MEASURE AND RECORD RAINFALL WITHIN DISTURBED AREAS OF THE SITE THAT HAVE NOT MET FINAL STABILIZATION EVERY 24 HOURS EXCEPT ANY NON-WORKING SATURDAY, NON-WORKING SUNDAY AND NON-WORKING FEDERAL HOLIDAY. THE DATA COLLECTED FOR THE PURPOSE OF COMPLIANCE WITH THIS PERMIT SHALL BE REPRESENTATIVE OF THE MONITORED ACTIVITY. MEASUREMENT OF RAINFALL MAY BE SUSPENDED IF ALL AREAS OF THE SITE HAVE UNDEFINAL STABILIZATION OR ESTABLISHED A CROP OF ANNUAL VEGETATION AND A SEEDING OF TARGET PERENNIALS</li> </ul>
POSTED AT THE JOBSITE AND THE CONTRACTOR WILL BE RESPONSIBLE FOR SEEING THAT THESE PROCEDURES ARE FOLLOWED. ALL HAZARDOUS WASTE MATERIALS WILL BE DISPOSED OF IN THE MANNER SPECIFIED BY LOCAL, STATE, AND/OR FEDERAL REGULATIONS AND BY THE MANUFACTURER OF SUCH PRODUCTS. THE JOB SITE SUPERINTENDENT, WHO WILL ALSO BE RESPONSIBLE FOR SEEING THAT THESE PRACTICES ARE FOLLOWED, WILL INSTRUCT SITE PERSONNEL IN THESE PRACTICES. MATERIAL SAFETY DATA SHEETS (MSDS'S) FOR EACH SUBSTANCE WITH HAZARDOUS PROPERTIES THAT IS USED ON THE JOBSITE WILL BE OBTAINED AND USED FOR THE PROPER MANAGEMENT OF POTENTIAL WASTES THAT MAY RESULT FROM THESE PRODUCTS. AN MSDS WILL BE POSTED IN THE IMMEDIATE AREA WHERE SUCH PRODUCT IS STORED AND/OR USED AND ANOTHER COPY OF EACH MSDS WILL	<ul> <li>TERMINATION IS SUBMITTED.</li> <li>2. MEASURE AND RECORD RAINFALL WITHIN DISTURBED AREAS OF THE SITE THAT HAVE NOT MET FINAL STABILIZATION EVERY 24 HOURS EXCEPT ANY NON-WORKING SATURDAY, NON-WORKING SUNDAY AND NON-WORKING FEDERAL HOLIDAY. THE DATA COLLECTED FOR THE PURPOSE OF COMPLIANCE WITH THIS PERMIT SHALL BE REPRESENTATIVE OF THE MONITORED ACTIVITY. MEASUREMENT OF RAINFALL MAY BE SUSPENDED IF ALL AREAS OF THE SITE HAVE UNDER FINAL STABILIZATION OR ESTABLISHED A CROP OF ANNUAL VEGETATION AND A SEEDING OF TARGET PERENNIALS APPROPRIATE FOR THE REGION.</li> <li>3. CERTIFIED PERSONNEL (PROVIDED BY THE PRIMARY PERMITTEE) SHALL INSPECT THE FOLLOWING AT LEAST ONCE EVEN</li> </ul>
POSTED AT THE JOBSITE AND THE CONTRACTOR WILL BE RESPONSIBLE FOR SEEING THAT THESE PROCEDURES ARE FOLLOWED. ALL HAZARDOUS WASTE MATERIALS WILL BE DISPOSED OF IN THE MANNER SPECIFIED BY LOCAL, STATE, AND/OR FEDERAL REGULATIONS AND BY THE MANUFACTURER OF SUCH PRODUCTS. THE JOB SITE SUPERINTENDENT, WHO WILL ALSO BE RESPONSIBLE FOR SEEING THAT THESE PRACTICES ARE FOLLOWED, WILL INSTRUCT SITE PERSONNEL IN THESE PRACTICES. MATERIAL SAFETY DATA SHEETS (MSDS'S) FOR EACH SUBSTANCE WITH HAZARDOUS PROPERTIES THAT IS USED ON THE JOBSITE WILL BE OBTAINED AND USED FOR THE PROPER MANAGEMENT OF POTENTIAL WASTES THAT MAY RESULT FROM THESE PRODUCTS. AN MSDS WILL BE POSTED IN THE IMMEDIATE AREA WHERE SUCH PRODUCT IS STORED AND/OR USED AND ANOTHER COPY OF EACH MSDS WILL BE MAINTAINED IN THE ESPCP FILE AT THE JOB SITE CONSTRUCTION TRAILER OFFICE. EACH EMPLOYEE WHO MUST HANDLE A SUBSTANCE WITH HAZARDOUS PROPERTIES WILL BE INSTRUCTED ON THE USE OF MSDS SHEETS AND THE SPECIFIC INFORMATION IN THE	<ul> <li>TERMINATION IS SUBMITTED.</li> <li>2. MEASURE AND RECORD RAINFALL WITHIN DISTURBED AREAS OF THE SITE THAT HAVE NOT MET FINAL STABILIZATION EVERY 24 HOURS EXCEPT ANY NON-WORKING SATURDAY, NON-WORKING SUNDAY AND NON-WORKING FEDERAL HOLIDAY. THE DATA COLLECTED FOR THE PURPOSE OF COMPLIANCE WITH THIS PERMIT SHALL BE REPRESENTATIVE OF THE MONITORED ACTIVITY. MEASUREMENT OF RAINFALL MAY BE SUSPENDED IF ALL AREAS OF THE SITE HAVE UNDER FINAL STABILIZATION OR ESTABLISHED A CROP OF ANNUAL VEGETATION AND A SEEDING OF TARGET PERENNIALS APPROPRIATE FOR THE REGION.</li> </ul>
POSTED AT THE JOBSITE AND THE CONTRACTOR WILL BE RESPONSIBLE FOR SEEING THAT THESE PROCEDURES ARE FOLLOWED. ALL HAZARDOUS WASTE MATERIALS WILL BE DISPOSED OF IN THE MANNER SPECIFIED BY LOCAL, STATE, AND/OR FEDERAL REGULATIONS AND BY THE MANUFACTURER OF SUCH PRODUCTS. THE JOB SITE SUPERINTENDENT, WHO WILL ALSO BE RESPONSIBLE FOR SEEING THAT THESE PRACTICES ARE FOLLOWED, WILL INSTRUCT SITE PERSONNEL IN THESE PRACTICES. MATERIAL SAFETY DATA SHEETS (MSDS'S) FOR EACH SUBSTANCE WITH HAZARDOUS PROPERTIES THAT IS USED ON THE JOBSITE WILL BE OBTAINED AND USED FOR THE PROPER MANAGEMENT OF POTENTIAL WASTES THAT MAY RESULT FROM THESE PRODUCTS. AN MSDS WILL BE POSTED IN THE IMMEDIATE AREA WHERE SUCH PRODUCT IS STORED AND/OR USED AND ANOTHER COPY OF EACH MSDS WILL BE MAINTAINED IN THE ESPCP FILE AT THE JOB SITE CONSTRUCTION TRAILER OFFICE. EACH EMPLOYEE WHO MUST HANDLE A SUBSTANCE WITH HAZARDOUS PROPERTIES WILL BE INSTRUCTED ON THE USE OF MSDS SHEETS AND THE SPECIFIC INFORMATION IN THE APPLICABLE MSDS FOR THE PRODUCT HE/SHE IS USING. PARTICULARLY REGARDING SPILL CONTROL TECHNIQUES. THE CONTACTOR WILL IMPLEMENT THE SPILL PREVENTION CONTROL AND COUNTERMEASURES (SPCC) PLAN FOUND WITHIN THIS ESPCP	<ul> <li>TERMINATION IS SUBMITTED.</li> <li>MEASURE AND RECORD RAINFALL WITHIN DISTURBED AREAS OF THE SITE THAT HAVE NOT MET FINAL STABILIZATION EVERY 24 HOURS EXCEPT ANY NON-WORKING SATURDAY, NON-WORKING SUNDAY AND NON-WORKING FEDERAL HOLIDAY. THE DATA COLLECTED FOR THE PURPOSE OF COMPLIANCE WITH THIS PERMIT SHALL BE REPRESENTATIVE OF THE MONITORED ACTIVITY. MEASUREMENT OF RAINFALL MAY BE SUSPENDED IF ALL AREAS OF THE SITE HAVE UNDER FINAL STABILIZATION OR ESTABLISHED A CROP OF ANNUAL VEGETATION AND A SEEDING OF TARGET PERENNIALS APPROPRIATE FOR THE REGION.</li> <li>CERTIFIED PERSONNEL (PROVIDED BY THE PRIMARY PERMITTEE) SHALL INSPECT THE FOLLOWING AT LEAST ONCE EVEN SEVEN (7) CALENDAR DAYS AND WITHIN 24 HOURS OF THE END OF A STORM THAT IS 0.5 INCHES RAINFALL OR GREAT (UNLESS SUCH STORM ENDS AFTER 5:00 PM ON ANY FRIDAY OR ON ANY NON-WORKING SATURDAY, NON-WORKING SUNDAY OR ANY NON-WORKING FEDERAL HOLIDAY IN WHICH CASE THE INSPECTION SHALL BE COMPLETED BY THE PRIMARY PERMITTEE'S CONSTRUCTION SITE; (B) AREAS USED BY THE PRIMARY PERMITTEE FOR STORAGE OF MATERIALS THAT A PERMITTEE'S CONSTRUCTION SITE; (B) AREAS USED BY THE PRIMARY PERMITTEE FOR STORAGE OF MATERIALS THAT A PERMITTEE'S CONSTRUCTION SITE; (B) AREAS USED BY THE PRIMARY PERMITTEE FOR STORAGE OF MATERIALS THAT A PERMITTEE'S CONSTRUCTION SITE; (B) AREAS USED BY THE PRIMARY PERMITTEE FOR STORAGE OF MATERIALS THAT A PERMITTEE'S CONSTRUCTION SITE; (B) AREAS USED BY THE PRIMARY PERMITTEE FOR STORAGE OF MATERIALS THAT A PERMITTEE'S CONSTRUCTION SITE; (B) AREAS USED BY THE PRIMARY PERMITTEE FOR STORAGE OF MATERIALS THAT A PERMITTEE'S CONSTRUCTION SITE; (B) AREAS USED BY THE PRIMARY PERMITTEE FOR STORAGE OF MATERIALS THAT A PERMITTEE'S CONSTRUCTION SITE; (B) AREAS USED BY THE PRIMARY PERMITTEE FOR STORAGE OF MATERIALS THAT A PERMITTEE'S CONSTRUCTION SITE; (B) AREAS USED BY THE PRIMARY PERMITTEE FOR STORAGE OF MATERIALS THAT A PERMITTEE'S CONSTRUCTION SITE; (B) AREAS USED BY THE PRIMARY PERMITTEE FOR STORAGE OF MATERIALS THAT A PERMITTEE'S CONSTRUCTION SITE; (B)</li></ul>
POSTED AT THE JOBSITE AND THE CONTRACTOR WILL BE RESPONSIBLE FOR SEEING THAT THESE PROCEDURES ARE FOLLOWED. ALL HAZARDOUS WASTE MATERIALS WILL BE DISPOSED OF IN THE MANNER SPECIFIED BY LOCAL, STATE, AND/OR FEDERAL REGULATIONS AND BY THE MANUFACTURER OF SUCH PRODUCTS. THE JOB SITE SUPERINTENDENT, WHO WILL ALSO BE RESPONSIBLE FOR SEEING THAT THESE PRACTICES ARE FOLLOWED, WILL INSTRUCT SITE PERSONNEL IN THESE PRACTICES. MATERIAL SAFETY DATA SHEETS (MSDS'S) FOR EACH SUBSTANCE WITH HAZARDOUS PROPERTIES THAT IS USED ON THE JOBSITE WILL BE OBTAINED AND USED FOR THE PROPER MANAGEMENT OF POTENTIAL WASTES THAT MAY RESULT FROM THESE PRODUCTS. AN MSDS WILL BE POSTED IN THE IMMEDIATE AREA WHERE SUCH PRODUCT IS STORED AND/OR USED AND ANOTHER COPY OF EACH MSDS WILL BE MAINTAINED IN THE ESPCP FILE AT THE JOB SITE CONSTRUCTION TRAILER OFFICE. EACH EMPLOYEE WHO MUST HANDLE A SUBSTANCE WITH HAZARDOUS PROPERTIES WILL BE INSTRUCTED ON THE USE OF MSDS SHEETS AND THE SPECIFIC INFORMATION IN THE APPLICABLE MSDS FOR THE PRODUCT HE/SHE IS USING. PARTICULARLY REGARDING SPILL CONTROL TECHNIQUES. THE CONTACTOR WILL IMPLEMENT THE SPILL PREVENTION CONTROL AND COUNTERMEASURES (SPCC) PLAN FOUND WITHIN THIS ESPCP AND WILL TRAIN ALL PERSONNEL IN THE PROPER CLEANUP AND HANDLING OF SPILLED MATERIALS. NO SPILLED HAZARDOUS MATERIALS OR HAZARDOUS WASTES WILL BE ALLOWED TO COME IN CONTACT WITH STORMWATER DISCHARGES. IF SUCH CONTACT OCCURS, THE STORMWATER DISCHARGE WILL BE CONTAINED ON SITE UNTIL APPROPRIATE MEASURE IN COMPLIANCE WITH STATE AND FEDERAL	<ul> <li>TERMINATION IS SUBMITTED.</li> <li>MEASURE AND RECORD RAINFALL WITHIN DISTURBED AREAS OF THE SITE THAT HAVE NOT MET FINAL STABILIZATION EVERY 24 HOURS EXCEPT ANY NON-WORKING SATURDAY, NON-WORKING SUNDAY AND NON-WORKING FEDERAL HOLIDAY. THE DATA COLLECTED FOR THE PURPOSE OF COMPLIANCE WITH THIS PERMIT SHALL BE REPRESENTATIVE OF THE MONITORED ACTIVITY. MEASUREMENT OF RAINFALL MAY BE SUSPENDED IF ALL AREAS OF THE SITE HAVE UNDEFFINAL STABILIZATION OR ESTABLISHED A CROP OF ANNUAL VEGETATION AND A SEEDING OF TARGET PERENNIALS APPROPRIATE FOR THE REGION.</li> <li>CERTIFIED PERSONNEL (PROVIDED BY THE PRIMARY PERMITTEE) SHALL INSPECT THE FOLLOWING AT LEAST ONCE EVE SEVEN (7) CALENDAR DAYS AND WITHIN 24 HOURS OF THE END OF A STORM THAT IS 0.5 INCHES RAINFALL OR GREAT (UNLESS SUCH STORM ENDS AFTER 5:00 PM ON ANY FRIDAY OR ON ANY NON-WORKING SATURDAY, NON-WORKING SUNDAY OR ANY NON-WORKING FEDERAL HOLIDAY IN WHICH CASE THE INSPECTION SHALL BE COMPLETED BY THE OF THE NEXT BUSINESS DAY AND/OR WORKING DAY, WHICHEVER OCCURS FIRST): (A) DISTURBED AREAS OF THE PRIM PERMITTEE'S CONSTRUCTION SITE; (B) AREAS USED BY THE PRIMARY PERMITTEE FOR STORAGE OF MATERIALS THAT A EXPOSED TO PRECIPITATION; AND (C) STRUCTURAL CONTROL MEASURES. EROSION AND SEDIMENT CONTROL MEAS IDENTIFIED IN THE PLAN APPLICABLE TO THE PRIMARY PERMITTEE'S SITE SHALL BE OBSERVED TO ENSURE THAT THEY OPERATING CORRECTLY. WHERE DISCHARGE LOCATIONS OR POINTS ARE ACCESSIBLE, THEY SHALL BE INSPECTED TO</li> </ul>
POSTED AT THE JOBSITE AND THE CONTRACTOR WILL BE RESPONSIBLE FOR SEEING THAT THESE PROCEDURES ARE FOLLOWED. ALL HAZARDOUS WASTE MATERIALS WILL BE DISPOSED OF IN THE MANNER SPECIFIED BY LOCAL, STATE, AND/OR FEDERAL REGULATIONS AND BY THE MANUFACTURER OF SUCH PRODUCTS. THE JOB SITE SUPERINTENDENT, WHO WILL ALSO BE RESPONSIBLE FOR SEEING THAT THESE PRACTICES ARE FOLLOWED, WILL INSTRUCT SITE PERSONNEL IN THESE PRACTICES. MATERIAL SAFETY DATA SHEETS (MSDS'S) FOR EACH SUBSTANCE WITH HAZARDOUS PROPERTIES THAT IS USED ON THE JOBSITE WILL BE OBTAINED AND USED FOR THE PROPER MANAGEMENT OF POTENTIAL WASTES THAT MAY RESULT FROM THESE PRODUCTS. AN MSDS WILL BE POSTED IN THE IMMEDIATE AREA WHERE SUCH PRODUCT IS STORED AND/OR USED AND ANOTHER COPY OF EACH MSDS WILL BE MAINTAINED IN THE ESPCP FILE AT THE JOB SITE CONSTRUCTION TRAILER OFFICE. EACH EMPLOYEE WHO MUST HANDLE A SUBSTANCE WITH HAZARDOUS PROPERTIES WILL BE INSTRUCTED ON THE USE OF MSDS SHEETS AND THE SPECIFIC INFORMATION IN THE APPLICABLE MSDS FOR THE PRODUCT HE/SHE IS USING. PARTICULARLY REGARDING SPILL CONTROL TECHNIQUES. THE CONTACTOR WILL IMPLEMENT THE SPILL PREVENTION CONTROL AND COUNTERMEASURES (SPCC) PLAN FOUND WITHIN THIS ESPCP AND WILL TRAIN ALL PERSONNEL IN THE PROPER CLEANUP AND HANDLING OF SPILLED MATERIALS. NO SPILLED HAZARDOUS MATERIALS OR HAZARDOUS WASTES WILL BE ALLOWED TO COME IN CONTACT WITH STORMWATER DISCHARGES. IF SUCH CONTACT OCCURS, THE	<ul> <li>TERMINATION IS SUBMITTED.</li> <li>2. MEASURE AND RECORD RAINFALL WITHIN DISTURBED AREAS OF THE SITE THAT HAVE NOT MET FINAL STABILIZATION EVERY 24 HOURS EXCEPT ANY NON-WORKING SATURDAY, NON-WORKING SUNDAY AND NON-WORKING FEDERAL HOLIDAY. THE DATA COLLECTED FOR THE PURPOSE OF COMPLIANCE WITH THIS PERMIT SHALL BE REPRESENTATIVE OF THE MONITORED ACTIVITY. MEASUREMENT OF RAINFALL MAY BE SUSPENDED IF ALL AREAS OF THE SITE HAVE UNDEFFINAL STABILIZATION OR ESTABLISHED A CROP OF ANNUAL VEGETATION AND A SEEDING OF TARGET PERENNIALS APPROPRIATE FOR THE REGION.</li> <li>3. CERTIFIED PERSONNEL (PROVIDED BY THE PRIMARY PERMITTEE) SHALL INSPECT THE FOLLOWING AT LEAST ONCE EVEN SEVEN (7) CALENDAR DAYS AND WITHIN 24 HOURS OF THE END OF A STORM THAT IS 0.5 INCHES RAINFALL OR GREAT (UNLESS SUCH STORM ENDS AFTER 5:00 PM ON ANY FRIDAY OR ON ANY NON-WORKING SATURDAY, NON-WORKING SUNDAY OR ANY NON-WORKING FEDERAL HOLIDAY IN WHICH CASE THE INSPECTION SHALL BE COMPLETED BY THE OF THE NEXT BUSINESS DAY AND/OR WORKING DAY, WHICHEVER OCCURS FIRST): (A) DISTURBED AREAS OF THE PRIMARY PERMITTEE'S CONSTRUCTION SITE; (B) AREAS USED BY THE PRIMARY PERMITTEE FOR STORAGE OF MATERIALS THAT A EXPOSED TO PRECIPITATION; AND (C) STRUCTURAL CONTROL MEASURES. EROSION AND SEDIMENT CONTROL MEAS IDENTIFIED IN THE PLAN APPLICABLE TO THE PRIMARY PERMITTEE'S SITE SHALL BE OBSERVED TO ENSURE THAT THEY</li> </ul>
POSTED AT THE JOBSITE AND THE CONTRACTOR WILL BE RESPONSIBLE FOR SEEING THAT THESE PROCEDURES ARE FOLLOWED. ALL HAZARDOUS WASTE MATERIALS WILL BE DISPOSED OF IN THE MANNER SPECIFIED BY LOCAL, STATE, AND/OR FEDERAL REGULATIONS AND BY THE MANUFACTURER OF SUCH PRODUCTS. THE JOB SITE SUPERINTENDENT, WHO WILL ALSO BE RESPONSIBLE FOR SEEING THAT THESE PRACTICES ARE FOLLOWED, WILL INSTRUCT SITE PERSONNEL IN THESE PRACTICES. MATERIAL SAFETY DATA SHEETS (MSDS'S) FOR EACH SUBSTANCE WITH HAZARDOUS PROPERTIES THAT IS USED ON THE JOBSITE WILL BE OBTAINED AND USED FOR THE PROPER MANAGEMENT OF POTENTIAL WASTES THAT MAY RESULT FROM THESE PRODUCTS. AN MSDS WILL BE POSTED IN THE IMMEDIATE AREA WHERE SUCH PRODUCT IS STORED AND/OR USED AND ANOTHER COPY OF EACH MSDS WILL BE MAINTAINED IN THE ESPCP FILE AT THE JOB SITE CONSTRUCTION TRAILER OFFICE. EACH EMPLOYEE WHO MUST HANDLE A SUBSTANCE WITH HAZARDOUS PROPERTIES WILL BE INSTRUCTED ON THE USE OF MSDS SHEETS AND THE SPECIFIC INFORMATION IN THE APPLICABLE MSDS FOR THE PRODUCT HE/SHE IS USING. PARTICULARLY REGARDING SPILL CONTROL TECHNIQUES. THE CONTACTOR WILL IMPLEMENT THE SPILL PREVENTION CONTROL AND COUNTERMEASURES (SPCC) PLAN FOUND WITHIN THIS ESPCP AND WILL TRAIN ALL PERSONNEL IN THE PROPER CLEANUP AND HANDLING OF SPILLED MATERIALS. NO SPILLED HAZARDOUS MATERIALS OR HAZARDOUS WASTES WILL BE CONTAINED ON SITE UNTIL APPROPRIATE MEASURE IN COMPLIANCE WITH STATE AND FEDERAL REGULATIONS ARE TAKEN TO DISPOSE OF SUCH CONTAMINATED STORMWATER DISCHARGES. IF SUCH CONTACT OCCURS, THE STORMWATER DISCHARGE WILL BE CONTAINED ON SITE UNTIL APPROPRIATE MEASURE IN COMPLIANCE WITH STATE AND FEDERAL REGULATIONS ARE TAKEN TO DISPOSE OF SUCH CONTAMINATED STORMWATER. IT SHALL BE THE RESPONSIBILITY OF THE JOB SITE SUPERINTENDENT TO PROPERLY TRAIN ALL PERSONNEL IN THE USE OF THE SPCC PLAN. SANITARY WASTES	<ul> <li>TERMINATION IS SUBMITTED.</li> <li>MEASURE AND RECORD RAINFALL WITHIN DISTURBED AREAS OF THE SITE THAT HAVE NOT MET FINAL STABILIZATION EVERY 24 HOURS EXCEPT ANY NON-WORKING SATURDAY, NON-WORKING SUNDAY AND NON-WORKING FEDERAL HOLIDAY. THE DATA COLLECTED FOR THE PURPOSE OF COMPLIANCE WITH THIS PERMIT SHALL BE REPRESENTATIVE O THE MONITORED ACTIVITY. MEASUREMENT OF RAINFALL MAY BE SUSPENDED IF ALL AREAS OF THE SITE HAVE UNDER FINAL STABILIZATION OR ESTABLISHED A CROP OF ANNUAL VEGETATION AND A SEEDING OF TARGET PERENNIALS APPROPRIATE FOR THE REGION.</li> <li>CERTIFIED PERSONNEL (PROVIDED BY THE PRIMARY PERMITTEE) SHALL INSPECT THE FOLLOWING AT LEAST ONCE EVE SEVEN (7) CALENDAR DAYS AND WITHIN 24 HOURS OF THE END OF A STORM THAT IS 0.5 INCHES RAINFALL OR GREAT (UNLESS SUCH STORM ENDS AFTER 5:00 PM ON ANY FRIDAY OR ON ANY NON-WORKING SATURDAY, NON-WORKING SUNDAY OR ANY NON-WORKING FEDERAL HOLIDAY IN WHICH CASE THE INSPECTION SHALL BE COMPLETED BY THE OF THE NEXT BUSINESS DAY AND/OR WORKING DAY, WHICHEVER OCCURS FIRST): (A) DISTURBED AREAS OF THE PRIM PERMITTEE'S CONSTRUCTION SITE; (B) AREAS USED BY THE PRIMARY PERMITTEE FOR STORAGE OF MATERIALS THAT A EXPOSED TO PRECIPITATION; AND (C) STRUCTURAL CONTROL MEASURES. EROSION AND SEDIMENT CONTROL MEAS IDENTIFIED IN THE PLAN APPLICABLE TO THE PRIMARY PERMITTEE'S SITE SHALL BE OBSERVED TO ENSURE THAT THEY OPERATING CORRECTLY. WHERE DISCHARGE LOCATIONS OR POINTS ARE ACCESSIBLE, THEY SHALL BE INSPECTED TO ASCERTAIN WHETHER EROSION CONTROL MEASURES ARE EFFECTIVE IN PREVENTING SIGNIFICANT IMPACTS TO RECE WATER(S). FOR AREAS OF A SITE THAT HAVE UNDERGONE FINAL STABILIZATION OR ESTABLISHED CROP OF ANNUAL VEGETATION AND A SEEDING OF TARGET PERENNIALS APPROPRIATE FOR THE REGION, THE PERMITTEE MUST COMPL WITH PART IV.D.4.A.(4). THESE INSPECTIONS MUST BE CONDUCTED UNTIL A NOTICE OF TERMINATION IS SUBMITTED.</li> </ul>
POSTED AT THE JOBSITE AND THE CONTRACTOR WILL BE RESPONSIBLE FOR SEEING THAT THESE PROCEDURES ARE FOLLOWED. ALL HAZARDOUS WASTE MATERIALS WILL BE DISPOSED OF IN THE MANNER SPECIFIED BY LOCAL, STATE, AND/OR FEDERAL REGULATIONS AND BY THE MANUFACTURER OF SUCH PRODUCTS. THE JOB SITE SUPERINTENDENT, WHO WILL ALSO BE RESPONSIBLE FOR SEEING THAT THESE PRACTICES ARE FOLLOWED, WILL INSTRUCT SITE PERSONNEL IN THESE PRACTICES. MATERIAL SAFETY DATA SHEETS (MSDS'S) FOR EACH SUBSTANCE WITH HAZARDOUS PROPERTIES THAT IS USED ON THE JOBSITE WILL BE OBTAINED AND USED FOR THE PROPER MANAGEMENT OF POTENTIAL WASTES THAT MAY RESULT FROM THESE PRODUCTS. AN MSDS WILL BE POSTED IN THE IMMEDIATE AREA WHERE SUCH PRODUCT IS STORED AND/OR USED AND ANOTHER COPY OF EACH MSDS WILL BE MAINTAINED IN THE ESPCP FILE AT THE JOB SITE CONSTRUCTION TRAILER OFFICE. EACH EMPLOYEE WHO MUST HANDLE A SUBSTANCE WITH HAZARDOUS PROPERTIES WILL BE INSTRUCTED ON THE USE OF MSDS SHEETS AND THE SPECIFIC INFORMATION IN THE APPLICABLE MSDS FOR THE PRODUCT HE/SHE IS USING. PARTICULARLY REGARDING SPILL CONTROL TECHNIQUES. THE CONTACTOR WILL IMPLEMENT THE SPILL PREVENTION CONTROL AND COUNTERMEASURES (SPCC) PLAN FOUND WITHIN THIS ESPCP AND WILL TRAIN ALL PERSONNEL IN THE PROPER CLEANUP AND HANDLING OF SPILLED MATERIALS. NO SPILLED HAZARDOUS MATERIALS OR HAZARDOUS WASTES WILL BE ALLOWED TO COME IN CONTACT WITH STORMWATER DISCHARGES. IF SUCH CONTACT OCCURS, THE STORMWATER DISCHARGE WILL BE ALLOWED TO COME IN CONTACT WITH STORMWATER DISCHARGES. IF SUCH CONTACT OCCURS, THE STORMWATER DISCHARGE WILL BE CONTAINED ON SITE UNTIL APPROPRIATE MEASURE IN COMPLIANCE WITH STATE AND FEDERAL REGULATIONS ARE TAKEN TO DISPOSE OF SUCH CONTAMINATED STORMWATER. IT SHALL BE THE RESPONSIBILITY OF THE JOB SITE SUPERINTENDENT TO PROPERLY TRAIN ALL PERSONNEL IN THE USE OF THE SPCC PLAN.	<ul> <li>TERMINATION IS SUBMITTED.</li> <li>MEASURE AND RECORD RAINFALL WITHIN DISTURBED AREAS OF THE SITE THAT HAVE NOT MET FINAL STABILIZATION EVERY 24 HOURS EXCEPT ANY NON-WORKING SATURDAY, NON-WORKING SUDDAY AND NON-WORKING FEDERAL HOLIDAY. THE DATA COLLECTED FOR THE PURPOSE OF COMPLIANCE WITH THIS PERMIT SHALL BE REPRESENTATIVE of THE MONITORED ACTIVITY. MEASUREMENT OF RAINFALL MAY BE SUSPENDED IF ALL AREAS OF THE SITE HAVE UNDEF FINAL STABILIZATION OR ESTABLISHED A CROP OF ANNUAL VEGETATION AND A SEEDING OF TARGET PERENNIALS APPROPRIATE FOR THE REGION.</li> <li>CERTIFIED PERSONNEL (PROVIDED BY THE PRIMARY PERMITTEE) SHALL INSPECT THE FOLLOWING AT LEAST ONCE EVE SEVEN (7) CALENDAR DAYS AND WITHIN 24 HOURS OF THE END OF A STORM THAT IS 0.5 INCHES RAINFALL OR GREAT (UNLESS SUCH STORM ENDS AFTER 5:00 PM ON ANY FRIDAY OR ON ANY NON-WORKING SATURDAY, NON-WORKING SUNDAY OR ANY NON-WORKING FEDERAL HOLIDAY IN WHICH CASE THE INSPECTION SHALL BE COMPLETED BY THE OF THE NEXT BUSINESS DAY AND/OR WORKING DAY, WHICHEVER OCCURS FIRST); (A) DISTURBED AREAS OF THE PRIM PERMITTEE'S CONSTRUCTION SITE; (B) AREAS USED BY THE PRIMARY PERMITTEE FOR STORAGE OF MATERIALS THAT EXPOSED TO PRECIPITATION; AND (C) STRUCTURAL CONTROL MEASURES. EROSION AND SEDIMENT CONTROL MEAS IDENTIFIED IN THE PLAN APPLICABLE TO THE PRIMARY PERMITTEE'S SITE SHALL BE OBSERVED TO ENSURE THAT THEY OPERATING CORRECTLY. WHERE DISCLARGE LOCATIONS OR POINTS ARE ACCESSIBLE, THEY SHALL BE INSPECTED TO ASCERTAIN WHETHER EROSION CONTROL MEASURES ARE EFFECTIVE IN PREVENTING SIGNIFICANT IMPACTS TO RECE WATER(S). FOR AREAS OF A SITE THAT HAVE UNDERGONE FINAL STABILIZATION OR ESTABLISHED CROP OF ANNUAL VEGETATION AND A SEEDING OF TARGET PERENNIALS APPROPRIATE FOR THE REGION, THE PERMITTEE MUST COMPI WITH PART IV.D.4.A.(4). THESE INSPECTIONS MUST BE CONDUCTED UNTIL A NOTICE OF TERMINATION IS SUBMITTED.</li> <li>CERTIFIED PERSONNEL (PROVIDED BY THE PRIMARY PERMINTEE) SHALL INSPECT AT LEAST ONCE PER MONTH DURING TERM OF THIS PERMIT (I.E., UNTIL A NOTICE OF TERMINATION H</li></ul>
POSTED AT THE JOBSITE AND THE CONTRACTOR WILL BE RESPONSIBLE FOR SEEING THAT THESE PROCEDURES ARE FOLLOWED. ALL HAZARDOUS WASTE MATERIALS WILL BE DISPOSED OF IN THE MANNER SPECIFIED BY LOCAL, STATE, AND/OR FEDERAL REGULATIONS AND BY THE MANUFACTURER OF SUCH PRODUCTS. THE JOB SITE SUPERINTENDENT, WHO WILL ALSO BE RESPONSIBLE FOR SEEING THAT THESE PRACTICES ARE FOLLOWED, WILL INSTRUCT SITE PERSONNEL IN THESE PRACTICES. MATERIAL SAFETY DATA SHEETS (MSDS'S) FOR EACH SUBSTANCE WITH HAZARDOUS PROPERTIES THAT IS USED ON THE JOBSITE WILL BE OBTAINED AND USED FOR THE PROPER MANAGEMENT OF POTENTIAL WASTES THAT MAY RESULT FROM THESE PRODUCTS. AN MSDS WILL BE POSTED IN THE IMMEDIATE AREA WHERE SUCH PRODUCT IS STORED AND/OR USED AND ANOTHER COPY OF EACH MSDS WILL BE MAINTAINED IN THE ESPCP FILE AT THE JOB SITE CONSTRUCTION TRAILER OFFICE. EACH EMPLOYEE WHO MUST HANDLE A SUBSTANCE WITH HAZARDOUS PROPERTIES WILL BE INSTRUCTED ON THE USE OF MSDS SHEETS AND THE SPECIFIC INFORMATION IN THE APPLICABLE MSDS FOR THE PRODUCT HE/SHE IS USING. PARTICULARLY REGARDING SPILL CONTROL TECHNIQUES. THE CONTACTOR WILL IMPLEMENT THE SPILL PREVENTION CONTROL AND COUNTERMEASURES (SPCC) PLAN FOUND WITHIN THIS ESPCP AND WILL TRAIN ALL PERSONNEL IN THE PROPER CLEANUP AND HANDLING OF SPILLED MATERIALS. NO SPILLED HAZARDOUS MATERIALS OR HAZARDOUS WASTES WILL BE ALLOWED TO COME IN CONTACT WITH STORMWATER DISCHARGES. IF SUCH CONTACT OCCURS, THE STORMWATER DISCHARGE WILL BE ALLOWED TO SOME UNTIL APPROPRIATE MEASURE IN COMPLIANCE WITH STATE AND FEDERAL REGULATIONS ARE TAKEN TO DISPOSE OF SUCH CONTAMINATED STORMWATER. IT SHALL BE THE RESPONSIBILITY OF THE JOB SITE SUPERINTENDENT TO PROPERLY TRAIN ALL PERSONNEL IN THE USE OF THE SPCC PLAN. SANITARY WASTES A MINIMUM OF ONE PORTABLE SANITARY UNIT WILL BE PROVIDED FROM EVERY TEN (10) WORKERS ON THE SITE. ALL SANITARY WASTE WILL BE COLLECTED FORM THE PORTABLE UNITS A MINIMUM OF ONE TIME PER WEEK BY A LICENSED PORTABLE FACILITY PROVIDER IN	<ul> <li>TERMINATION IS SUBMITTED.</li> <li>MEASURE AND RECORD RAINFALL WITHIN DISTURBED AREAS OF THE SITE THAT HAVE NOT MET FINAL STABILIZATION EVERY 24 HOURS EXCEPT ANY NON-WORKING SATURDAY, NON-WORKING SUNDAY AND NON-WORKING FEDERAL HOLIDAY. THE DATA COLLECTED FOR THE PURPOSE OF COMPLIANCE WITH THIS PERMIT SHALL BE REPRESENTATIVE ( THE MONITORED ACTIVITY. MEASUREMENT OF RAINFALL MAY BE SUSPENDED IF ALL AREAS OF THE SITE HAVE UNDEF FINAL STABILIZATION OR ESTABLISHED A CROP OF ANNUAL VEGETATION AND A SEEDING OF TARGET PERENNIALS APPROPRIATE FOR THE REGION.</li> <li>CERTIFIED PERSONNEL (PROVIDED BY THE PRIMARY PERMITTEE) SHALL INSPECT THE FOLLOWING AT LEAST ONCE EVE SEVEN (7) CALENDAR DAYS AND WITHIN 24 HOURS OF THE END OF A STORM THAT IS 0.5 INCHES RAINFALL OR GREAT (UNLESS SUCH STORM ENDS AFTER 5:00 PM ON ANY FRIDAY OR ON ANY NON-WORKING SATURDAY, NON-WORKING SUNDAY OR ANY NON-WORKING FEDERAL HOLIDAY IN WHICH CASE THE INSPECTION SHALL BE COMPLETED BY THE OF THE NEXT BUSINESS DAY AND/OR WORKING DAY, WHICHEVER OCCURS FIRST): (A) DISTURBED AREAS OF THE PRIM PERMITTEE'S CONSTRUCTION SITE; (B) AREAS USED BY THE PRIMARY PERMITTEE FOR STORAGE OF MATERIALS THAT A EXPOSED TO PRECIPITATION; AND (C) STRUCTURAL CONTROL MEASURES. EROSION AND SEDIMENT CONTROL MEAS IDENTIFIED IN THE PLAN APPLICABLE TO THE PRIMARY PERMITTEE'S SITE SHALL BE OBSERVED TO ENSURE THAT THEY OPERATING CORRECTLY. WHERE DISCHARGE LOCATIONS OR POINTS ARE ACCESSIBLE, THEY SHALL BE INSPECTED TO ASCERTAIN WHETHER EROSION CONTROL MEASURES ARE EFFECTIVE IN PREVENTING SIGNIFICANT IMPACTS TO RECE WATER(S). FOR AREAS OF A SITE THAT HAVE UNDERGONE FINAL STABILIZATION OR ESTABLISHED CROP OF ANNUAL VEGETATION AND A SEEDING OF TARGET PERENNIALS APPROPRIATE FOR THE REGION, THE PERMITTEE MUST COMPI WITH PART IV.D.4.A.(4). THESE INSPECTIONS MUST BE CONDUCTED UNTIL A NOTICE OF TERMINATION IS SUBMITTED.</li> <li>CERTIFIED PERSONNEL (PROVIDED BY THE PRIMARY PERMITTEE) SHALL INSPECT AT LEAST ONCE PER MONTH DURING TERM OF THIS PERMIT (I.E., UNTIL A NOTICE OF TERMINATION</li></ul>
POSTED AT THE JOBSITE AND THE CONTRACTOR WILL BE RESPONSIBLE FOR SEEING THAT THESE PROCEDURES ARE FOLLOWED. ALL HAZARDOUS WASTE MATERIALS WILL BE DISPOSED OF IN THE MANNER SPECIFIED BY LOCAL, STATE, AND/OR FEDERAL REGULATIONS AND BY THE MANUFACTURER OF SUCH PRODUCTS. THE JOB SITE SUPERINTENDENT, WHO WILL ALSO BE RESPONSIBLE FOR SEEING THAT THESE PRACTICES ARE FOLLOWED, WILL INSTRUCT SITE PERSONNEL IN THESE PRACTICES. MATERIAL SAFETY DATA SHEETS (MSDS'S) FOR EACH SUBSTANCE WITH HAZARDOUS PROPERTIES THAT IS USED ON THE JOBSITE WILL BE OBTAINED AND USED FOR THE PROPER MANAGEMENT OF POTENTIAL WASTES THAT MAY RESULT FROM THESE PRODUCTS. AN MSDS WILL BE POSTED IN THE IMMEDIATE AREA WHERE SUCH PRODUCT IS STORED AND/OR USED AND ANOTHER COPY OF EACH MSDS WILL BE MAINTAINED IN THE ESPCP FILE AT THE JOB SITE CONSTRUCTION TRAILER OFFICE. EACH EMPLOYEE WHO MUST HANDLE A SUBSTANCE WITH HAZARDOUS PROPERTIES WILL BE INSTRUCTED ON THE USE OF MSDS SHEETS AND THE SPECIFIC INFORMATION IN THE APPLICABLE MSDS FOR THE PRODUCT HE/SHE IS USING. PARTICULARLY REGARDING SPILLC ONTROL TECHNIQUES. THE CONTACTOR WILL IMPLEMENT THE SPILL PREVENTION CONTROL AND COUNTERMEASURES (SPCC) PLAN FOUND WITHIN THIS ESPCP AND WILL PERSONNEL IN THE PROPER CLEANUP AND HANDLING OF SPILLED MATERIALS. NO SPILLED HAZARDOUS MATERIALS. OR HAZARDOUS WASTES WILL BE ALLOWED TO COME IN CONTACT WITH STORMWATER DISCHARGES. IF SUCH CONTACT OCCURS, THE STORMWATER DISCHARGE WILL BE CONTAINED ON SITE UNTIL APPROPRIATE MEASURE IN COMPLIANCE WITH STATE AND FEDERAL REGULATIONS ARE TAKEN TO DISOSE OF SUCH CONTAINATED STORMWATER. IT SHALL BE THE RESPONSIBILITY OF THE JOB SITE SUPERINTENDENT TO PROPERLY TRAIN ALL PERSONNEL IN THE USE OF THE SPCC PLAN. SANITARY WASTES A MINIMUM OF ONE PORTABLE SANITARY UNIT WILL BE PROVIDED FROM EVERY TEN (10) WORKERS ON THE SITE. ALL SANITARY WASTE WILL BE COLLECTED FORM THE PORTABLE UNITS A MINIMUM OF ONE TIME PER WEEK BY A LICENSED PORTABLE FACILITY PROVIDER IN COMPLETE COMPLIANCE WITH LOCAL AND STATE REGULATIONS. ALL SAN	<ul> <li>TERMINATION IS SUBMITTED.</li> <li>MEASURE AND RECORD RAINFALL WITHIN DISTURBED AREAS OF THE SITE THAT HAVE NOT MET FINAL STABILIZATION EVERY 24 HOURS EXCEPT ANY NON-WORKING SATURDAY, NON-WORKING SUNDAY AND NON-WORKING FEDERAL HOLIDAY. THE DATA COLLECTED FOR THE PURPOSE OF COMPLIANCE WITH THIS PERMIT SHALL BE REPRESENTATIVE (THE MONITORED ACTIVITY. MEASUREMENT OF RAINFALL MAY BE SUSPENDED IF ALL AREAS OF THE SITE HAVE UNDER FINAL STABILIZATION OR ESTABLISHED A CROP OF ANNUAL VEGETATION AND A SEEDING OF TARGET PERENNIALS APPROPRIATE FOR THE REGION.</li> <li>CERTIFIED PERSONNEL (PROVIDED BY THE PRIMARY PERMITTEE) SHALL INSPECT THE FOLLOWING AT LEAST ONCE EVEN (7) CALENDAR DAYS AND WITHIN 24 HOURS OF THE END OF A STORM THAT IS 0.5 INCHES RAINFALL OR GREAT (UNLESS SUCH STORM ENDS AFTER 5::00 PM ON ANY FRIDAY OR ON ANY NON-WORKING SATURDAY, NON-WORKING SUNDAY OR ANY NON-WORKING FEDERAL HOLIDAY IN WHICH CASE THE INSPECTION SHALL BE COMPLETED BY THE OF THE NEXT BUSINESS DAY AND/OR WORKING DAY, WHICHEVER OCCURS FIRST): (A) DISTURBED AREAS OF THE PRIMARY PERMITTEE'S SITE SHALL BE COMPLETED BY THE I OF THE NEXT BUSINESS DAY AND/OR WORKING DAY, WHICHEVER OCCURS FIRST): (A) DISTURBED AREAS OF THE PRIMARY PERMITTEE'S SITE SHALL BE OMFLETED TO THE PRIMARY PERMITTEE FOR STORAGE OF MATERIALS THAT A EXPOSED TO PRECIPITATION; AND (C) STRUCTURAL CONTROL MEASURES. EROSION AND SEDIMENT CONTROL MEAS IDENTIFIED IN THE PLAN APPLICABLE TO THE PRIMARY PERMITTEE'S SITE SHALL BE INSPECTED TO ASCERTAIN WHETHER EDSION CONTROL MEASURES ARE EFFECTIVE IN PREVENTING SIGNIFICANT IMPACTS TO RECE WATER(S). FOR AREAS OF A SITE THAT HAVE UNDERGONE FINAL STABILIZATION OR ESTABLISHED CROP OF ANNUAL VEGETATION AND A SEEDING OF TARGET PERENNIALS APPROPRIATE FOR THE REGION, THE PERMITTEE MONT TO RESONE (PRONTH DURING OF TARGET PERENNIALS APPROPRIATE FOR THE REGION. THE SE MOST OOTROL MEASURES ARE EFFECTIVE IN PREVENTING SIGNIFICANT IMPACTS TO RECE WATER(S). FOR AREAS OF A SITE THAT HAVE UNDERGONE FINAL STABILIZATION OR ESTABLISHED COMPI WITH PAR</li></ul>
POSTED AT THE JOBSITE AND THE CONTRACTOR WILL BE RESPONSIBLE FOR SEEING THAT THESE PROCEDURES ARE FOLLOWED. ALL HAZARDOUS WASTE MATERIALS WILL BE DISPOSED OF IN THE MANNER SPECIFIED BY LOCAL, STATE, AND/OR FEDERAL REGULATIONS AND BY THE MANUFACTURER OF SUCH PRODUCTS. THE JOB SITE SUPERINTENDENT, WHO WILL ALSO BE RESPONSIBLE FOR SEEING THAT THESE PRACTICES ARE FOLLOWED, WILL INSTRUCT SITE PERSONNEL IN THESE PRACTICES. MATERIAL SAFETY DATA SHEETS (KDSD'S) FOR EACH SUBSTANCE WITH HAZARDOUS PROPERTIES THAT IS USED ON THE JOBSITE WILL BE OBTAINED AND USED FOR THE PROPER MANAGEMENT OF POTENTIAL WASTES THAT MAY RESULT FROM THESE PRODUCTS. AN MSDS WILL BE POSTED IN THE IMMEDIATE AREA WHERE SUCH PRODUCT IS STORED AND/OR USED AND ANOTHER COPY OF EACH MSDS WILL BE MAINTAINED IN THE ISPCPIEL AT THE JOB SITE CONSTRUCTION TRAILER OFFICE. EACH EMPLOYEE WHO MUST HANDLE A SUBSTANCE WITH HAZARDOUS PROPERTIES WILL BE INSTRUCTED ON THE USE OF MSDS SHEETS AND THE SPECIFIC INFORMATION IN THE APPLICABLE MSDS FOR THE PRODUCT HE/SHE IS USING. PARTICULARLY REGARDING SPILLE ONTROL TECHNIQUES. THE CONTACTOR WILL IMPLEMENT THE SPILL PREVENTION CONTROL AND COUNTERMEASURES (SPCC) PLAN FOUND WITHIN THIS ESPCP AND WILL TRAIN ALL PERSONNEL IN THE PROPER CLEANUP AND HANDLING OF SPILLED MATERIALS. NO SPILLED HAZARDOUS MATERIALS OR HAZARDOUS WASTES WILL BE ALLOWED TO COME IN CONTROL TWITH STORMWATER DISCHARGES. IF SUCH CONTACT OCCURS, THE STORMWATER DISCHARGE WILL BE CONTAINED ON SITE UNTIL APPROPRIATE MEASURE IN COMPLIANCE WITH STATE AND FEDERAL REGULATIONS ARE TAKEN TO DISPOSE OF SUCH CONTAMINATED STORMWATER. IT SHALL BE THE RESPONSIBILITY OF THE JOB SITE SUPERINTENDENT TO PROPERLY TRAIN ALL PERSONNEL IN THE USE OF THE SPCC PLAN. SANITARY WASTES A MINIMUM OF ONE PORTABLE SANITARY UNIT WILL BE PROVIDED FROM EVERY TEN (10) WORKERS ON THE SITE. ALL SANITARY WASTE WILL BE COLLECTED FORM THE PORTABLE UNITS A MINIMUM OF ONE TIME PER WEEK BY A LICENSED PORTABLE FACILITY PROVIDER IN COMPLETE COMPLIANCE WITH LOCAL AND STATE REGULATIONS	<ul> <li>TERMINATION IS SUBMITTED.</li> <li>MEASURE AND RECORD RAINFALL WITHIN DISTURBED AREAS OF THE SITE THAT HAVE NOT MET FINAL STABILIZATION EVERY 24 HOURS EXCEPT ANY NON-WORKING SATURDAY, NON-WORKING SUNDAY AND NON-WORKING FEDERAL HOLIDAY. THE DATA COLLECTED FOR THE PROPOSE OF COMPLIANCE WITH THIS PERMIT SHALL BE REPRESENTATIVE I THE MONITORED ACTIVITY. MEASUREMENT OF RAINFALL MAY BE SUSPENDED IF ALL AREAS OF THE SITE HAVE UNDEF FINAL STABILIZATION OR ESTABLISHED A CROP OF ANNUAL VEGETATION AND A SEEDING OF TARGET PERENNIALS APPROPRIATE FOR THE REGION.</li> <li>CERTIFIED PERSONNEL (PROVIDED BY THE PRIMARY PERMITTEE) SHALL INSPECT THE FOLLOWING AT LEAST ONCE EVE SEVEN (7) CALENDAR DAYS AND WITHIN 24 HOURS OF THE END OF A STORM THAT IS 0.5 INCHES RAINFALL OR GREAT (UNLESS SUCH STORM ENDS AFTER 5:00 PM ON ANY FRIDAY OR ON ANY NON-WORKING SATURDAY, NON-WORKING SUNDAY OR ANY NON-WORKING FEDERAL HOLIDAY IN WHICH CASE THE INSPECTION SHALL BE COMPLETED BY THE I'D OF THE NEXT BUSINESS DAY AND/OR WORKING DAY, WHICH EVER OCCURS FIRST: (A) DISTURBED AREAS OF THE PRIM PERMITTEE'S CONSTRUCTION SITE; (B) AREAS USED BY THE PRIMARY PERMITTEE FOR STORAGE OF MATERIALS THAT THEY OP FRAINTIGE CORECTIV. WHERE DISCHARGE LOCATIONS OR POINTS ARE ACCESSIBLE, THEY SHALL BE INSPECTED TO ASCERTAIN WHETHER EROSION CONTROL MEASURES ARE EFFECTIVE IN PREVENTING SIGNIFICANT IMPACTS TO RECE WATER(S), FOR AREAS OF A SITE THAT HAVE UNDERGONE FINAL STABLIZATION OR ESTABLISHED COOP OF ANNUAL VEGETATION AND A SEEDING OF TARGET PERENNIALS APPROPRIATE FOR THE RESOLOR OF A ASTER THAT THAY UNDERGONE FINAL STABLIZATION OR ESTABLISHED ACE OF A SITE THAT HAVE UNDERGONE FINAL STABLIZATION OR ESTABLISHED COM FINAL STABLISHED CONCE OF THE REGION. THE PERMITTEE WATTON IS SUBMITTED.</li> <li>CERTIFIED PERSONNEL (PROVIDED BY THE PRIMARY PERMITTEE) SHALL BE INSPECTED TO ASCERTION AND A SEEDING OF TARGET FERENNIALS APPROPRIATE FOR THE REGOIN, THE SECOND CONTROL MEASURES ARE EFFECTIVE IN PREVENTING SIGNIFICANT IMPACTS TO RECE WATER(S), FOR AREAS OF A SITE THAT</li></ul>
POSTED AT THE JOBSITE AND THE CONTRACTOR WILL BE RESPONSIBLE FOR SEEING THAT THESE PROCEDURES ARE FOLLOWED. ALL HAZARDOUS WASTE MATERIALS WILL BE DISPOSED OF IN THE MANNER SPECIFIED BY LOCAL, STATE, AND/OR FEDERAL REGULATIONS AND BY THE MANUFACTURER OF SUCH PRODUCTS. THE JOB SITE SUPERINTENDENT, WHO WILL ALSO BE RESPONSIBLE FOR SEEING THAT THESE PRACTICES ARE FOLLOWED, WILL INSTRUCT SITE PERSONNEL IN THESE PRACTICES. MATERIAL SAFETY DATA SHEETS (MSDS'S) FOR EACH SUBSTANCE WITH HAZARDOUS PROPERTIES THAT IS USED ON THE JOBSITE WILL BE OBTAINED AND USED FOR THE PROPER MANAGEMENT OF POTENTIAL WASTES THAT MAY RESULT FROM THESE PRODUCTS. AN MSDS WILL BE POSTED IN THE IMMEDIATE AREA WHERE SUCH PRODUCT IS STORED AND/OR USED AND ANOTHER COPY OF EACH MSDS WILL BE MAINTAINED IN THE ESPCP FILE AT THE JOB SITE CONSTRUCTION TRAILER OFFICE. EACH EMPLOYEE WHO MUST HANDLE A SUBSTANCE WITH HAZARDOUS PROPERTIES WILL BE INSTRUCTED ON THE USE OF MSDS SHEETS AND THE SPECIFIC INFORMATION IN THE APPLICABLE MSDS FOR THE PRODUCT HE/SHE IS USING. PARTICULARLY REGARDING SPILL CONTROL TECHNIQUES. THE CONTACTOR WILL IMPLEMENT THE SPILL PREVENTION CONTROL AND COUNTERMEASURES (SPCC) PLAN FOUND WITHIN THIS ESPCP AND WILL FRAIN ALL PERSONNEL IN THE PROPER CLEANUP AND HANDLING OF SPILLED MATERIALS. NO SPILLED HAZARDOUS MATERIALS OR HAZARDOUS WASTES WILL BE ALLOWED TO COME IN CONTACT WITH STORMWATER DISCHARGES. IF SUCH CONTACT OCCURS, THE STORMWATER DISCHARGE WILL BE CONTAINED ON SITE UNTIL APPROPRIATE MEASURE IN COMPLIANCE WITH STATE AND FEDERAL REGULATIONS ARE TAKEN TO DISPOSE OF SUCH CONTAMINATED STORMWATER. TIS HALL BE THE RESPONSIBILITY OF THE JOB SITE SUPERINTENDENT TO PROPERLY TRAIN ALL PERSONNEL IN THE USE OF THE SPCC PLAN. SANITARY WASTES A MINIMUM OF ONE PORTABLE SANITARY UNIT WILL BE PROVIDED FROM EVERY TEN (10) WORKERS ON THE SITE. ALL SANITARY WASTE WILL BE COLLECTED FORM THE PORTABLE UNITS A MINIMUM OF ONE TIME PER WEEK BY A LICENSED PORTABLE FACILITY PROVIDER IN COMPLETE COMPLIANCE WITH LOCAL AND STATE REGULATION	<ul> <li>TERMINATION IS SUBMITTED.</li> <li>MEASURE AND RECORD RAINFALL WITHIN DISTURBED AREAS OF THE SITE THAT HAVE NOT MET FINAL STABILIZATION EVERY 24 HOURS EXCEPT ANY NON-WORKING SATURDAY, NON-WORKING SUNDAY AND NON-WORKING FEDERAL HOLIDAY. THE DATA COLLECTED FOR THE PURPOSE OF COMPLIANCE WITH THIS PERMIT SHALL BE REPRESENTATIVE IT THE MONITORED ACTIVITY. MEASUREMENT OF RAINFALL MAY BE SUSPENDED IF ALL AREAS OF THE SITE HAVE UNDER FINAL STABILIZATION OR ESTABLISHED A CROP OF ANNUAL VEGETATION AND A SEEDING OF TARGET PERENNIALS APPROPRIATE FOR THE REGION.</li> <li>CERTIFIED PERSONNEL (PROVIDED BY THE PRIMARY PERMITTEE) SHALL INSPECT THE FOLLOWING AT LEAST ONCE EVES (V) CALENDAR DAYS AND WITHIN 24 HOURS OF THE END OF A STORM THAT IS 0.5 INCHES RAINFALL OR GREAT (UNLESS SUCH STORM ENDS AFTER 5:00 PM ON ANY FRIDAY OR ON ANY NON-WORKING SATURDAY, NON-WORKING SUNDAY OR ANY NON-WORKING GAZ, WHICHEVER OCCURS FIRST: (a) DISTURBED AREAS OF THE PRIM PERMITTEE'S CONSTRUCTION SITE; (B) AREAS USED BY THE PRIMARY PERMITTEE'S CROSION AND SEDIMENT CONTROL MEASURES. REOSION AND SEDIMENT CONTROL MEASURES ARE EFFECTIVE. IN PREVENTING SIGNIFICANT IMPACTS TO RECE WATER(S). FOR AREAS OF A SITE HAT HAVE UNDERGONE FINAL STABILIZATION OR ESTABLISHED CROP OF ANNUAL VEGETATION AND A SEEDING OF TARGET PERIMARY PERMITTEE'S SHALL BE OBSERVED TO ENSURE THAT THEY OPERATING CORRECTLY. WHERE DISCHARGE LOCATIONS OR POINTS ARE ACCESSIBLE, THEY SHALL BE INSPECTED TO ASCERTAIN WHETHER EROSION CONTROL MEASURES ARE EFFECTIVE. IN PREVENTING SIGNIFICANT IMPACTS TO RECE WATER(S). FOR AREAS OF A SITE THAT HAVE UNDERGONE FINAL STABILIZATION OR ESTABLISHED CROP OF ANNUAL VEGETATION AND A SEEDING OF TARGET PERENNIALS APPROPRIATE FOR THE REGION, THE PERMINTED INTO AS SEEDING OF TARGET PERENNIALS APPROPRIATE FOR THE SIGNIFICANT IMPACTS TO RECE WATER(S). FOR AREAS OF A SITE THAT HAVE UNDERGONE FINAL STABILIZATION OR ESTABLISHED CROP OF ANNUAL VEGETATION AND A SEEDING OF TARGET PERENNIALS APPROPRIATE FOR THE PERMINTED INTEL PRIMARY PERMITTEE'S SHALL BE INSPE</li></ul>
POSTED AT THE JOBSITE AND THE CONTRACTOR WILL BE RESPONSIBLE FOR SEEING THAT THESE PROCEDURES ARE FOLLOWED. ALL HAZARDOUS WASTE MATERIALS WILL BE DISPOSED OF IN THE MANNER SPECIFIED BY LOCAL, STATE, AND/OR FEDERAL REGULATIONS AND BY THE MANUFACTURER OF SUCH PRODUCTS. THE JOB SITE SUPERINTENDENT, WHO WILL ALSO BE RESPONSIBLE FOR SEEING THAT THESE PRACTICES ARE FOLLOWED, WILL INSTRUCT SITE PERSONNEL IN THESE PRACTICES. MATERIAL SAFETY DATA SHEETS (MSDS'S) FOR EACH SUBSTANCE WITH HAZARDOUS PROPERTIES THAT IS USED ON THE JOBSITE WILL BE OBTAINED AND USED FOR THE PROPER MANAGEMENT OF POTENTIAL WASTES THAT MAY RESULT FROM THESE PRODUCTS. AN MSDS WILL BE POSTED IN THE IMMEDIATE AREA WHERE SUCH PRODUCT IS STORED AND/OR USED AND ANOTHER COPY OF EACH MSDS WILL BE MAINTAINED IN THE ESPCP FILE AT THE JOB SITE CONSTRUCTION TRAILER OFFICE. EACH EMPLOYEE WHO MUST HANDLE A SUBSTANCE WITH HAZARDOUS PROPERTIES WILL BE INSTRUCTED ON THE USE OF MSDS SHEETS AND THE SPECIFIC INFORMATION IN THE APPLICABLE MSDS FOR THE PRODUCT HE/SHE IS USING. PARTICULARLY REGARDING SPILL CONTROL TECHNIQUES. THE CONTACTOR WILL IMPLEMENT THE SPILL PREVENTION CONTROL AND COUNTERMEASURES (SPCC) PLAN FOUND WITHIN THIS ESPCP AND WILL TRAIN ALL PERSONNEL IN THE PROPER CLEANUP AND HANDLING OF SPILLED MATERIALS. NO SPILLED HAZARDOUS MATERIALS OR HAZARDOUS WASTES WILL BE ALLOWED TO COME IN CONTACT WITH STORMWATER DISCHARGES. IF SUCH CONTACT OCCURS, THE STORMWATER DISCHARGE WILL BE CONTAINED ON SITE UNTIL APPROPRIATE MESAURE IN COMPLIANCE WITH STATE AND FEDERAL REGULATIONS ARE TAKEN TO DISPOSE OF SUCH CONTACT WITH STORMWATER DISCHARGES. IF SUCH CONTACT OCCURS, THE STORMWATER DISCHARGE WILL BE CONTAINED ON SITE UNTIL APPROPRIATE DISCHARGES. IF SUCH CONTACT ONCE THE STORMWATER DISCHARGE WILL BE CONTAINED STOR WATER DISCHARGES. IF SUCH CONTACT ON THE JOB SITE SUPERINTENDENT TO PROPERLY TRAIN ALL PERSONNEL IN THE USE OF THE SPCC PLAN. SANITARY WASTES A MINIMUM OF ONE PORTABLE SANITARY UNIT WILL BE PROVIDED FROM EVERY TEN (10) WORKERS ON THE SITE.	<ul> <li>TERMINATION IS SUBMITTED.</li> <li>MEASURE AND RECORD RAINFALL WITHIN DISTURBED AREAS OF THE SITE THAT HAVE NOT MET FINAL STABILIZATION EVERY 24 HOURS EXCEPT ANY NON-WORKING SATURDAY, NON-WORKING SUNDAY AND NON-WORKING FEDERAL HOUDAY. THE DATA COLLECTED FOR THE PURPOSE OF COMPULANCE WITH THIS PERMIT SHALL BE RERESENTATIVE IT THE MONITORED ACTIVITY. MEASUREMENT OF RAINFALL MAY BE SUSPENDED IF ALL AREAS OF THE SITE HAVE UNDEF FINAL STABILIZATION OR ESTABLISHED A CROP OF ANNUAL VEGETATION AND A SEEDING OF TARGET PERENNIALS APPROPRIATE FOR THE REGION.</li> <li>CERTIFIED PERSONNEL (PROVIDED BY THE PRIMARY PERMITTEE) SHALL INSPECT THE FOLLOWING AT LEAST ONCE EVE SEVEN (7) CALENDAR DAYS AND WITHIN 24 HOURS OF THE END OF A STORM THAT IS 0.5 INCHES RAINFALL OR GREAT (UNLESS SUCH STORM ENDS AFTER 5:00 PM ON ANY RIDAY OR ON ANY NON-WORKING SUNDAY OR ANY NON-WORKING FEDERAL HOULDAY IN WHICH CASE THE INSPECTION SHALL BE COMPLETED BY THE OF THE NEDS AFTER 5:00 PM ON ANY RONAY OR ON ANY NON-WORKING SUNDAY OR ANY NON-WORKING FEDERAL HOULDAY IN WHICH CASE THE INSPECTION SHALL BE COMPLETED BY THE PRIMARY DEMITTEE'S SITE SHALL BE OBSERVED TO ENSURE THAT THEY OPERATING CORRECTLY. WHERE DISCHARGE LOCATIONS OR POINTS ARE ACCESSIBLE, THEY SHALL BE INSPECTED TO ASCERTAIN WHETHER EOSION CONTROL MEASURES ARE EFFECTIVE IN PREVENTING SIGNIFICANT IMPACTS TO RECE WATER(S), FOR AREAS OF A SITE THAT HAVE UNDERGONE FINAL STABILIZATION OR ESTABLISHED COOP OF ANNUAL VEGETATION AND A SEEDING OF TARGET PERENNIALS APPROPRIATE FOR THAR SEEDINGTON IS SUBMITTED) THE AREAS OF THE SITE HAAT HAVE UNDERGONE FINAL STABILIZATION ON ESTABLISHED COOP OF ANNUAL VEGETATION AND A SEEDING OF TARGET PERENNIALS APPROPRIATE FOR THE REGION, THE PERMITTER SUBMITTED WITH PART IV.D.A.4.(4). THESE INSPECTIONS MUST BE CONDUCTED UNTLA NOTICE OF TERMINATION IS SUBMITTED) THE AREAS OF THE SITE SHALL BE INSPECTED TO RECEINATION AND A SEEDING OF TARGET PERENNIALS APPROPRIATE FOR THE REGION, THE PERTITION AND A SEEDING OF TARGET PERENNIALS APPROPRING SIGNIF</li></ul>
POSTED AT THE JOBSITE AND THE CONTRACTOR WILL BE RESPONSIBLE FOR SEEING THAT THESE PROCEDURES ARE FOLLOWED. ALL HAZARDOUS WASTE MATERIALS WILL BE DISPOSED OF IN THE MANNER SPECIFIED BY LOCAL, STATE, AND/OR FEDERAL REGULATIONS AND BY THE MANUFACTURER OF SUCH PRODUCTS. THE JOB SITE SUPERINTENDENT, WHO WILL ALSO BE RESPONSIBLE FOR SEEING THAT THESE PRACTICES ARE FOLLOWED, WILL INSTRUCT SITE PERSONNEL IN THESE PRACTICES. MATERIAL SAFETY DATA SHEETS (MSDS'S) FOR EACH SUBSTANCE WITH HAZARDOUS PROPERTIES THAT IS USED ON THE JOBSITE WILL BE OBTIANED AND USED FOR THE PROPER MANAGEMENT OF POTENTIAL WASTES THAT MAY RESULT FROM THESE PRODUCTS. MSDS WILL BE POSTED IN THE IMMEDIATE AREA WHERE SUCH PRODUCT IS STORED AND/OR USED AND ANOTHER COPY OF EACH MSDS WILL BE MAINTAINED IN THE ESPECIFIC INFORMATION FOR FORENTIES THAT MAY RESULT FROM THESE PRODUCTS. AN MSDS WILL BE POSTED IN THE IMMEDIATE AREA WHERE SUCH PRODUCT IS STORED AND/OR USED AND ANOTHER COPY OF EACH MSDS WILL BE MAINTAINED IN THE ESPECIFIC ON THE JOB SITE CONSTRUCTION TRAILER OFFICE. EACH EMPLOYEE WHO MUST HANDLE A SUBSTANCE WITH HAZARDOUS PROPERTIES WILL BE INSTRUCTED ON THE USE OF MSDS SHAND THE SPECIFIC INFORMATION IN THE APPLICABLE MSDS FOR THE PRODUCT HESHE IS USING. PARTICULARLY REGARDING SPILL CONTROL TECHNIQUES. THE CONTACTOR WILL IMPLEMENT THE SPILL PREVENTION CONTROL AND COUNTERMEASURES (SPCC) PLAN FOUND WITHIN THIS ESPCP AND WILL TRAIN ALL PERSONNEL IN THE PROPER CLEANUP AND HANDLING OF SPILLED MATERIALS. NO SPILLED HAZARDOUS MATERIALS OR HAZARDOUS WASTES WILL BE ALLOWED TO COME IN CONTACT WITH STORMWATER DISCHARGES. IF SUCH CONTART AND FEDERAL REGULATIONS ARE TAKEN TO DISPOSE OF SUCH CONTAMINATED STORMWATER DISCHARGES. IF SUCH CONTAMINATED STORMWATER DISCHARGES. THE LOCANTENDENT TO PROPERLY TRAIN ALL PERSONNEL IN THE USE OF THE SPCC PLAN. SANITARY WASTES A MINIMUM OF ONE PORTABLE SANITARY UNIT WILL BE PROVIDED FROM EVERY TEN (10) WORKERS ON THE SITE ALL SANITARY WASTE WILL BE COLLECTED FORM THE PORTABLE SANITARY UNIT WILL DE PROVIDE FORM EVERY TEN (1	<ul> <li>TERMINATION IS SUBMITTED.</li> <li>MEASURE AND RECORD RAINFALL WITHIN DISTURBED AREAS OF THE SITE THAT HAVE NOT MET FINAL STABILIZATION EVERY 24 HOURS EXCEPT ANY NON-WORKING SATURDAY, NON-WORKING SUNDAY AND NON-WORKING FEDERAL HOLDAY. THE DATA COLLECTED FOR THE PURPOSE OF COMPLIANCE WITH THIS PERMIT SHALL BE REPRESENTATIVE I THE MONITORED ACTIVITY. MEASUREMENT OF RAINFALL MAY BE SUSPENDED IF ALL AREAS OF THE SITE HAVE UNDEF FINAL STABILIZATION OR ESTABLISHED A CROP OF ANNUAL VEGETATION AND A SEEDING OF TARGET PERENNIALS APPROPRIATE FOR THE REGION.</li> <li>CERTIFIED PERSONNEL (PROVIDED BY THE PRIMARY PERMITTE) SHALL INSPECT THE FOLLOWING AT LEAST ONCE EVEN SUNDAY OR CALENDAR DAYS AND WITHIN 24 HOURS OF THE END OF A STORM THAT IS 0.5 INCHES RAINFALL OR GREAT (UNLESS SUCH STORM ENDS AFTER 5:00 PM ON ANY RRIDAY OR ON ANYON-WORKING SATURDAY, NON-WORKING SUNDAY OR ANY NON-WORKING FEDERAL HOLDAY IN WHICH CASE THE INSPECTION SHALL BE COMPLETED BY THE OF THE NEXT BUSINESS DAY AND/OR WORKING DAY, WHICHEVER OCCURS FIRST; (A) DISTURBED AREAS OF THE FINM PERMITTE'S CONSTRUCTION SITE; (B) AREAS USED BY THE PRIMARY PERMITTEE' SONE STORAGE OF MATERIALS THAT <i>T</i> EXPOSED TO PRECIPITATION; AND (C) STRUCTURAL CONTROL MEASURES. EROSION AND SEDIMENT CONTROL MEAS IDENTIFIED IN THE PLAN APPLICABLE TO THE PRIMARY PERMITTE'S SITE SHALL BE OBSERVED TO ENSURE THAT THEY OF PRECIPITATION; AND (C) STRUCTURAL CONTROL MEASURES. REGOSION AND SEDIMENT CONTROL MEAS IDENTIFIED IN THE PLAN APPLICABLE TO THE PRIMARY PERMITTE'S SITE SHALL BE OBSERVED TO ENSURE THAT THAY WORTHING CORRECTLY. WHERE DISCHARGE LOCATIONS OR PROVINTIS ARE ACCESSIBLE, THEY SHALL BE INSPECTED TO ASCERTAIN WHETHER EROSION CONTROL MEASURES ARE EFFECTIVE IN PREVENTING SIGNIFICANT IMPACTS TO RECE WATER(S). FOR AREAS OF A SITE THAT HAVE WIDERGONE FINAL STABILIZATION OR ESTABLISHED COPO OF A ANNUAL VEGETATION AND A SEEDING OF TARGET PERENNIALS APPROPRIATE FOR THE REGION, THE PRIMITEE MUST COMPI WITH PART IV.D.4.4.(4). THESE INSPECTIONS MUST BE CONDUCTED UNTIL</li></ul>
POSTED AT THE JOBSITE AND THE CONTRACTOR WILL BE RESPONSIBLE FOR SEEING THAT THESE PROCEDURES ARE FOLLOWED. ALL HAZARDOUS WASTE MATERIALS WILL BE DISPOSED OF IN THE MANNER SPECIFIED BY LOCAL, STATE, AND/OR FEDERAL REGULATIONS AND BY THE MANUPACTURER OF SUCH PRODUCTS. THE JOB SITE SUPERINTENDENT, WHO WILL ALSO BE RESPONSIBLE FOR SEEING THAT THESE PRACTICES ARE FOLLOWED, WILL INSTRUCT SITE PERSONNEL IN THESE PRACTICES. MATERIAL SAFETY DATA SHEETS (MSDS'S) FOR FACH SUBSTANCE WITH HAZARDOUS PROPERTIES THAT IS USED ON THE JOBSITE WILL BE OBTAINED AND USED FOR THE PROPER MANAGEMENT OF POTENTIAL WASTES THAT MAY RESULT FROM THESE PRODUCTS. AN MSDS WILL BE FOSTED IN THE IMMEDIATE AREA WHERE SUCH PRODUCT IS STORED AND/OR USED AND ANOTHER COPY OF EACH MSDS WILL BE MAINTAINED IN THE SPEOP FILE AT THE JOB SITE CONSTRUCTION TRAILER OFFICE. EACH EMPLOYEE WHO MUST HANDLE A SUBSTANCE WITH HAZARDOUS PROPERTIES WILL BE INSTRUCTED ON THE USE OF MSDS SHEETS AND THE SPECIFIC INFORMATION IN THE APPLICABLE MSDS FOR THE PRODUCT HE/SHE IS USING. PARTICULARLY REGARDING SPILL CONTROL TECHNIQUES. THE CONTACTOR WILL IMPLEMENT THE SPILL PREVENTION CONTROL AND COUNTERMEASURES (SPCC) PLAN FOUND WITHIN THIS ESPCP AND WILL TRAIN ALL PERSONNEL IN THE PROPER CLEANUP AND HANDLING OF SPILLED MATERIALS. NO SPILLED HAZARDOUS MATERIALS OR HAZARDOUS WASTES WILL BE ALLOWED TO COME IN CONTROL AND COUNTERMEASURE IN COMPLIANCE WITH STATE AND FEDERAL REGULATIONS ARE TAKEN TO DISPOSE OF SUCH CONTAMINATED STORMWATER. IT SHALL BE THE RESPONSIBILITY OF THE JOB SITE SUPERINTENDENT TO PROPERLY TRAIN ALL PERSONNEL IN THE USE OF THE SPCC PLAN. SANITARY WASTES A MINIMUM OF ONE PORTABLE SANITARY UNIT WILL BE PROVIDED FROM EVERY TEN (10) WORKERS ON THE SITE. ALL SANITARY WASTE WILL BE COMPLIANCE WITH LOCAL AND STATE REGULATIONS. ALL SANITARY WASTE UNITS MULL BE LOCATED IN ONE AREA WHERE THE LIKELHOOD OF HE UNIT CONTRIBUTION TO STORM WATER DISCHARGE SIN PEDIFEMILED. ALL SANITARY WASTE UNITS MUST BE IDENTIFIED ON THE RESULT BOR CONTRIDUTION TO STORM WATER DISCHARGES. THE	<ul> <li>TERMINATION IS SUBMITTED.</li> <li>MEASURE AND RECORD RAINFALL WITHIN DISTURBED AREAS OF THE SITE THAT HAVE NOT MET FINAL STABILIZATION EVERY 24 HOURS EXCEPT ANY NON-WORKING SATURDAY, NON-WORKING SUNDAY AND NON-WORKING FEDERAL HOLDAY. THE DATA COLLECTED FOR THE PURPOSE OF COMPLIANCE WITH THIS PERMIT SHALL BE REPRESENTATIVE I THE MONITORED COLLECTED FOR THE PURPOSE OF COMPLIANCE WITH THIS PERMIT SHALL BE REPRESENTATIVE I THE MONITORED COLLECTED FOR THE PURPOSE OF COMPLIANCE WITH THIS PERMIT SHALL BE REPRESENTATIVE I THE MONITORED COLLECTED FOR THE PURPOSE OF COMPLIANCE WITH THIS DS INCHES RAINFALL OR GREAT (UNLESS SUCH STORM ENDS AT THE REGION.</li> <li>CERTIFIED PERSONNEL (PROVIDED BY THE PRIMARY PERMITTEE) SHALL INSPECT THE FOLLOWING AT LEAST ONCE EVE SEVEN (7) CALENDAR DAYS AND WITHIN 24 HOURS OF THE END OF A STORM THAT IS 0.5 INCHES RAINFALL OR GREAT (UNLESS SUCH STORM ENDS ATTER 5:00 PM ON ANY RIDAY OR ON ANY NON-WORKING SATURDAY, NON-WORKING SUNDAY OR ANY NON-WORKING FOREAL HOLDAY IN WHICH CASE THE INSPECTION SHALL BE COMPLETED BY THE OF THE NEXT BUSINESS DAY AND/OR WORKING DAY, WHICHEVER OCCURS FIRST: (A) DISTURBED AREAS OF THE RIM PERMITTEE'S CONSTRUCTION SITE; (B) AREAS USED BY THE PRIMARY PERMITTEE SORAGE OF MATERIALS THAT THEY OPENATINE CONSTRUCTION SITE; (B) CAREAS USED BY THE PRIMARY PERMITTEE SORAGE OF MATERIALS THAT THEY OPENATINE CORRECTLY. WHERE DISCHARGE LOCATIONS OR POINTS ARE ACCESSIBLE, THEY SHALL BE INSPECTED TO ASCERTAIN WHETHER EROSION CONTROL MEASURES ARE EFFECTIVE IN PREVENTING SIGNIFICANT IMPACTS TO RECE WATER(S), FOR AREAS OF A SITE THAT THAVE UNDERGONE FINAL STABILIZATION OR STABLISHED COP OF ANNUAL VEGETATION AND A SEEDING OF TARGET PERENNIALS APPROPRIATE FOR THE REGION, THE PERMITTEE HAT THEY WITH PART IV.D-A.A.(4). THESE INSPECTIONS MUST BE CONDUCE INTING ANTERGY. THEY AND AND SEDING OF TARGET PERENNIALS APPROPRIATE FOR THA REGION. THESE AREAS SHALL BE INSPECTATION AND A SEEDING OF TRANGET PERENNIALS APPROPRIATE FOR THE REGION. THESE AREAS SHALL BE INSPECTED T</li></ul>
POSTED AT THE JOBSITE AND THE CONTRACTOR WILL BE RESPONSIBLE FOR SEEING THAT THESE PROCEDURES ARE FOLLOWED. ALL HAZARDOU'S WASTE MATERIALS WILL BE DISPOSED OF IN THE MANNER SPECIFIED BY LOCAL, STATE, AND/OR FEDERAL REGULATIONS AND BY THE MANUFACTURER OF SUCH PRODUCTS. THE JOBSITE SUPERINTENDENT, WHO WILL ALSO BE RESPONSIBLE FOR SEEING THAT THESE PRACTICES ARE FOLLOWED, WILL INSTRUCT SITE PERSONNEL IN THESE PRACTICES. MATERIAL SAFETY DATA SHEETS IMDSS'S TORE ACH SUBSTANCE WITH HAZARDOU'S PROPERTIES THAT IS USED ON THE JOBSITE WILL BE OBTAINED AND USED FOR THE RROPER MANAGEMENT OF POTENTIAL WASTES THAT IS USED ON THE JOBSITE WILL BE OBTAINED AND USED FOR THE RROPER MANAGEMENT OF POTENTIAL WASTES THAT IS USED ON THE JOBSITE WILL BE OBTAINED AND USED FOR THE RROPER MANAGEMENT OF POTENTIAL WASTES THAT MAY RESULT FROM THESE PRODUCTS. AN MSDS WILL BE MAINTAINED IN THE INMEDIATE AREA WHERE SUCH PRODUCT IS TORED AND/OR USED AND ANOTHER COPY OF EACH MSDS WILL BE MAINTAINED IN THE ISMEDIATE AREA WHERE SUCH PRODUCT ISTORED AND/OR USED AND ANOTHER COPY OF EACH MSDS WILL BE AND AND THE SPCOFFILE AT THE JOB SITE CONSTRUCTION THE USE OF MADS SHEETS AND THE SPECIFIC INFORMATION IN THE SUBSTANCE WITH HAZARDOU'S PROPERTIES WILL BE LADINED POTENTIAL AND THE USE OF MOSD'S HEETS AND THE SPECIFIC INFORMATION IN THE SUBSTANCE WITH HAZARDOU'S PROPERTIES WILL BE LADINED AND THENDE ON THE USE OF THE SPECIFIC INFORMATION IN THE SPECIFIC INTO ANTERING INFORMATION IN THE SPECIFIC INFORMATION IN THE SPECIFIC INFORMATION IN THE SPECIFIC INFORMATION INTO INFORMATION IN THE SPECIFIC INFORMATION INTO INFORMATION INFORMATION IN	<ul> <li>TERMINATION IS SUBMITTED.</li> <li>MEASURE AND RECORD RAINFALL WITHIN DISTURBED AREAS OF THE SITE THAT HAVE NOT MET FINAL STABILIZATION EVERY 24 HOURS EXCEPT ANY NON-WORKING SATURDAY, NON-WORKING SUNDAY AND NON-WORKING FEDERAL HOUDAY. THE DATA COLLECTED FOR THE PURPOSE OF COMPLIANCE WITH THIS PERMIT SHALL BE REPRESENTATIVE I THE MONITORED ACTIVITY. MEASUREMENT OF RAINFALL MAY BE SUSPENDED IN FALL AREAS OF THE SITE HAVE UNDEF INAL STABILIZATION OR ESTABLISHED A COR OF ANINVAL VEGETATION AND A SEEDIRG OF TARGET PERENNIALS APPROPRIATE FOR THE REGION.</li> <li>CERTIFIED PERSONNEL (PROVIDED BY THE PRIMARY PERMITTEE) SHALL INSPECT THE FOLLOWING AT LEAST ONCE EVE SEVEN (7) CALENDAR DAYS AND WITHIN 24 HOURS OF THE END OF A STORM THAT IS 0.5 INCHES RAINFALL OR GREAT (UNLESS SUCH STORM ENDS AFTER 5:00 PM ON ANY RIDAY OR ON ANY NORNING SATURDAY, NON-WORKING SUNDAY OR ANY NON-WORKING FEDERAL HOLIDAY IN WHICH CASE THE INSPECTION SHALL BE COMPUTED BY THE OF THE NEXT BUSINESS DAY AND/OR WORKING DAY, WHICHEVER OCCURS FIRST) (A) DISTURBED AREAS OF THE PRIM PERMITTEE'S CONSTRUCTION STE; (B) AREAS USED BY THE PRIMITEE (SOR STORAGE OF MATERIALS THAT EXPOSED TO PRECIPITATION; AND (C) STRUCTURAL CONTROL MEASURES. EROSION AND SEDIMENT CONTROL MEAS DIDENTIFIED IN THE PLAN APPLICABLE TO THE PRIMARY PERMITTEE (SOR STORAGE OF MATERIALS THAT EXPOSED TO PRECIPITATION; AND (C) STRUCTURAL CONTROL MEASURES. ENDISION AND SEDIMENT CONTROL MEASURES UPPERATING CORRECTLY. WHERE DISCHARGE LOCATIONS OR POINTS ARE ACCESSIBLE, THEY SHALL BE INSPECTED TO CASCERTIAN WHETHER REGOSION CONTROL MEASURES APPROPRIATE FOR THE REGION, THE PRIMATER'S TO RECE WATER(S), FOR AREAS OF A SITE THAT HAVE UNDERGONE FINAL STABILIZATION OR ESTABLISHED CROP OF ANNUAL VEGETATION AND A SEEDIMONE OF TARGET PERENNIALS APPROPRIATE FOR THE REGION. THE PRENNIALS APPROPRIATE FOR THE REGION, THESE AREAS SHALL BE INSPECTED TO RECENTING WATTENS. CERTIFIED PERSONNEL (PROVIDED BY THE PRIMARY PERMITTEE) SHALL INSPECT AT LEAST ONCE PER MONTH DURING TERM OT THE PRAN A</li></ul>
POSTED AT THE JOBSITE AND THE CONTRACTOR WILL BE RESPONSIBLE FOR SEEING THAT THESE PROCEDURES ARE FOLLOWED. ALL HAZARDOUS WASTE MATERIALS WILL BE DISPOSED OF IN THE MANNER SPECIFIED BY LOCAL, STATE, AND/OR FEDERAL REGULATIONS AND BY THE MANUFACTURER OF SUCH PRODUCTS. THE JOBSITE SUPERINTENDENT, WHO WILL ALSO BE RESPONSIBLE FOR SEEING THAT THESE PRACTICES ARE FOLLOWED, WILL INSTRUCT SITE PERSONNEL IN THESE PRACTICES. MATERIAL SAFET DATA SHEETS IMDSS'S FOR EACH SUBSTANCE WITH HAZARDOUS PROPERTIES THAT IS USED ON THE JOBSITE WILL BE OBTAINED AND USED FOR THE PROPER MANAGEMENT OF POTENTIAL WASTES THAT AMY RESULT FROM THESE PRODUCTS. AN MSDS WILL BE POSTED IN THE IMMEDIATE AREA WHERE SUCH PRODUCT IS STORED AND/OR USED AND/ANOTHER POROPY OF EACH MSDS WILL BE MAINTAINE AND SUBSTANCE WITH HAZARDOUS PROPERTIES WILL BE INSTRUCTED ON THE USE OF MSDS SHELTS AND THE SPECIFIC INFORMATION IN THE APPLICABLE MSDS FOR THE PROPER MANAGEMENT OF POTENTIAL WASTES THAT THE ADMOST PROPERTIES WILL BE SPECIFIC INFORMATION IN THE APPLICABLE MSDS FOR THE PROPERTIES WILL BE INSTRUCTED ON THE USE OF MSDS SHELTS AND THE SPECIFIC INFORMATION IN THE APPLICABLE MSDS FOR THE PRODUCT THE SPECIE IS OWNER. PARTICULARY REGARDING SPILLE DANTES AND THE SPECIFIC INFORMATION IN THE SUBSTANCE WITH HAZARDOUS WASTES WILL BE ALLOWED TO COME IN CONTROL THE STORMWATER. IS SUCH CONTACT OCCURS, THE STORMWATER DISCHARGES IN THE PROPER CLEANUP AND HANDLUNG OF SPILLED MATERALS. NO SPILLED HAZARDOUS MATERIALS OR HAZARDOUS WASTES WILL BE ALLOWED TO COME IN CONTROL THIN TSTORMWATER. IS SHALD BETT FAILED HAZARDOUS MATERIALS OR HAZARDOUS WASTES WILL BE CONTAINED ON STIE UNTL APPROPRIATE MEASURE IN COMPLIANCE WITH STATE AND FEDERAL REGULATIONS ARE TAKEN TO DISPOSE OF SUCH CONTAINED FORM EVERY TEN (10) WORKERS ON THE SITE ALL SANITARY WASTE SUPERINTENDENT TO PROPERLY TRAIN ALL PERSONNEL IN THE USE OF THE SPEC PLAN. SANITARY WASTE IN COMPLETE COMPLIANCE WITH UCCAL AND STATE REGULATIONS. ALL SANITARY WASTE WILL BE CLOCATED IN ONE AREA WHERE THE LIKELHOOD OF THE UNIT CONTRI	<ul> <li>TERMINATION IS SUBMITTED.</li> <li>MEASURE AND RECORD RAINFALL WITHIN DISTURBED AREAS OF THE SITE THAT HAVE NOT MET FINAL STABILIZATION EVERY 24 HOURS EXCEPT ANY NON-WORKING SATURDAY, NON-WORKING SUNDAY AND NON-WORKING FEDERAL HOUDAY. THE DATA COLLECTED FOR THE PURPOSE OF COMPLIANCE WITH THIS PERMIT SHALL BE REPRESENTATIVE THE MONITORED ACTIVITY. MEASUREMENT OF RAINFALL MAY BE SUSPENDED IF ALL AREAS OF THE SITE HAVE UNDEF FINAL STABILIZATION OR ESTABLISHED A CROP OF ANINVAL VEGETATION AND A SEEDING OF TARGET PERENNIALS APPROPRIATE FOR THE REGION.</li> <li>CERTIFIED PERSONNEL (PROVIDED BY THE PRIMARY PERMITTEE) SHALL INSPECT THE FOLLOWING AT LEAST ONCE EVE SEVEN (?) CALENDAR DAYS AND WITHIN 24 HOURS OF THE END OF A STORM THAT IS 0.5 INCHES RAINFALL OR GREAT (UNLESS SUCH STORM ENDS AFTER 5:00 PM ON ANY RIDAY OR ON ANY NON-WORKING SATURDAY, NON-WORKING SUNDAY OR ANY NON-WORKING FEDERAL HOLDAY IN WHICH CASE THE INSPECTION SHALL BE COMPLETED BY THE PERMITTEE'S CONSTRUCTION SITE; (8) AREAS USED BY THE PRIMITTEE FOR STORAGE OF MATERIAL OR GREAT EXPOSED TO PRECIPITATION; AND (C) STRUCTURAL CONTROL MEASURES. EROSION AND SEDIMENT CONTROL MEAS IDENTIFIED IN THE PLAN APPLICABLE TO THE PRIMARY PERMITTEE'S SITE SHALL BE COMPLETED BY THE PERMITTEE'S CONSTRUCTION; STIE; (8) AREAGE LOCATIONS OR POINTS REAL ACCESSIBLE. THEY SHALL BE INSPECTED TO ASCERTAIN WHETHER EROSION CONTROL MEASURES ARE EFFECTIVE IN PREVENTING SIGNIFICANT IMPACTS TO RECE WATER(S), FOR AREAS OF A SITE THAT HAVE UNDERGONE FINAL STABILIZATION OR ESTABLISHED CROP OF ANNUAL VEGETATION AND A SEEDING OF TARGET PERENNIALS APPROPRIATE FOR THE REGION, THE PERMITTEE MUST COMPI WITH PART IV.D.A.4.14, THERE INSPECTIONS MUST BE CONDUCTED UNTIL A NOTICE OF TERMINITON IN SUBMITED. WITH PART IV.D.A.4.14), THERE INSPECTION SING THE CONDUCTED UNTIL A NOTICE OF ANNUAL VEGETATION AND A SEEDING OF TARGET PERENNIALS APPROPRIATE FOR THE REGION, THE PERMITTEE OF THE STRUMATION OR STABLISHED CORO OF OA NINUAL VEGETATION AND A SEEDING OF TARGET PERENNIALS APPROPR</li></ul>
POSTED AT THE JOBSITE AND THE CONTRACTOR WILL BE RESPONSIBLE FOR SEEING THAT THESE PROCEDURES ARE FOLLOWED. ALL HAZARDOUS WASTE MATERIALS WILL BE DISPOSED OF IN THE MANNER SPECIFIED BY LOCAL, STATE, AND/OR FEDERAL REGULATIONS AND BY THE MANUPACTURER OF SUCH PRODUCTS. THE JOB SITE SUPERINTENDENT, WHO WILL ALSO BE RESPONSIBLE FOR SEEING THAT THESE PRACTICES ARE FOLLOWED, WILL INSTRUCT SITE PERSONNEL IN THESE PRACTICES. MATERIAL SAFETY DATA SHEETS IMDDS IS FOR EACH SUBSTANCE WITH HAZARDOUS PROPERTIES THAT IS USED ON THE JOBSITE WILL BE OBTAINED AND USED FOR THE PROPER MANAGEMENT OF POTENTIAL WASTES THAT MAY RESULT FROM THESE PRODUCTS. AN MSDS WILL BE FOSTED IN THE IMMEDIATE AREA WHERES SUCH PRODUCT IS STORED AND/OR USED AND ANOTHER COPY OF EACH MADBLE A SUBSTANCE WITH HAZARDOUS PROPERTIES THAT IN LIPS PRACTICED ON THE USE OF MSDS SHEETS AND THE SPECIFIC INFORMATION IN THE SUBSTANCE WITH HAZARDOUS PROPERTIES WILL BE INSTRUCTED ON THE USE OF MSDS SHEETS AND THE SPECIFIC INFORMATION IN THE SUBSTANCE WITH HAZARDOUS PROPERTIES WILL BE INSTRUCTED ON THE USE OF MSDS SHEETS AND THE SPECIFIC INFORMATION IN THE SUBSTANCE WITH HAZARDOUS PROPERTIES WILL BE INSTRUCTED ON THE USE OF MSDS SHEETS AND THE SPECIFIC INFORMATION IN THE SPECIFIC INFORMATION IN THE SPILP REVENTION CONTROL AND COUNTREMEASURES (SPEC) PLAN POUND WITHIN THIS SPECP AND WILL TRAIN ALL PERSONNEL IN THE PROPER CLEANUP AND HAND HAND THE MESSIVENES. IN SUCH CONTACT OCCURS, THE STORMWATER DISCHARGE WILL BE CONTAMINATED ON STE UNTIL APPROPRIATE MEASURE IN COMPLIANCE WITH TATE AND PEDERAL REGULATIONS ARE TAKEN TO DISPOSE OF SUCH CONTAMINATED STORMWATER. IT SHALL BE THE RESPONSIBILTY OF THE JOB SITE SUPERINTENDENT TO PROPERLY TRAIN ALL PERSONNEL IN THE USE OF THE SPEC CLAN. SANITARY WASTE MINIMUM OF ONE PORTABLE SANITARY UNIT WILL BE PROVIDED FROM EVERY TEN (10) WORKERS ON THE SITE. ALL SANITARY WASTE WILL BE COLLECTED FORM THE PORTABLE SANITARY WASTE GUIDANCE WITH NUCH ONE TIME FREWERE DE LIBENTIFIED ON THE SPECENTED SICH ARGE VIES MAULE AND STATE REQULATIONS. ALI	<ul> <li>TERMINATION IS SUBMITTED.</li> <li>MEASURE AND RECORD RAINFALL WITHIN DISTURBED AREAS OF THE SITE THAT HAVE NOT MET FINAL STABILIZATION EVERY 24 HOURS EXCEPT ANY NON-WORKING SATURDAY, NON-WORKING SUNDAY AND NON-WORKING FEDERAL HOUDAY. THE DATA COLLECTED FOR THE PURPOSE OF COMPLIANCE WITH THIS PERMIT SHALL BE REPRESENTATIVE. THE MONITORED ACTIVITY. WEASUREMENT OF RAINFALL MAY BE SUSPENDED IF ALL AREAS OF THE SITE HAVE UNDER FINAL STABILIZATION OR ESTABLISHED A CROP OF ANNUAL VEGETATION AND A SEEDING OF TRAGET PERENNIALS APPROPRIATE FOR THE REGION.</li> <li>CERTIFIED PERSONNEL (PROVIDED BY THE PRIMARY PERMITTEE) SHALL INSPECT THE FOLLOWING AT LEAST ONCE EVE SEVEN (7) CALENDAR DAYS AND WITHIN 24 HOURS OF THE END OF A STORM THAT IS 0.5 INCHES RAINFALL OR GREAT (UNLESS SUCH STORM ENDS AFTER 5:00 PM ON ANY FRIDAY OR ON ANY NON-WORKING STURDAY. NON-WORKING SUNDAY OR ANY NON-WORKING EDERAL HOLIDAY IN WHICH CASE THE INSPECTING SHALL BE COMPLETED BY THE OF THE NEXT BUSINESS DAY AND/OR WORKING DAY, WHICH CASE THE INSPECTING SHALL BE COMPLETED BY THE OPECIPITATION: AND (C) STRUCIVAL CUTARL CONTROL MEASURES: EROSION AND SEDIMENT CONTROL MEAS INDRAY OR ANY NON-WORKING EDAY. WHICH CASE THE INSPECTION SHALL BE COMPLETED BY THE OPECIPITATION: AND (C) STRUCIVAL CUTARL CONTROL MEASURES: REGISION AND SEDIMENT CONTROL MEAS IDENTIFIED IN THE PLAN APPLICABLE TO THE PRIMARY PERMITTEE'S STRE SHALL BE OSBERVED TO ENSURE THAT THEY OPECATING CORRECTLY. WHERE DISCLARGE LOCATIONS OR POINTS ARE ACCESSIBLE, THEY SHALL BE INSPECTED TO ASCERTAIN WHETHER BROSION CONTROL MEASURES ARE EFFECTIVE IN PREVENTING SIGNIFICANT IMPACTS TO RECC WATERKI, FOR AREAS OF A SITE THAT HAVE UNDERGONE FINAL STABLISETION OR ESTABLISHED COND OF ANNUAL VEGETATION AND A SEEDING OF TARGET PERENNIALS APPROPRIATE FOR THE REGION, THE SERNES ON THE SERNING LIPROVIDED BY THE PRIMARY PERMITTEE SITE SHALL INSPECTED TO CONTROL MEASURES ON AND SIGNIFICANT IMPACTS TO RECEIVE ON THE PRIMARY PERMITTES SHALL INSPECTED TO RECEIVE ON AND SIGNIFICANT AND A SEEDING</li></ul>
POSTED AT THE JOBSITE AND THE CONTRACTOR WILL BE RESPONSIBLE FOR SEEING THAT THESE PROCEDURES ARE FOLLOWED. ALL HAZARDOUS WASTE MATERIALS WILL BE DISPOSED OF IN THE MANNER SPECIFIED BY LOCAL, STATE, AND/OR FEDERAL REGULATIONS AND BY THE MANUFACTURER OF SUCH PRODUCTS. THE JOB SITE SUPERINTENDENT, WHO WILL ALSO BE RESPONSIBLE FOR SEEING THAT. THESE PRACTICES ARE FOLLOWED, WILL INSTRUCT SITE PERSONNEL IN THESE PRACTICES. MATERIAL SAFETY DATS AFTERIS (MSDS): FOR EACH SUBSTANCE WITH HAZARDOUS PROPERTIES THAT IS USED ON THE JOBSITE WILL BE OBTAINED AND USED FOR THE PROPER MANAGEMENT OF POTENTIAL WASTES THAT MAY RESULT FROM THESE PRODUCTS. AN MSDS WILL BE POSTED IN THE IMMEDIATE AREA WHERES SUCH PRODUCT IS STORED AND/OR USED AND ANOTHER (COPY OF EACH MISSING WILL BE INSTRUCTED ON THE USE OF MSDS SHEETS AND THE SPECIFIC INFORMATION IN THE SUBSTANCE WITH HAZARDOUS PROPERTIES USING. PARTICULARLY REGARDING SPILL CONTROL TECHNIQUES. THE CONTACTOR WILL IMPLEMENT THE SPILL PREVENTION CONTROL AND COUNTREMEASURES, IF SUCH CONTACT OCCURS, THE STORMWATER DISCHARGE WILL BE INSTRUCTED ON THE USE OF MSDS SHEETS AND THE SPECIFIC INFORMATION IN THE SPECIFIC INFORMATION BUT THE REPORER CLEANUP AND HANDLING OF SPILLED MATERIALS. NO SPILLE DHAZARDOUS WASTEN WILL BE CONTROL HE/SHE IS USING, PARTICULARLY REGARDING SPILL CONTROL TECHNIQUES. THE CONTACTOR WILL BE CONTAINED ON STE UNITL APPROPRIATE MEASURE IN COMPLIANCE WITH SATE AND FEDERAL REGULATIONS ARE TAKEN TO DISPOSE OF SUCH CONTAINATED STORMWATER. IT SHALL BE THE RESPONSIBILITY OF THE JOB SITE SUPERINTENDENT TO PROPERLY TRAIN ALL PERSONNEL IN THE PROVIDED FROM EVERY TEN (10) WORKERS ON THE SITE. ALL SANITARY WASTE WILL BE COLLECTED FORM THE PORTABLE SANITARY UNIT WILL BE PROVIDED FROM EVERY TEN (10) WORKERS ON THE SITE. ALL SANITARY WASTE WILL BE COLLECTED FORM THE PORTABLE SANITARY UNIT WILL BE PROVIDED FROM EVERY TEN (10) WORKERS ON THE SITE. ALL SANITARY WASTE WILL BE COLLECTED FORM THE PORTABLE SANITARY UNIT WILL BE PROVIDED FROM EVERY TEN (10) WORKERS ON THE SITE. ALL SANITARY W	<ul> <li>TERMINATION IS SUBMITTED.</li> <li>2. MEASURE AND RECORD RAINFALL WITHIN DISTURBED AREAS OF THE SITE THAT HAVE NOT MET FINAL STABILIZATION EVERY 24 HOURS EXCEPT ANY NON-WORKING SATURDAY, NON-WORKING SUNDAY AND NON-WORKING FEDERAL HOURDAY. THE DATA COLLECTED FOR THE PURPOSE OF COMPLIANCE WITH THIS PERMIT SHALL BE REPRESENTATURE I THE MONITORED ACTIVITY. MEASUREMENT OF RAINFALL MAY BE SUSPENDED IF ALL AREAS OF THE SITE THAY I HE MONITORED ACTIVITY. MEASUREMENT OF RAINFALL MAY BE SUSPENDED IF ALL AREAS OF THE SITE THAY I THE MONITORED ACTIVITY. MEASUREMENT OF RAINFALL MAY BE SUSPENDED IF ALL AREAS OF THE SITE AND WITHIN 24 HOURS OF THE END OF A STORM THAT IS SO INCHES RAINFALL OR GREAT (UNLESS SUCH STORM ENDS ATTER 5:00 PM ON ANY FRIDAY OR ON ANY NON-WORKING SATURDAY, NON-WORKING SUNDAY OR ANY NON-WORKING FEDERAL HOURAY IN WHICH CASE THE INSPECTION IS SATURDAY, NON-WORKING SUNDAY OR ANY NON-WORKING FEDERAL HOURAY IN WHICH CASE THE INSPECTION SHALL BE COMPLETED BY THE OF THE NEXT BUSINESS DAY AND/OF WORKING DAY, WHICHVERY OCCURS PROSING ANL BE COMPLETED BY THE PERMITTEE'S CONSTRUCTION SITE; (8) AREAS USED BY THE PRIMARY PERMITTEE FOR STORAGE OF MATERIALS THAT T EXPOSED TO PRECIFICATION; SITE, 10 AND (S) STRUCTURAL CONTROL MEASURES. EXCESSIBLE, THEY SHALL BE INSPECTED TO ASCERTAIN WHETHER REOSION CONTROL MEASURES. ACCESSIBLE, THEY SHALL BE INSPECTED TO ASCERTAIN WHETHER REOSION CONTROL MEASURES ARE EFFECTION REASURES. ENCIDENCE OR OF ANNUAL VEGETATION AND A SEEDING OF TARGET PERMINATION HASS ISTEL SHALL BE INSPECTED TO ASCERTAIN WHETHER REOSION CONTROL MEASURES ARE EFFECTION IN REVENTING SUBJICANT IMPARCYS TO RECO WATERIS, FOR AREAS OF A SIN SUPPECTIONS THE ACCESSIBLE, THEY SHALL BE INSPECTED TO ASCERTAIN WHETHER REOSION CONTROL MEASURES ARE EFFECTION OR RESTABLED ROPO OF ANNUAL VEGETATION AND A SEEDING OF TARGET PERMINATION HASS ISTELL BE INSPECTION OR RESTABLES OF THE SITE THAT HUNDERGONE, FINAL STABILZTON OR ESTABLES AD OTHER STABLES AND AND THE MARCY OF THE REGION.</li> <li>4. CERTIFIED PERS</li></ul>
POSTED AT THE JOBSITE AND THE CONTRACTOR WILL BE RESPONSIBLE FOR SEEING THAT THESE PROCEDURES ARE FOLLOWED. ALL HAZARDOUS WASTE MATERIALS WILL BE DISPOSED OF IN THE MANNER SPECIFIED BY LOCAL, STATE, AND/OR FEDERAL REGULATIONS AND BY THE MANUPACTURER OF SUCH PRODUCTS. THE JOB SITE SUPERINTENDENT, WHO WILL ALSO BE RESPONSIBLE FOR SEEING THAT THESE PRACTICES ARE FOLLOWED, WILL INSTRUCT SITE PERSONNEL IN THESE PRACTICES. MATERIAL SAFETY DATS AHEETS (MDSS) FOR EACH SUBSTANCE WITH HAZARDOUS PROPERTIES THAT IS USED ON THE JOBSITE WILL BE OBTIANDE AND USED FOR THE PROPER MANAGEMENT OF POTENTIAL WASTES THAT MAY RESULT FROM THESE PRODUCTS. AN MSDS WILL BE OBSTED IN THE IMMEDIATE AREA WHERE SUCH PRODUCT IS STORED AND/OR USED AND ANOTHER COPY OF EACH MOUSE USESTANCE WITH HAZARDOUS PROPERTIES WILL BE INSTRUCTION TRAILER OFFICE. EACH EMPLOYEE WHO MUST HANDLE A SUBSTANCE WITH HAZARDOUS PROPERTIES WILL BE INSTRUCTED ON THE USE OF MISDS WHETS AND THE SPECIFIC INFORMATION IN THE SAPPLICABLE MSDS FOR THE PRODUCT HESSNE IS USIG. PARTICULARLY REGARDING SPILED AND THE SPICIE CHANDWASTEN AND WILL TRAIN ALL PERSONNEL IN THE PROPER CLEANUP AND HANDLING OF SPILED MATERIALS. NO SPILED HAZARDOUS WASTEN INTE BOSCHARGE WILL BE ONTAINED ON STE UNIT. APPROVENT THE MASURES (SPCC) PLAN FOUND WITHIN THIS SPC.P AND WILL TRAIN ALL PERSONNEL IN THE PROPER CLEANUP AND HANDLING OF SPILED MATERIALS. NO SPILED HAZARDOUS WASTES OR HAZARDOUS WASTES WILL BE ALLOWED TO COME IN CONTANITATE MEASURE. IN COMPLIANCE WITH SATE AND FEDERAL REGULATIONS ARE TAKEN TO DISPOSE OF SUCH CONTAMINATES STORMWATER. TS HALL BE THE RESPONSIBILITY OF THE JOB SITE UPRINTENDENT TO PROPERTY TRAIN ALL PERSONNEL IN THE USE OF THE SUCH ASGRES. IF SUCH CONTACT OCCURS, THE STORMWATER TO DISPOSE OF SUCH CONTAMINATES STORMWATER. TS HALL BE THE RESPONSIBILITY OF THE JOB SITE UPRINTENDENT TO PROPERTY TRAIN ALL PERSONNEL IN THE VERSONNEL IN THE VERSON CONTROL PLAN. SANITARY WASTES ANITARY WASTE ANITARY WASTE UNITS WILL BE LOCATED IN ONE AREA WHERE THE LIKELHOOD OF THE UNIT CONTRIBUTION TO	<ul> <li>TERMINATION IS SUBMITTED.</li> <li>2. MEASURE AND RECORD RAINFALL WITHIN DISTURBED AREAS OF THE SITE THAT HAVE NOT MET FINAL STABILZATION EVERY 24 HOURS EXCEPT ANY NON-WORKING SATURDAY, NON-WORKING SUNDAY AND NON-WORKING FEDERAL HOURAY, THE DATA COLLECTED FOR THE PURPOSE OF COMPLIANCE WITH THIS PERMIT SHALL BE REPRESENTATURE. THE MONITORED ACTIVITY, MEASUREMENT OF RAINFALL MAY BE SUSPENDED IF ALL AREAS OF THE SITE HAVE UNDER FINAL STABILIZATION OR ESTABLISHED A CROP OF ANNUAL VEGETATION AND A SEEDING OF TARGET PERENNIALS APPROPRIATE FOR THE REGION.</li> <li>3. CERTIFIED PERSONNEL (PROVIDED BY THE PRIMARY PERMITTEE) SHALL INSPECT THE FOLLOWING AT LEAST ONCE EVE SEVEN (7) CALENDAR DAYS AND WITHIN 24 HOURS OF THE END OF A STORM THAT IS OS INCHES RAINFALL OR GREAT (UNLESS SUCH STORM ENDS ATTER 5:00 PM ON ANY FRIDAY OR ON ANY NON-WORKING SAILCHES AND, WORKING SATURDAY, NON-WORKING SAILDRAY, NON-WORKING SUNDAY OR ANY NON-WORKING FEDERAL HOURAY IN WHICH CASE THE INSPECTION SHALE BE COMPLETED BY THE OF THE NEXT BUSINESS DAY AND (O) STRUCTURAL CONTROL MEASURES. EXCENSION AND SEDIMENT CONTROL MEAS IDENTIFIES CONSTRUCTION SITE; (B) AREAS USED BY THE PRIMARY PERMITTEE FOR STORAGE OF MATERIALS THAT THEY OPERATING CORECTLY, WHEED ISCHARGE LOCATIONS OF POINTS ARE ACCESSIBLE. THEY SHALL BE INSPECTED TO ASCERTAIN WHETHER REOSION CONTROL MEASURES ARE EFFECTIVE IN PREVENTING SIGNIFICANT IMPACTS TO RECO WATERIS, FOR AREAS OF A SITE THAT HAVE UNDERGONE FINAL STABILIZATION OR ESTABLISHED CROP OF ANNUAL VEGTATION AND A SEEDING OF TARGET PERENNIALS APPROPRIATE FOR THE REGION, THE PREMITTE WUST COMP WITTH PART N. D. 4.4(4). THESE INSPECTIONS MUST BE CONDUCTED UNTIL A NOTICE OF TERMINATION IS SUBMITTED. 4. CERTIFIED PERSONEL (PROVIDED BY THE PRIMARY PERMITTEE) SHALL INSPECT AT LEAST ONCE PER MONTH DURING TERM OF THIS PERMIT LE, UNTIL A NOTICE OF TERMINATION HAS SEEN SUBMITTED) TA SEEDING OF TARGET PERENNIALS APPROPRIATE FOR THE REGION. THESE AREAS SHALL BE INSPECTED TO ASCERTAIN WHETHER EROSION CONTROL MEASURES ARE</li></ul>
POSTED AT THE JOBSITE AND THE CONTRACTOR WILL BE RESPONSIBLE FOR SEEING THAT THESE PROCEDURES ARE FOLLOWED. ALL HAZARDOUS WASTE MATERIALS WILL BE DISPOSED OF IN THE MANNER SPECIFIED BY LOCAL, STATE, AND/OR FEDERAL REGULATIONS AND BY THE MANUFACTURER OF SUCH RPODUCTS. THE JOB SITE SUPERINTENDENT, WHO WILL ALSO BE RESPONSIBLE FOR SEEING THAT THESE PRACTICES ARE FOLLOWED, WILL INSTRUCT SITE PERSONNEL IN THESE PRACTICES. MATERIAL SAFETY DATA SHEETS (MSDSS) FOR EACH SUBSTANCE WITH HAZARDOUS PROPERTIES THAT IS USED ON THE JOBSITE WILL BE OBTAINED AND USED FOR THE PROPER MANAGEMENT OF POTENTIAL WASTES THAT MAY RESULT REOM THESE PRODUCTS. AN MSDS WILL BE MAINTAINED IN THE RESPONDER ARARAMERS SUCH RPODUCT IS STORE DAND/OR USED AND ANOTHES COPY OF EACH MSDS WILL BE MAINTAINED IN THE SECOF FILE AT THE JOB SITE CONSTRUCTION TRALER OFFICE EACH EMPLOYEE WHO MUST HANDLE A SUBSTANCE WITH HAZARDOUS RROPERTES WILL BE INSTRUCTION TRALER OFFICE EACH EMPLOYEE WHO MUST HANDLE A SUBSTANCE WITH HAZARDOUS RROPERTIES WILL BE INSTRUCTION TRALER OFFICE EACH EMPLOYEE WHO MUST HANDLE A SUBSTANCE WITH HAZARDOUS RROPERTS WILL BLE INSTRUCTION TRALER OFFICE EACH EMPLOYEE (INFORMATION IN THE APPLICABLE MSDS FOR THE PRODUCT HESHE IS USING. PARTICULARIY YEGARDING SPILL CONTROL HESPECIAL INFORMATION IN THE SEPPO AND WILL TRAIN ALL PERSONNEL IN THE PROPER CLEANUP AND HANDLING OF SPILLED MATERIALS. NO SPILLED HAZARDOUS MATERIALS OF HAZARDOUS WASTES WILL BE ALLOWED TO COME IN CONTRACT WITH STATEMAS. THE SPECIFIES SPICE TO AND ANOTHER CONTRACT DE ORDITED ON THE USE OF THE SPECIFIES. FE SUCH FORMATER SPILLE ONTATICAL MENT THE SPILL BE ALLOWED TO COME IN CONTRACT WITH STATE AND FEDERAL EQUILATIONS ARE TAKEN TO DISPOSE OF SPILL ONTACT WITH STATE AND FEDERAL EQUILATIONS ARE TAKEN THE SPILL THE PROVIDEL MATTER THAT HALL BE THE RESPONSIBILITY OF THE JOB SITE SUPERINTENDENT TO PROPERLY TRAIN ALL PERSONNEL IN THE USE OF THE SPEC PLAN. SANITARY WASTE MINIMUM OF ONE PORTABLE SANITARY UNTI WILL BE PROVIDED FROM EVERY TEN (II) WORKERS ON THE SITE ALL SANITARY WAST	<ul> <li>TERMINATION IS SUBMITTED.</li> <li>MEASURE AND RECORD RAINFALL WITHIN DISTURBED AREAS OF THE SITE THAT HAVE NOT MET FINAL STABILIZATION EVERY 24 HOURS EXCEPT ANY NON-WORKING SATURDAY, NON-WORKING SUDDAY AND NON-WORKING FEDERAL HOUDAY. THE DATA COLLECTED FOR THE PURPOSE OF COMPLIANCE WITH THIS PERMIT SHALL BE REPRESENTATIVE I THE MONITORED ACTIVITY. MEASUREMENT OF RAINFALL MAY BE SUSPENDED IN ALL AREAS OF THE STEE HAVE UNDER PINAL STABILIZATION OR ESTABLISHED A CROP OF ANNUAL VEGETATION AND A SEEDING OF TARGET PERENNIALS APPROPRIATE FOR THE REGION.</li> <li>CERTIFIED PERSONNEL (PROVIDED BY THE PRIMARY PERMITTED) SHALL INSPECT THE FOLLOWING AT LEAST ONCE EVE SUPERVISION CONTROL THE NEEDIN.</li> <li>CERTIFIED PERSONNEL PROVIDED BY THE PRIMARY PERMITTED SHALL INSPECT THE FOLLOWING AT LEAST ONCE EVE SUDDAY OR ANY NON-WORKING DEPSRH. HOUDAY IN WHICH CASE THE INSPECTION SHALL BE COMPLETED BY THE SUDDAY OR ANY NON-WORKING DEPSRH. HOUDAY IN WHICH CASE THE INSPECTION SHALL BE COMPLETED BY THE OF THE INST BUSINESS DAY AND/OR WORKING DAY, WHICHEVER OCCURS FIRST: (A) DISTURDAY, NON-WORKING STRUCTION STRUCTION STRUCTURAL CONTROL MEASURES. EROSION AND SEDIMENT CONTROL MEAS IDENTIFIED IN THE PLAN APPLICABLE TO THE PRIMARY PERMITTEE'S STE SHALL BE OSBERVED TO ENSURE THAT THEY OPERATING CORRECTLY. WHERE DISCHARGE LOCATIONS OR POINTS ARE ACCESSIBLE, THEY SHALL BE INSPECTED TO ASCERTAIN WHITH PRANT IND CONTROL MEASURES ARE EFFECTIVE IN PREVENTING SIGNIFICANT IMPACTS TO RECO WATERS), FOR AREAS OF A SITE THAT HAVE UNDERGONE FINAL STABILIZATION OR ESTABLED CROP OF ANNUAL VECETATION AND A SEEDING OT CONTROL MEASURES ARE EFFECTIVE IN PREVENTING SIGNIFICANT IMPACTS TO RECE WATERS), FOR AREAS OF A SITE THAT HAVE UNDERGONE FINAL STABILIZATION OR ESTABLED CROP OF OF NUNLAL VECETATION AND A SEEDING TO CONTROL MEASURES ARE EFFECTIVE IN PREVENTING SIGNIFICANT IMPACTS TO REGION. THE PRIMITING AND A SEEDING TO CONTROL PLAN, THE PRIMITED SIGNIFICANT INA PREVENTING SIGNIFICANT IMPACTS TO RECENT WITH PRANT, VIALA, (I), THE</li></ul>
POSTED AT THE JOBSITE AND THE CONTRACTOR WILL BE RESPONSIBLE FOR SEEING THAT THESE PROCEDUES ARE FOLLOWED. ALL HAZARDOUS WASTE MATERIALS WILL BE DISPOSE DO FIN THE MANNER SPECIFIED BY LOCAL, STATE, AND/OR FEDERAL REGULATIONS AND BY THE MANUFACTURER FOS SICH PRODUCTS. THE JOB SITE SUPERINTENDENT, WHO WILL ALSO BE RESPONSIBLE FOR SEEING THAT THESE PRACTICES ARE FOLLOWED, WILL INSTRUCT SITE PRISONNEL IN THESE PRACTICES. BE TO SITE DATA ON THE SITE SHOPS SING LEACH ONE DATA THESE PROLIDED THAT IN LOBGITE WILL BE GRATINAL ASY DATA ON THE SITE SHOPS SING LEACH ONE DATA ON THESE PROLOCIES. SAN DHESE SITUE DATA ON THE SITE AND THE SEPCH THE USED ON THE LOBGITE WILL BE GRATINAL ASY ADDUS PROPERTIES WILL BE INSTRUCTED ON THE USE OF MODS SHELTS AND THESE SPECIFIC INFORMATION IN THE PHILCABLE MAIN TAIL PERSONNEL IN THE SPIL PREVENTION CONTROL AND/OR USED AND ANOTHER ONE OF OF ACH MODS WILL BE MAINTIANDED THE ASYED FOLDUCT HEASTHE BUSING. PARTICIDUR SOFTED CONTROL TECHNIQUES. THE CONTACTOR WILL IMPLEMENT THE SPIL PREVENTION CONTROL AND COUNTERMEASURES (SPEC) PLAN FOUND WITHIN THIS ESPCP AND WILL TRAIN ALL PERSONNEL IN THE PROFER CLEANUP AND HANDLING OF SPILLED MATERIALS IN OS PILLED HAZARDOUS MATERIALS THE CONTACTOR WILL BE CONTINUED ON DIFTUE USING. PARTICIDUR SCHULTER HATTENDIES INCOMPATION TO THE SPECP PLAN. SANITARY WASTES ANITARY WASTES UNITS WILL BE LOCATED NO NEL AREA WHERE THE LIKELHOOD OF THE UNIT CONTRIBUTOR TO STORM WATER DISCHARGE IN COMPARISE SANITARY UNIT WILL BE PROVIDED FROM EVERY TEN (10) WORKERS ON THE SITE ALL SANITARY WASTE WILL BE COLLECTED FORM THE PORTABLE SANITARY WASTE BUSCHARGE IN SUBJES AND THE SITE SHALL DE RESPONSIBILITY OF THE JOB SITE SUPERINTENDENT TO PROPERLY TRAIN ALL PERSONNEL IN THE WEEK BY A LICENSED POTHABLE FACULTY PROVIDER IN COMPACTE CONTINUACE WITH WILL BE PROVIDED FROM EVERY TEN (10) WORKERS ON THE SITE ALL SANITARY WASTE WILL BE COLLECTED FORM THE SITE ANALL PREVENTED BY THE INSTALL THON OF E	<ul> <li>TERMINATION IS SUBMITTED.</li> <li>MEASURE AND RECORD RAINFALL WITHIN DISTURBED AREAS OF THE SITE THAT HAVE NOT MET FINAL STABILIZATION EVERY 24 HOURS EXCEPT ANY NOVMORKING SATURDAY, NON-WORKING SUNDAY AND NON-WORKING FEDERAL HOURDAY. THE DATA COLLECTED FOR THE PURPOSE OF COMPLIANCE WITH THIS PERMIT SHALL BREAPESENTATIVE. THE MONTORED ACTIVITY. MEASUREMENT OF RAINFALL MAY BE SUPENDED FLAL MEAS OF THE SITE OF THE MONTORED ACTIVITY. MEASUREMENT OF RAINFALL MAY BE SUPENDED FLAL MEAS OF THE SITE OF FINAL STABILIZATION OR ESTABLISHED A CROP OF ANNUAL VEGETATION AND A SEEDING OF THE ESTO OF SUPENDE PERSONNEL (PROVIDED BY THE PRIMARY PERMITTEE) SHALL INSPECT THE FOLLOWING AT LEAST ONCE DY SUPENDE ACTIVITY. MEASURE DAYS AND WITHIN 24 HOURS OF THE ISND OF A STORM THAT IS SU INCHES SAINFALL OR GRAT (UNLESS SUCH STORM ENDS AFTER SID PM ON ANY FRIDAY OR ON ANY YOUN-WORKING SATURDAY, NON-WORKING SUNDAY OR ANY NON-WORKING BAY THE SID ONLY THE INSPECT THE INSPECTION SHALL BE COMPLETED BY THE OF THE NEXT BUSINESS DAY AND/OR WORKING DAY, WHICHEVER OCCURS IRRST; (A) DISTUBBENT CONTROL MEASURES DISENTIFICID IN THE DIA APPLICABLE TO THE FINAN PRIMITEE (STORAGE OF MATERIAL STHAT A EXPOSED TO PRECIPICATION AND (C) STRUCTURAL CONTROL MEASURES. EROSION AND SEDIENT CONTROL MEASURES DETERING THE PLAN APPLICABLE TO THE FINANCY PRIMITEE STE SHALL BO DESRIVE TO INSUBLE THAT THAT THAT HAVE UNDERGONE FINAL STABLIZATION OR STABLISHET CONTROL MEASURES DETERING THE RESONON CONTROL MEASURE SARE EFFECTIVE IN FREVENTING SIGNIFICANT IN SECTION ACTIFIED PREVIDENCI DAY AND/OR WORKING DAY, WHICH DAS THE STE SHALL BO SOBREVE TO INSUBLE CONTROL MEASURES DETERING THE RESONON CONTROL MEASURES ARE EFFECTIVE IN PREVENTING SIGNIFICANT INSUES TO AND SEDIES TO A STEED STORED THAT THAT THE AND A SEEDING OF ONTROL MEASURES SEE FFECTIVE IN PREVENTING SIGNIFICANT INSUESTICS TO RECENT WHITHE AND AND AND AND AND AND AND AND AND AND</li></ul>
POSTED AT THE JOBSITE AND THE CONTRACTOR WILL BE RESPONSIBLE FOR SEEING THAT THESE PROCEDUES ARE FOLLOWED. ALL HAZARDOUS WASTE MATERIALS WILL BE DISPOSE DO FIN THE MANNER SPECIFIED BY LOCAL, STATE, AND/OR FEDERAL REGULATIONS AND BY THE MANUFACTURER FOS SEING FOS SEING THAT THESE PRACTICES ARE FOLLOWED. WILL US TRUCT SITE PRISONNEL IN THESE PRACTICES. MATERIAL SAFET DATA SHEETE SINGS'S IF OR CALL SUBSTICK. WITH HAZARDOUS PROPERTIES THAT IS USED ON THE JOBSITE WILL BE OBTAINED AND USED FOR THE ROPER MANAGEMENT OF POTENTIAL WASTES THAT MAY RESULT FROM THESE PRACTICES. MATERIAL SAFET DATA SHEETE SINGS'S IF OR CALL SUBSTICK. WITH HAZARDOUS PROPERTIES THAT MAY RESULT FROM THESE PROCUCTS. MILL BE ROSTEN DATE AREA WHERE SUCH PRODUNDS IF SORE DANDON USED AND MONTHER COPY OF CALL MISDS WILL BE NOSTED THE INMERIA USED SING. PARTICULARLY REGARDING SPILL DANOTHER COPY OF CALL MISDS WILL BE AND THE SINGE'S IF OR THE ROUTE PROPERTIES WILL DE INSTRUCTED ON THE USE OF MISDS SHEETS AND THE SORE PROCUDES. HE CONTACTOR WILL IMPLEMENT THE SINL PROVENTION CONTROL AND COUNTERMESSURES (SPCC) PLAN FOUND WITHIN THIS ESPCP AND WILL TRAIN ALL PERSONNEL IN THE FROPER CLEANUP AND HANDUNG OF SPILLED MATERNALS. NO SPILUED MAXADOUS MATERIALS OR PLANADOUS WASTES WILL BE ALLOWED TO COME IN CONTACTUR WITH TO STARKES. IF SUCH CONTAINCE OCCURE, THE STORMWATER DISCHARGES. IF SUCH CONTAINED ON STEL UNTIL APPROPRIATE MEASURE IN COMPLIANCE WITH STATE AND FEDERAL REGULATIONS KARTS WILL BE CONTAINED ON STEL UNTIL APPROPRIATE MEASURE IN COMPLIANCE WITH STATE AND FEDERAL REGULATIONS WASTES WILL BE CONTAINED ON STEL UNTIL APPROPRIATE MEASURE IN COMPLIANCE WITH STATE AND FEDERAL REGULATIONS ARE TAKEN. TO DISOSO FOR SUCH CONTAINING AND THE STORMWATER DISCHARGES. IF SUCH CONTACT COCURS, THE STORMWATER DISCHARGES WILL BE CONTAINED AND MATER STORMWATER DISCHARGES. SON THE SHALL PERSONNEL IN THE USE OF THE SPCC PLAN. SANTARY WASTE WILL BE COLLECTED FORM THE PORTABLE SANTARY UNITY WILL BE PROVIDED FROM EVERY TEN (10) WORKERS ON THE SITE ALL SANTARY WASTE WILL BE C	<ul> <li>TERMINATION IS SUBMITTED.</li> <li>MEASURE AND RECORD RAINFALL WITHIN DISTURBED AREAS OF THE SITE THAT HAVE NOT MET FINAL STABILIZATION EVERY 24 HOURS EXCEPT ANY NOVMOKING SATURDAY, NON-WORKING SUBMADE JAL MEAS OF THE STREMAT SHALL STABLE REPRESENTATIVE THE MONITORE ACTIVITY. MEASUREMENT OF RAINFALL MAY BE SUBPENDE JAL MEAS OF THE STRE HAVE UNDER FINAL STABILIZATION OR ISTABLISHED A CROP OF ANNUAL VEGETATION AND A SEEDING OF TARGET FRENNALS. APPROPRIATE FOR THE REGION.</li> <li>CERTIFIED PERSONNEL (PROVIDED BY THE PRIMARY PERMITTEE) SHALL INSPECT THE FOLLOWING AT LEAST ONCE DY SUEVI (7) CALENDA DAYS AND WITHIN 24 HOURS OF THE END OF A STORM THAT IS SU INCHES RAINFALL OR GRAT (UNLESS SUCH STORM ENDS AFTER 5:00 PM ON ANY FRIDAY OR ON ANY NON-WORKING SATURDAY, NON-WORKING SUNDAY OR ANY NON-WORKING THE EDBRAH. HOLDAY IN WHICH CASE THE INSPECTION SHALL BE COMPLETED BY THE OF THE NEXT BUSINESS DAY AND/OR WORKING DAY, WHICH CASE THE INSPECTION SHALL BE COMPLETED BY THE OF THE NEXT BUSINESS DAY AND/OR WORKING DAY, WHICH CASE THE INSPECTION SHALL BE COMPLETED BY THE OF THE NEXT BUSINESS DAY AND/OR WORKING DAY, WHICH CASE THE INSPECTION SHALL BE COMPLETED BY THE OF THE NEXT BUSINESS DAY AND/OR WORKING DAY, WHICH CASE THE INSPECTION SHALL BE COMPLETED BY THE PREMETTE'S COMPACTIVITY AND BUSINESS AND SEDIMANCE DOCTORS OF PROVING SATURDAY THE AND THE PREMETTED TO PREMETTE'S CORRECTLY. WHERE BOSTON CONTROL MEASURES ARE EFFECTIVE IN PREVENTING SIGNIFICANT IMPACTS TO RECO WATERS, FOR AREAS OF A SITE THAT THAY EUNDRICOLESS ONE FINAL STREMULTED IN THE AREAS OF A SITE THAT THAY EUNDRICOL THE CONDUCTED UNTIL A NOTICE OF TERMINATION AND A SEEDING OF THAS THE THAY THE UNDREGONE FINAL ALL, HITTER SHALL BUSING CONTROL MUNILAY GETATION AND A SEEDING OF THAS THE THAT THAY UNDREGONE FINAL ALL, THAT AND UNDREGONE FINAL STREMULAY GETATION AND A SEEDING OF ANNULL VEGETATION AND A SEEDING OF TAGET PRENNILLS APPROPRIATE FOR THE REGONNIL THE ANST COMPLET THE REMOSTING AND A SEEDING OF THE SETION ON THE REGON THE REGON THE R</li></ul>

PAINTS/FINISHES/SOLVENTS - ALL PRODUCTS WILL BE STORED IN TIGHTLY SEALED ORIGINAL CONTAINERS WHEN NOT IN USE. EXCESS PRODUCT WILL NOT BE DISCHARGED TO THE STORM WATER COLLECTION SYSTEM. EXCESS PRODUCT, MATERIALS USED WITH THESE PRODUCTS AND PRODUCT CONTAINERS WILL BE DISPOSED OF ACCORDING TO MANUFACTURER'S SPECIFICATIONS AND

WILL INCLUDE COLLECTION IN A SUITABLE CONTAINER AND DISPOSAL AS REQUIRED BY LOCAL AND STATE REGULATIONS.

ALLOWED TO WASH OUT OR DISCHARGE SURPLUS CONCRETE OR DRUM

ED AT RATES THAT DO NOT EXCEED THE MANUFACTURER'S SPECIFICATIONS BLISHMENT OR IN THE GSWCG MANUAL FOR EROSION AND SEDIMENT ALS WILL BE UNDER ROOF IN SEALED CONTAINERS. MATERIALS WILL BE BURIED OR DISPOSED OF ONSITE. ALL SUCH MATERIAL

RSONNEL CLEANUP WILL BE KEPT IN THE MATERIAL STORAGE AREAS. TYPICAL MATERIALS O, BROOMS, DUSTPANS, MAPS, RAGS, GLOVES, GOGGLES, CAT LITTER, SAND, METAL WASTE CONTAINERS. WILL BE REVIEWED AFTER A SPILL AND ADJUSTED AS NECESSARY TO PREVENT ON DISCOVERY. ALL SPILLS WILL BE REPORTED AS REQUIRED BY LOCAL, STATE SHEEN ON SURFACE WATER). THE NATIONAL RESPONSE CENTER (NRC) WILL ONAL CENTER (NRC) WILL BE CONTACTED WITH 24 HOURS AT 1 - 800 - 424 -SURFACE WATER IMPACTS. THE GEORGIA EPD WILL BE CONTACTED WITHIN 24

ATER IMPACTS. THE SPILL WILL BE CLEANED UP AND LOCAL AGENCIES WILL BE

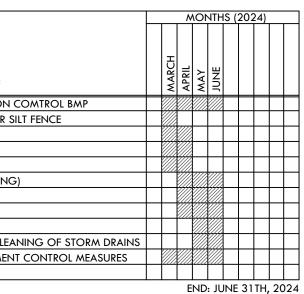
IONAL WHO PREPARED THIS PLAN IF MORE THAN 1320 GALLONS OF OIL IS NT).THE CONTRACTOR WILL NEED A SPILL PREVENTION CONTAINMENT AND PROFESSIONAL.

#### PLETED ONCE CONSTRUCTION ACTIVITY IS COMPLETED. ALL RUNOFF FROM THE

D INLETS AND BE CAPTURED WITHIN THE UNDERGROUND DETENTION SYSTEM. THE SITE FOR POLLUTANT CONTROL.

LS, BUILDING PRODUCTS, CONSTRUCTION WASTES, TRASH, LANDSCAPE GENTS, SANITARY WASTES, AND OTHER MATERIALS IN A LOCATION FREE FROM SHALL PROTECT THESE MATERIALS FROM PRECIPITATION BY COVERING WITH THE DURATION OF THE CONSTRUCTION PERIOD.

UDE: SEDIMENT DISPLACEMENT FROM EARTHWORK AND EROSION, AND EQUIPMENT LEAKAGE / SPILLAGE OF FUEL, OIL, AND FLUIDS FROM SEDIMENT TRAPS AND SILT FENCE WILL REDUCE POLLUTANTS IN ADVERSE IMPACTS ARE EXPECTED DUE TO THE NATURE OF THIS



ACTIVITY HAS TAKEN PLACE AT A PRIMARY PERMITTEE'S SITE, CERTIFIED TEE SHALL INSPECT: (A) ALL AREAS AT THE PRIMARY PERMITTEE'S SITE SED, OR HANDLED FOR SPILLS AND LEAKS FROM VEHICLES AND PERMITTEE'S SITE WHERE VEHICLES ENTER OR EXIT THE SITE FOR ESE INSPECTIONS MUST BE CONDUCTED UNTIL A NOTICE OF

IRBED AREAS OF THE SITE THAT HAVE NOT MET FINAL STABILIZATION ONCE ATURDAY, NON-WORKING SUNDAY AND NON-WORKING FEDERAL OSE OF COMPLIANCE WITH THIS PERMIT SHALL BE REPRESENTATIVE OF RAINFALL MAY BE SUSPENDED IF ALL AREAS OF THE SITE HAVE UNDERGONE OF ANNUAL VEGETATION AND A SEEDING OF TARGET PERENNIALS

ARY PERMITTEE) SHALL INSPECT THE FOLLOWING AT LEAST ONCE EVERY JRS OF THE END OF A STORM THAT IS 0.5 INCHES RAINFALL OR GREATER ANY FRIDAY OR ON ANY NON-WORKING SATURDAY, NON-WORKING IDAY IN WHICH CASE THE INSPECTION SHALL BE COMPLETED BY THE END DAY, WHICHEVER OCCURS FIRST): (A) DISTURBED AREAS OF THE PRIMARY SED BY THE PRIMARY PERMITTEE FOR STORAGE OF MATERIALS THAT ARE RAL CONTROL MEASURES. EROSION AND SEDIMENT CONTROL MEASURES IMARY PERMITTEE'S SITE SHALL BE OBSERVED TO ENSURE THAT THEY ARE CATIONS OR POINTS ARE ACCESSIBLE. THEY SHALL BE INSPECTED TO URES ARE EFFECTIVE IN PREVENTING SIGNIFICANT IMPACTS TO RECEIVING DERGONE FINAL STABILIZATION OR ESTABLISHED CROP OF ANNUAL NIALS APPROPRIATE FOR THE REGION. THE PERMITTEE MUST COMPLY ST BE CONDUCTED UNTIL A NOTICE OF TERMINATION IS SUBMITTED.

ARY PERMITTEE) SHALL INSPECT AT LEAST ONCE PER MONTH DURING THE ERMINATION HAS BEEN SUBMITTED) THE AREAS OF THE SITE THAT HAVE HED A CROP OF ANNUAL VEGETATION AND A SEEDING OF TARGET ESE AREAS SHALL BE INSPECTED FOR EVIDENCE OF, OR THE POTENTIAL STEM AND THE RECEIVING WATER(S). EROSION AND SEDIMENT CONTROL BSERVED TO ENSURE THAT THEY ARE OPERATING CORRECTLY. WHERE SIBLE, THEY SHALL BE INSPECTED TO ASCERTAIN WHETHER EROSION TING SIGNIFICANT IMPACTS TO RECEIVING WATER(S).

THE SITE DESCRIPTION AND THE POLLUTION PREVENTION AND CONTROL ENTATION AND POLLUTION CONTROL PLAN, THE PLAN SHALL BE REVISED LENDAR DAYS FOLLOWING EACH INSPECTION. IMPLEMENTATION OF SUCH CAL BUT IN NO CASE LATER THAN SEVEN (7) CALENDAR DAYS FOLLOWING

THE NAME(S) OF PERSONNEL MAKING EACH INSPECTION, THE DATE(S) OF INITIAL, INTERMEDIATE OR FINAL), MAJOR OBSERVATIONS RELATING TO ENTATION AND POLLUTION CONTROL PLAN, AND ACTION S TAKEN IN ERMIT SHALL BE MADE AND RETAINED AT THE SITE OR BE READILY TION UNTIL THE ENTIRE SITE OR THAT PORTION OF A CONSTRUCTION SITE STABILIZATION AND A NOTICE OF TERMINATION IS SUBMITTED TO EPD. Y END OF THE SECOND BUSINESS DAY AND/OR WORKING DAY AND SHALL PRACTICES THAT HAVE NOT BEEN PROPERLY INSTALLED AND/OR THE REPORT DOES NOT IDENTIFY ANY INCIDENTS, THE INSPECTION THE BEST MANAGEMENT PRACTICES ARE IN COMPLIANCE WITH THE NTROL PLAN. THE REPORT SHALL BE SIGNED IN ACCORDANCE WITH PART

ORDANCE WITH THE PLAN AT LEAST ONCE FOR EACH RAINFALL EVENT THE PERMITEE SHALL SAMPLE AT THE BEGINNING OF ANY STORM AFTER R AND/OR FROM A MONITORED OUTFALL LOCATION WITHIN FORTY-FIVE AMPLING ARE IMPOSSIBLE (AS DEFINED IN THE IS PERMIT), OR ARE BEYOND ALL TAKE SAMPLES AS SOON AS POSSIBLE, BUT IN NO CEASE MORE THAN HE STORM WATER DISCHARGE. THE FOLLOWING QUALIFYING EVENTS:

RGES TO A RECEIVING WATER OR FORM AN OUTFALL, THE FIRST RAIN WITH A STORM WATER DISCHARGE THAT OCCURS DURING NORMAL IT \* (MONDAY THRU FRIDAY, 8:00 AM TO 5:00 PM AND SATURDAY 8:00 AM Y IS BEING CONDUCTED BY THE PRIMARY PERMITTEE) AFTER ALL CLEARING OMPLETED, BUT PRIOR TO COMPLETION OF MASS GRADING OPERATIONS, IN THE DRAINAGE AREA OF THE LOCATION SELECTED AS THE SAMPLING LOCATION: B. IN ADDITION TO (A) ABOVE, FOR EACH AREA OF THE SITE THAT DISCHARGES TO A RECEIVING WATER OR FROM AN OUTFALL, THE FIRST RAIN EVENT THAT REACHES OR EXCEEDS 0.5 INCH WITH A STORM WATER DISCHARGE THAT

OCCURS DURING NORMAL BUSINESS HOURS AS DEFINED IN THIS PERMIT EITHER 90 DAYS AFTER THE FIRST SAMPLING EVENT OR AFTER ALL MASS GRADING OPERATIONS HAVE BEEN COMPLETED BUT PRIOR TO SUBMITTAL OF A NOT, IN THE DRAINAGE AREA OF THE LOCATION SELECTED AS THE SAMPLING LOCATION, WHICHEVER COMES FIRST.

- C. AT THE TIME OF SAMPLING PERFORMED PURSUANT TO (A) AND (B) ABOVE, IF BMPS IN ANY AREA OF THE SITE THAT DISCHARGERS TO A RECEIVING WATER OR FROM AN OUTFALL AREA NOT PROPERLY DESIGNED, INSTALLED AND MAINTAINED, CORRECTIVE ACTION SHALL BE DEFINED AND IMPLEMENTED WITH TOW (2) BUSINESS DAYS, AND TURBIDITY SAMPLES SHALL BE TAKEN FROM DISCHARGES FORM THAT AREA OF THE SITE FOR EACH SUBSEQUENT RAIN EVENT THAT REACHES OF EXCEEDS 0.5 INCH DURRING NORMAL BUSINESS HOURS \* UNTIL THE SELECTED TURBIDITY STANDARD IS ATTAINED, OR UNTIL POST-STORM EVENT INSPECTIONS DETERMINE THAT BMPS ARE PROPERLY DESIGNED, INSTALLED AND
- MAINTAINED. D. WHERE SAMPLING PURSUANT TO (A), (B) OR (C) ABOVE IS REQUIRED BUT NOT POSSIBLE (OR NOT REQUIRED BECAUSE THERE WAS NO DISCHARGE). THE PERMITTEE. IN ACCORDANCE WITH PART IV.D4.A(6). MUST INCLUDE A WRITTEN JUSTIFICATION IN THE INSPECTION REPORT OF WHY SAMPLING WAS NOT PERFORMED. PROVIDING THIS JUSTIFICATION DOES NOT RELIEVE THE PERMITTEE OF A ANY SUBSEQUENT SAMPLING OBLIGATIONS UNDER (A), (B), OR (C) ABOVE; AND E. EXISTING CONSTRUCTION ACTIVITIES, I.E., THOSE THAT ARE OCCURRING ON OR BEFORE THE EFFECTIVE DATE OF THIS
- PERMIT, THAT HAVE MET THE SAMPLING REQUIRED BY (A) ABOVE SHALL SAMPLE IN ACCORDANCE WITH (B). THOSE EXISTING CONSTRUCTION ACTIVITIES THAT HAVE MET THE SAMPLING REQUIRED BY (B) ABOVE SHALL NOT BE REQUIRED TO CONDUCT ADDITIONAL SAMPLING OTHER THAN AS REQUIRED BY (C) ABOVE.

\*NOTE THAT THE PERMITTE MAY CHOOSE TO MEET THE REQUIREMENT OF (A) AND (B) ABOVE BY COLLECTING TURBIDITY SAMPLES FROM ANY RAIN EVENT THAT REACHES OR EXCEEDS 0.5 INCH AND ALLOWS FOR SAMPLING AT ANY TIME OF THE DAY OR WEEK.

#### **REPORTING:**

THE APPLICABLE PERMITTEES ARE REQUIRED TO SUBMIT A SUMMARY OF THE MONITORING RESULTS TO THE EPD AT THE ADDRESS SHOWN IN PART II.C. BY THE FIFTEENTH DAY OF THE MONTH FOLLOWING THE REPORTING PERIOD. REPORTING PERIODS ARE MONTHS DURING WHICH SAMPLES ARE TAKEN IN ACCORDANCE WITH THIS PERMIT. SAMPLING RESULTS SHALL BE IN A CLEARLY LEGIBLE FORMAT. UPON WRITTEN NOTIFICATION, EPD MAY REQUIRE THE APPLICABLE PERMITTEE TO SUBMIT THE SAMPLING RESULTS ON A MORE FREQUENT BASIS. SAMPLING AND ANALYSIS OF ANY STORM WATER DISCHARGE(S) OR THE RECEIVING WATER(S) BEYOND THE MINIMUM FREQUENCY STATED IN THIS PERMIT MUST BE REPORTED IN A SIMILAR MANNER TO THE EPD. THE SAMPLING REPORTS MUST BE SIGNED IN ACCORDANCE WITH PART V.G. SAMPLING REPORTS MUST BE SUBMITTED TO EPD USING THE ELECTRONIC SUBMITTAL SERVICE PROVIDED BY EPD. SAMPLING REPORTS MUST BE SUBMITTED TO EPD UNTIL SUCH TIME AS A NOT IS SUBMITTED IN ACCORDANCE WITH PART VI. ALL SAMPLING REPORTS SHALL INCLUDE THE FOLLOWING INFORMATION:

- A. THE RAINFALL AMOUNT, DATE, EXACT PLACE, AND TIME OF SAMPLING OR MEASUREMENTS; B. THE NAME(S) OF THE CERTIFIED PERSONNEL WHO PERFORMED THE SAMPLING AND MEASUREMENTS;
- C. THE DATE(S) ANALYSES WERE PERFORMED; D. THE TIME(S) ANALYSES WERE INITIATED;
- E. THE NAME(S) OF THE CERTIFIED PERSONNEL WHO PERFORMED THE ANALYSES:
- F. REFERENCES AND WRITTEN PROCEDURES, WHEN AVAILABLE, FOR THE ANALYTICAL TECHNIQUES OR METHODS USED; AND G. THE RESULTS OF SUCH ANALYSES, INCLUDING THE BENCH SHEETS, INSTRUMENT READOUTS, COMPUTER DISKS OR TAPES, ETC., USED TO DETERMINE THESE RESULTS.
- H. RESULTS WHICH EXCEED 1000 NTU SHALL BE REPORTED AS "EXCEEDS 1000 NTU." AND I. CERTIFICATION STATEMENT THAT SAMPLING WAS CONDUCTED AS PER THE PLAN.
- ALL WRITTEN CORRESPONDENCE REQUIRED BY THIS PERMIT SHALL BE SUBMITTED BY RETURN RECEIPT CERTIFIED MAIL (OR SIMILAR SERVICE) TO THE APPROPRIATE DISTRICT OFFICE OF THE EPD ACCORDING TO THE SCHEDULE IN APPENDIX A OF THIS PERMIT. THE PERMITTEE SHALL RETAIN A COPY OF THE PROOF OF SUBMITTAL AT THE CONSTRUCTION SITE OR THE PROOF OF SUBMITTAL SHALL BE READILY AVAILABLE AT A DESIGNATED LOCATION FROM COMMENCEMENT OF CONSTRUCTION UNTIL SUCH TIME AS A NOT IS SUBMITTED IN ACCORDANCE WITH PART VI. IF ELECTRONIC SUBMITTAL IS PROVIDED BY EPD THEN THE WRITTEN CORRESPONDENCE MAY BE SUBMITTED ELECTRONICALLY; IF REQUIRED, A PAPER COPY MUST ALSO BE SUBMITTED BY RETURN RECEIPT CERTIFIED MAIL OR SIMILAR SERVICE.

#### #32 RETENTION OF RECORDS

- THE PRIMARY PERMITTEE SHALL RETAIN THE FOLLOWING RECORDS AT THE CONSTRUCTION SITE OR THE RECORDS SHALL BE READILY AVAILABLE AT THE DESIGNATED ALTERNATE LOCATION FROM COMMENCEMENT OF CONSTRUCTION UNTIL SUCH TIME AS A NOT IS SUBMITTED IN ACCORDANCE WITH PART VI: A. A COPY OF ALL NOTICES OF INTENT SUBMITTED TO EPD;
- B. A COPY OF THE EROSION, SEDIMENTATION AND POLLUTION CONTROL PLAN REQUIRED BY THIS PERMIT; C. THE DESIGN PROFESSIONAL'S REPORT OF THE RESULTS OF THE INSPECTION CONDUCTED IN ACCORDANCE WITH PART IV.A.5. OF THIS PERMIT;
- D. A COPY OF ALL SAMPLING INFORMATION, RESULTS, AND REPORTS REQUIRED BY THIS PERMIT E. A COPY OF ALL INSPECTION REPORTS GENERATED IN ACCORDANCE WITH PART IV.D.4.A OF THIS PERMIT; F. A COPY OF ALL VIOLATION SUMMARIES AND VIOLATION SUMMARY REPORTS GENERATED IN ACCORDANCE WITH PART
- III.D.2. OF THIS PERMIT; AND G. DAILY RAINFALL INFORMATION COLLECTED IN ACCORDANCE WITH PART IV.D.4.A.(2) OF THIS PERMIT.
- COPIES OF ALL NOTICES OF INTENT, NOTICES OF TERMINATION, INSPECTION REPORTS, SAMPLING REPORTS (INCLUDING ALL CALIBRATION AND MAINTENANCE RECORDS AND ALL ORIGINAL STRIP CHART RECORDINGS FOR CONTINUOUS MONITORING INSTRUMENTATION) OR OTHER REPORTS REQUESTED BY THE EPD, EROSION, SEDIMENTATION AND POLLUTION CONTROL PLANS, RECORDS OF ALL DATA USED TO COMPLETE THE NOTICE OF INTENT TO BE COVERED BY THIS PERMIT AND ALL OTHER RECORDS REQUIRED BY THIS PERMIT SHALL BE RETAINED BY THE PERMITTEE WHO EITHER PRODUCED OR USED IT FOR A PERIOD OF AT LEAST THREE YEARS FROM THE DATE THAT THE NOT IS SUBMITTED IN ACCORDANCE WITH PART VI. OF THIS PERMIT. THESE RECORDS MUST BE MAINTAINED AT THE PERMITTEE'S PRIMARY PLACE OF BUSINESS OR AT A DESIGNATED ALTERNATIVE LOCATION ONCE THE CONSTRUCTION ACTIVITY HAS CEASED AT THE PERMITTED SITE. THIS PERIOD MAY BE EXTENDED BY REQUEST OF THE EPD AT ANY TIME UPON WRITTEN NOTIFICATION TO THE PERMITTEE.

#33 STORMWATER SAMPLING

#### SAMPLE ANALYSIS

STORM WATER SAMPLES ARE TO BE ANALYZED IN ACCORDANCE WITH METHODOLOGY AND TEST PROCEDURES ESTABLISHED BY 40 CFR PART 136 AND THE GUIDANCE DOCUMENT TITLED "NPDES STORM WATER SAMPLING GUIDANCE DOCUMENT. EPA 833-B-92-001."

STORM WATER IS TO BE SAMPLED FOR NEPHELOMETRIC TURBIDITY UNITS (NTU) AT THE OUTFALL LOCATION. A DISCHARGE OF STORM WATER RUNOFF FROM DISTURBED AREAS WHERE BEST MANAGEMENT PRACTICES HAVE NOT BEEN PROPERLY DESIGNED. INSTALLED. AND MAINTAINED SHALL CONSTITUTE A SEPARATE VIOLATION FOR EACH DAY ON WHICH SUCH CONDITION RESULTS IN THE TURBIDITY OF THE DISCHARGE EXCEEDING 75, THE VALUE THAT WAS SELECTED FROM APPENDIX B IN PERMIT NO. GAR 1000001. THE NTU IS BASED UPON THE DISTURBED ACREAGE OF 1.8 ACRES FOR THE PROJECT SITE, THE SURFACE WATER DRAINAGE AREA OF <1.0 SQUARE MILES, AND RECEIVING WATER WHICH SUPPORTS WARM WATER FISHERIES.

#### SAMPLE TYPE

ALL SAMPLING SHALL BE COLLECTED BY "GRAB SAMPLES" AND THE ANALYSIS OF THESE SAMPLES MUST BE CONDUCTED IN ACCORDANCE WITH METHODOLOGY AND TEST PROCEDURES ESTABLISHED BY 40 CFR PORT 136 (UNLESS OTHER TEST PROCEDURES HAVE BEEN APPROVED); THE GUIDANCE DOCUMENT TITLED "NPDES STORM WATER SAMPLING GUIDANCE DOCUMENT, EPA 833-B-92-001" AND GUIDANCE DOCUMENTS THAT MAY BE PREPARED BY THE EPD.

PER NPDES PERMIT, GAR 100001, "SAMPLE CONTAINERS SHOULD BE LABELED PRIOR TO COLLECTING THE SAMPLES. SAMPLES SHOULD BE WELL MISEXED BEFORE TRANSFERRING TO A SECONDARY CONTAINER. LARGE MOUTH, WELL-CLEANED AND RINSED GLASS OR PLASTIC JARS SHOULD BE USED FOR COLLECTING SAMPLES. THE JARS SHOULD BE CLEANSED THOROUGHLY TO AVOID CONTAMINATION. MANUAL, AUTOMATIC OR RISING STAGE SAMPLING MAY BE UTILIZED.

#34 SAMPLING POINTS AND NTU REQUIREMENTS

#### APPENDIX B

Nephelometric Turbidity Unity (NTU) TABLES

				COLD	WATER (Trou	t Stream)			
			Si	urface Water	Drainage Ar	ea, Square N	liles		
		0-4.99	5-9.99	10-24.99	25-49.99	50-99.99	100-249.99	250-499.99	500+
	1.00-10	25	50	75	150	300	500	500	500
	10.01-25	25	25	50	75	150	200	500	500
SITE SIZE,	25.01-50	25	25	25	50	75	100	300	500
ACRES	50.01-100	20	25	25	35	59	75	150	300
	100.01+	20	20	25	25	25	50	60	100
			WARM	WATER (SUP	PORTING W	ARM WATER	FISHERIES)		
			S	urface Water	Drainage Ar	ea, Square N	liles		
		0-4.99	5-9.99	10-24.99	25-49.99	50-99.99	100-249.99	250-499.99	500+
		(75)	150	200	400	750	750	750	750
	1.00-10								
	1.00-10 10.01-25	50	100	100	200	300	500	750	750
SITE SIZE,		<u> </u>	100 50	100 100	200 100	300 200	500 300	750 750	750 750
SITE SIZE, ACRES	10.01-25	50							

# 39 & 40 ALTERNATIVE BMP'S

N/A - THERE ARE NO ALTERNATIVE BMP'S ASSOCIATED WITH THIS PROJECT.

# 41 & 42 WETLANDS, STATE WATERS, BUFFERS

FEMA FLOOD INSURANCE RATE MAP NO. 13149C0161D, DATED 04/19/2017 INDICATES THAT THIS PROPERTY IS LOCATED IN ZONE X.

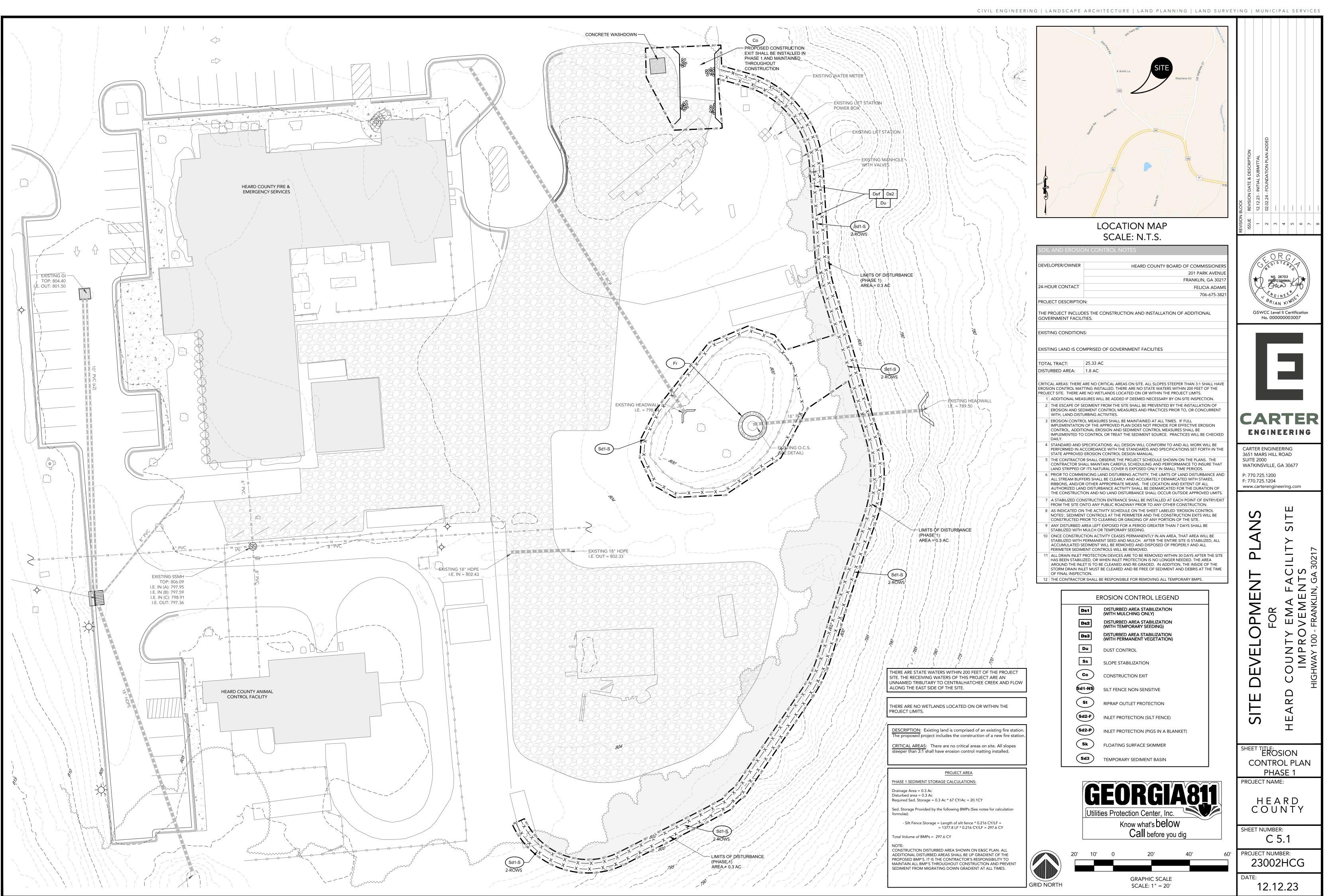
#45 PEAK DISCHARGE FLOW

PEAK DISCHARGE PRIOR TO CONSTRUCTION: CN = 74.9PEAK DISCHARGE AFTER CONSTRUCTION IS COMPLETE: CN = 89.7

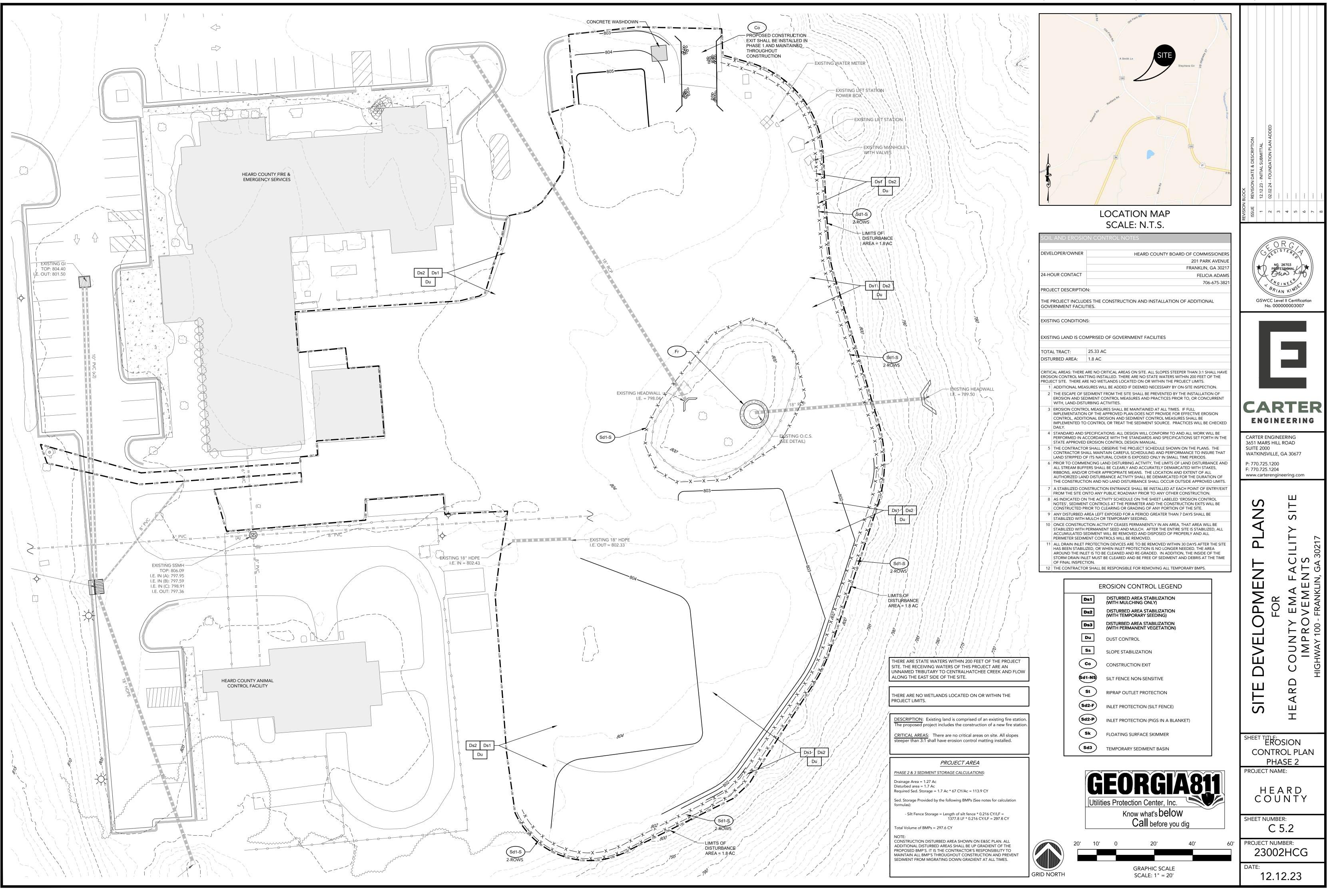
#47 SOILS CHART

SOIL TEXTURE	ERODIBILITY (K)	STRUCTURE	PERMEABILITY (IN/HR)
Sandy loam	0.24	Granular	1.63
Sandy clay loam	0.37	Granular	1.28
	Sandy loam	Sandy loam 0.24	Sandy loam 0.24 Granular

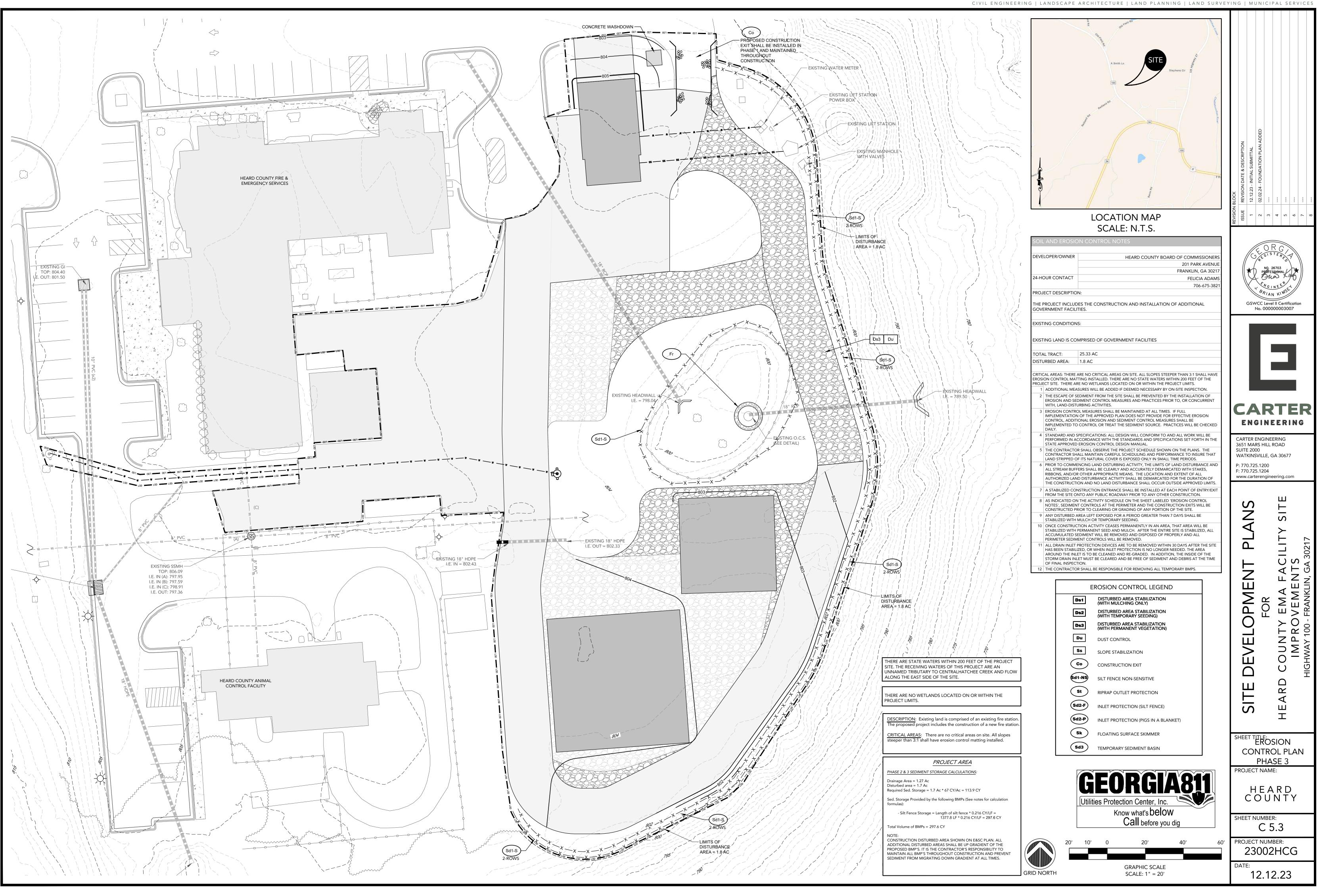
	EROSION, SEDIM	ENTATION & POLLUTION CONTROL PLAN CHECKLIST - STAND ALONE CONSTRUCTION PROJECTS SWCD: WEST GEORGIA SWCD								
Project Name Address City/County	HEARD COUNTY E HIGHWAY 100 HEARD COUNTY	MA FACILITY SITE IMPROVEMENTS BRIAN KIMSEY, P.E BRIAN@CARTERENGINEERING.COM Filled Out By 12.12.23 Date on Plans								
Sheet #	Included	TO BE SHOWN ON ES&PC PLAN								
C 5.0	1	. The applicable Erosion, Sedimentation and Pollution Control Plan Checklist established by the Commission as of January 1 of the year in which the land-disturbing activity was permitted.								
C 5.0 - C 5.3	2	Level II certification number issued by the Commission, signature and seal of the certified design professional								
NA		Limits of disturbance shall be no greater than 50 acres at any one time without prior written authorization from the GAEPD District Office. If GAEPD approves the request to disturb 50 acres or more at any one time, the Plan muat include at least 4 of the BMPs listed in Appendix 1 of this checklist and the GAEPD approval letter. *								
C 5.0 C 5.0		The name and phone number of the 24-hour contact responsible for erosion, sedimentation and pollution controls. Provide the name, address, email address, and phone number of primary permittee.				ADDED				
C 5.0 C 5.0		Note total and disturbed acreages of the project or phase under construction. Provide the GPS location of the construction exit for the site. Give the Latitude and Longitude in decimal degrees.		PTION	LAL	LAN AI				
ALL C 5.0		Initial date of the Plan and the dates of any revisions made to the Plan including the entity who requested the revisions.		DESCRIPTION	SUBMITTAL					
C 5.0	10	Provide visinity men chowing site's relation to surrounding grade. Include designation of specific phase, if persecurv		ø	- INITIAL S	FOUNDA IION PLAN				
C 5.0	11	Identify the project receiving waters and describe all sensitive adjacent areas including streams, lakes, residential areas, wetlands, marshlands, etc. which may be affected.	$\mathbf{x}$	REVISION DATE	23 -	- 74 -				
C 5.0	12	Design professional's certification statement and signature that the site was visited prior to development of the ES&PC Plan as stated on Part IV page 19 of the permit.	N BLOCK		12.12.	02.02.				
C 5.0	13	Design professional's certification statement and signature that the site was visited prior to development of the comprehensive system of BMPs and sampling to meet permit requirements as stated on Part IV page 19 of the permit.	REVISION	ISSUE	-	N M	4	5	۰ ¢	8
C 5.0	14	Clearly note the statement that "The design professional who prepared the ES&PC Plan is to inspect the installation of the initial sediment storage requirements and perimeter control BMPs within 7 days after installation." in accordance with Part IV.A.5 page 25 of the permit. *					_			
C 5.0	15	Clearly note the statement that "Non-exempt activities shall not be conducted within the 25 or 50-foot undisturbed stream buffers as measured from the point of wrested vegetation or within 25-feet of the coastal marshland buffer as measured from the Jurisdictional Determination Line without first acquiring the necessary variances and permits."			ß	O LE GI	R (	C3 CS		
NA C 5.0	-	<ul> <li>Provide a description of any buffer encroachments and indicate whether a buffer variance is required.</li> <li>Clearly note the statement that "Amendments/revisions to the ES&amp;PC Plan which have a significant effect on BMPs with</li> </ul>				NQ.	26703 ESSION	5	2	
C 5.0		a hydraulic component must be certified by the design professional." * . Clearly note the statement that "Waste materials shall not be discharged to waters of the State, except as authorized		N	, L	ENG BRIA	INE	MSE		
C 5.0	19	by a Section 404 permit." * . Clearly note statement that "The escape of sediment from the site shall be prevented by the installation of erosion and		C	SSWC	C Lev	el II C	Certific		
C 5.0	20	sediment control measures and practices prior to land disturbing activities." Clearly note statement that "Erosion control measures will be maintained at all times. If full implementation of the	┢							_
C 5.0	21	approved Plan does not provide for effective erosion control, additional erosion and sediment control measures shall be implemented to control or treat the sediment source." . Clearly note the statement "Any disturbed area left exposed for a period greater than 14 days shall be stabilized								
C 5.0	22	with mulch or temporary seeding." Any construction activity which discharges storm water into an Impaired Stream Segment, or within 1 linear mile								
		upstream of and within the same watershed as, any portion of a Biota Impaired Stream Segment must comply with Part III. C. of the permit. Include the completed Appendix 1 listing all the BMPs that will be used for those areas of the site which discharge to the Impaired Stream Segment. *								
NA	23	If a TMDL Implementation Plan for sediment has been finalized for the Impaired Stream Segment (identified in Item 22 above) at least six months prior to submittal of NOI, the ES&PC Plan must address any site-specific conditions or requirements included in the TMDL Implementation Plan. *				_				
C 5.0	24	. BMPs for concrete washdown of tools, concrete mixer chutes, hoppers and the rear of the vehicles. Washout of the drum at the construction site is prohibited. *			Δ		)7		Ξ	D
C 5.0 C 5.0		<ul> <li>Provide BMPs for the remediation of all petroleum spills and leaks.</li> <li>Description of the measures that will be installed during the construction process to control pollutants in storm water that will occur after construction operations have been completed. *</li> </ul>							N G	
C 5.0 C 5.0		. Description of practices to provide cover for building materials and building products on site. * . Description of the practices that will be used to reduce the pollutants in storm water discharges. *				NGINI S HILL				
C 5.1 - C 5.3	29	Description and chart or timeline of the intended sequence of major activities which disturb soils for the major portions of the site (i.e., initial perimeter and sediment storage BMPs, clearing and grubbing activities, excavation activities, utility activities, temporary and final stabilization).	V	VAT	: 2000 <insv ).725.</insv 	ILLE,	GA 3	0677		
C 5.0 C 5.0		. Provide complete requirements of Inspections and record keeping by the primary permittee. * . Provide complete requirements of Sampling Frequency and Reporting of sampling results. *	E	: 770	.725.		neerir	ng.co	n	
C 5.0		Provide complete details for Retention of Records as per Part IV.F. of the permit. *	Г							
C 5.0 C 5.0		<ul> <li>Description of analytical methods to be used to collect and analyze the samples from each location. *</li> <li>Appendix B rationale for NTU values at all outfall sampling points where applicable. *</li> </ul>		L	$\mathbf{O}$			Ш		
C 5.1 - C 5.3	35	Delineate all sampling locations, perennial and intermittent streams and other water bodies into which storm water is discharged. *		Z	Ż		 (	<u> </u>		
C 5.1 - C 5.3	36	A description of appropriate controls and measures that will be implemented at the construction site including: (1) initial sediment storage requirements and perimeter control BMPs, (2) intermediate grading and drainage BMPs, and (3) final BMPs. For construction sites where there will be no mass grading and the initial perimeter control BMPs,		<			2	≻		
	_	intermediate grading and drainage BMPs, and final BMPs are the same, the Plan may combine all of the BMPs into a single phase. *		Δ			  - 			0217
C 5.1 - C 5.3		Existing and proposed contour lines with contour lines drawn at an interval in accordance with the following.		⊢			(	ر	S	A 3(
C 5.1 - C 5.3	38	Map Scale: 1=100' or Larger Scale		Ż	Ζ		< ا	∢ '		Ū ,
NA	39	Contour Intervals: 0.5 or 1; 1 or 2; 2, 5 or 10 Use of alternative BMPs whose performance has been documented to be equivalent to or superior to conventional		L	Ц		<	⊥ ⊲		ANKLIN
		BMPs as certified by a Design Professional (unless disapproved by GAEPD or the Georgia Soil and Water Conservation Commission). Please refer to the Alternative BMP Guidance Document found at www.gaswcc.georgia.gov.				FOR	-	2	Ы	AN
NA	40	. Use of alternative BMP for application to the Equivalent BMP List. Please refer to Appendix A-2 of the Manual for Erosion & Sediment Control in Georgia 2016 Edition. *				R	L	Ц	$\geq$	- FR
NA	41	. Delineation of the applicable 25-foot or 50-foot undisturbed buffers adjacent to state waters and any additional					) F	≻ _	R O	00
NA	42	buffers required by the Local Issuing Authority. Clearly note and delineate all areas of impact. Delineation of on-site wetlands and all state waters located on and within 200 feet of the project site.			Ш		-	Ζ	⊾ ∑	4Υ 1
HYDRO HYDRO	-	Delineation and acreage of contributing drainage basins on the project site. Provide hydrology study and maps of drainage basins for both the pre- and post-developed conditions. *			> 		(	$\sum_{n=1}^{n}$	2	× ĭ
C 5.0	-	An estimate of the runoff coefficient or peak discharge flow of the site prior to and after construction activities are completed.		Ċ	ב		(	ر		HIGHWAY
C 5.5	46	Storm-drain pipe and weir velocities with appropriate outlet protection to accommodate discharges without erosion. Identify/Delineate all storm water discharge points.						רצ		
C 5.1 - C 5.3	47	Soil series for the project site and their delineation.		- U	$\overline{\mathbf{n}}$		L	Ц		
C 5.1 - C 5.3	48						-	Γ		
C 5.1 - C 5.3	49	Provide a minimum of 67 cubic yards of sediment storage per acre drained using a temporary sediment basin, retrofitted detention pond, and/or excavated inlet sediment traps for each common drainage location. Sediment storage volume must be in place prior to and during all land disturbance activities until final stabilization of the site has	Sł	HEE	ד דוד					
		been achieved. A written justification explaining the decision to use equivalent controls when a sediment basin is not attainable must be included in the Plan for each common drainage location in which a sediment basin is not provided. A written justification as to why 67 cubic yards of storage is not attainable must also be given. Worksheets from the		$\sim$						
		Manual included for structural BMPs and all calculations used by the storage design professional to obtain the required sediment when using equivalent controls. When discharging from sediment basins and impoundments, permittees are							DTI	5
		required to utilize outlet structures that withdraw water from the surface, unless infeasible. If outlet structures that withdraw water from the surface are not feasible, a written justification explaining this decision must be included in the Plan.	P	KOJ	ECT	NAN	1E:			
C 5.1 - C 5.3	50	Sediment Control in Georgia. Use unitorm coding symbols from the Manual, Chapter 6, with legend.		(		E / ) U				
C 5.5	51	Provide detailed drawings for all structural practices. Specifications must, at a minimum, meet the guidelines set forth in the Manual for Erosion and Sediment Control in Georgia.	SI	HEE	T NU	JMBE	ER:			$\dashv$
C 5.5	52	Provide vegetative plan, noting all temporary and permanent vegetative practices. Include species, planting dates and seeding, fertilizer, lime and mulching rates. Vegetative plan shall be site specific for appropriate time of the year that seeding will take place and for the appropriate geographic region of Georgia.	L			C				
* If using this	s checklist for a proje	ect that is less than 1 acre and not part of a common development but within 200 ft of a perennial stream, the * checklist items would be N/A.	P		_		_	_	G	
		Effective January 1, 2023	D.	ATE		2.1	2.	23		



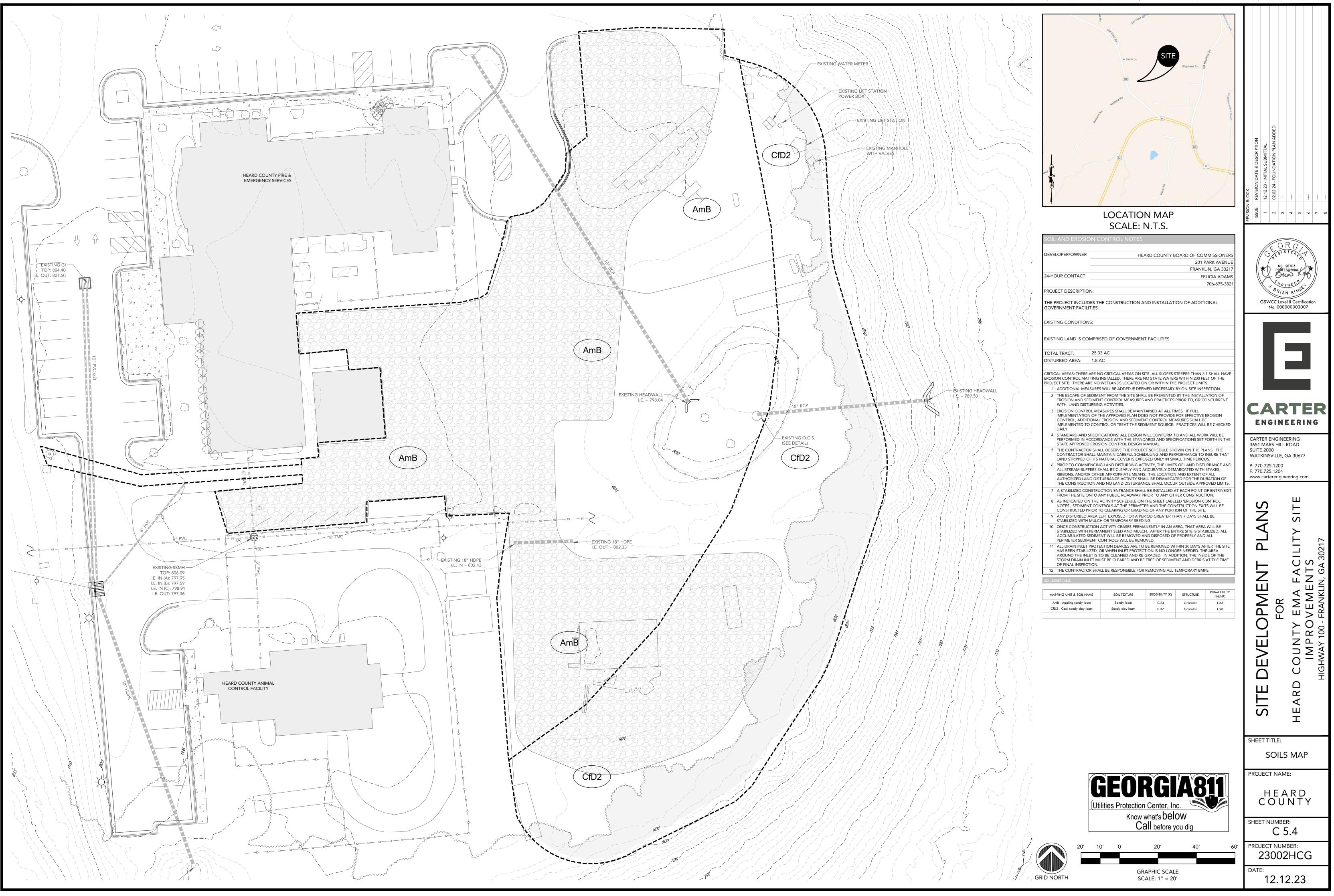
INEER/DESIGNER NOT RESPONSIBLE FOR COST CHANGES DURING PRELIMINARY PHASE. BIDS & QUOTES SHALL BE BASED ON PLAN SETS LABELED "ISSUE FOR BID". BIDS & QUOTES SHALL BE REVISED BASED ON PLANS LABELED "IS

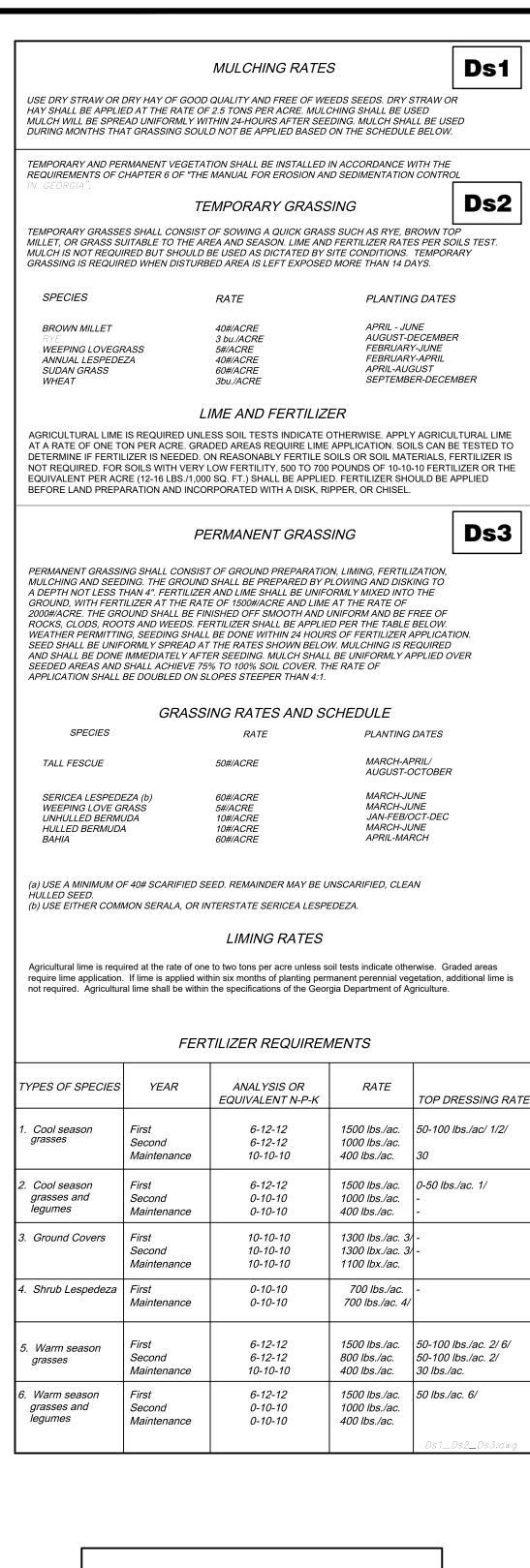




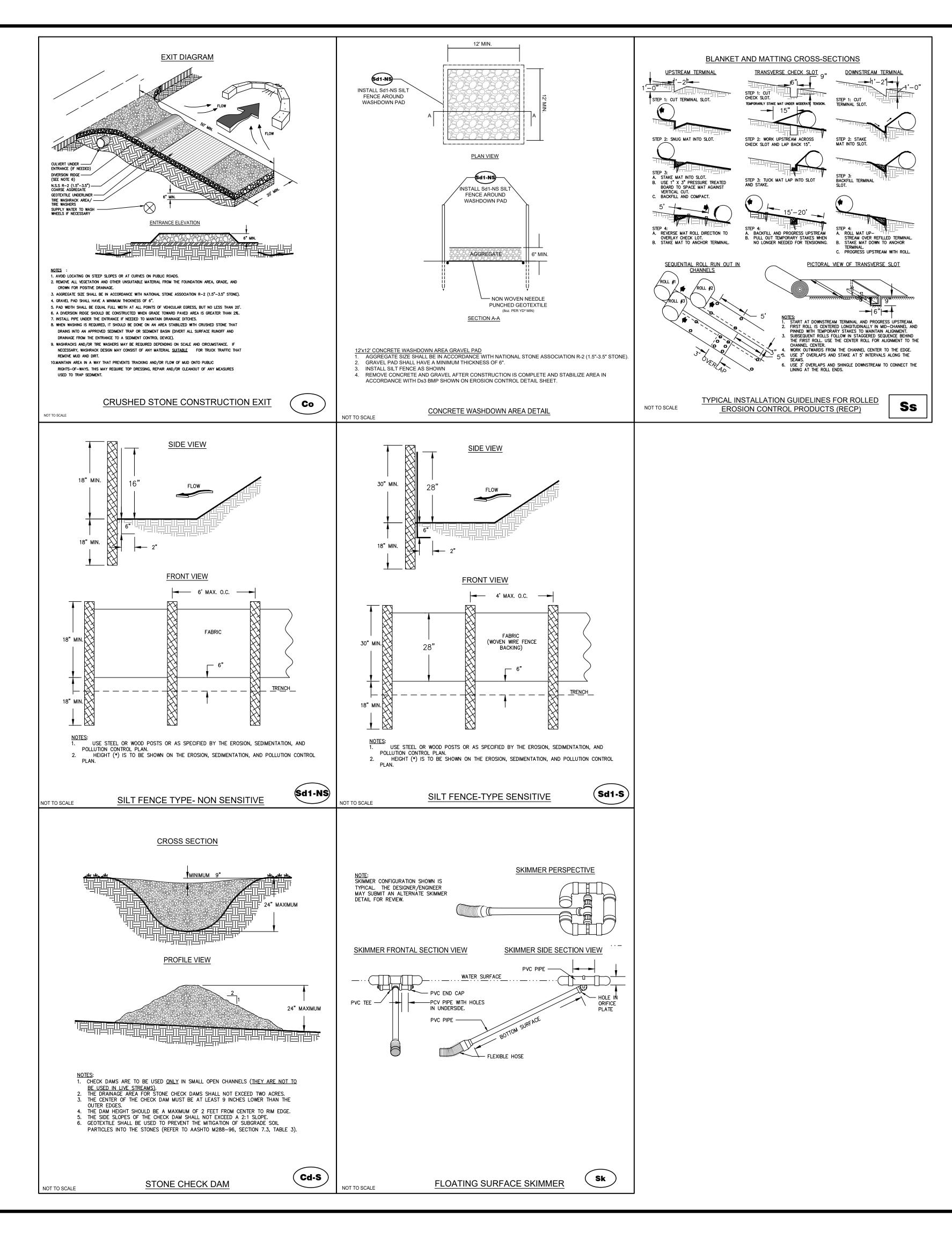






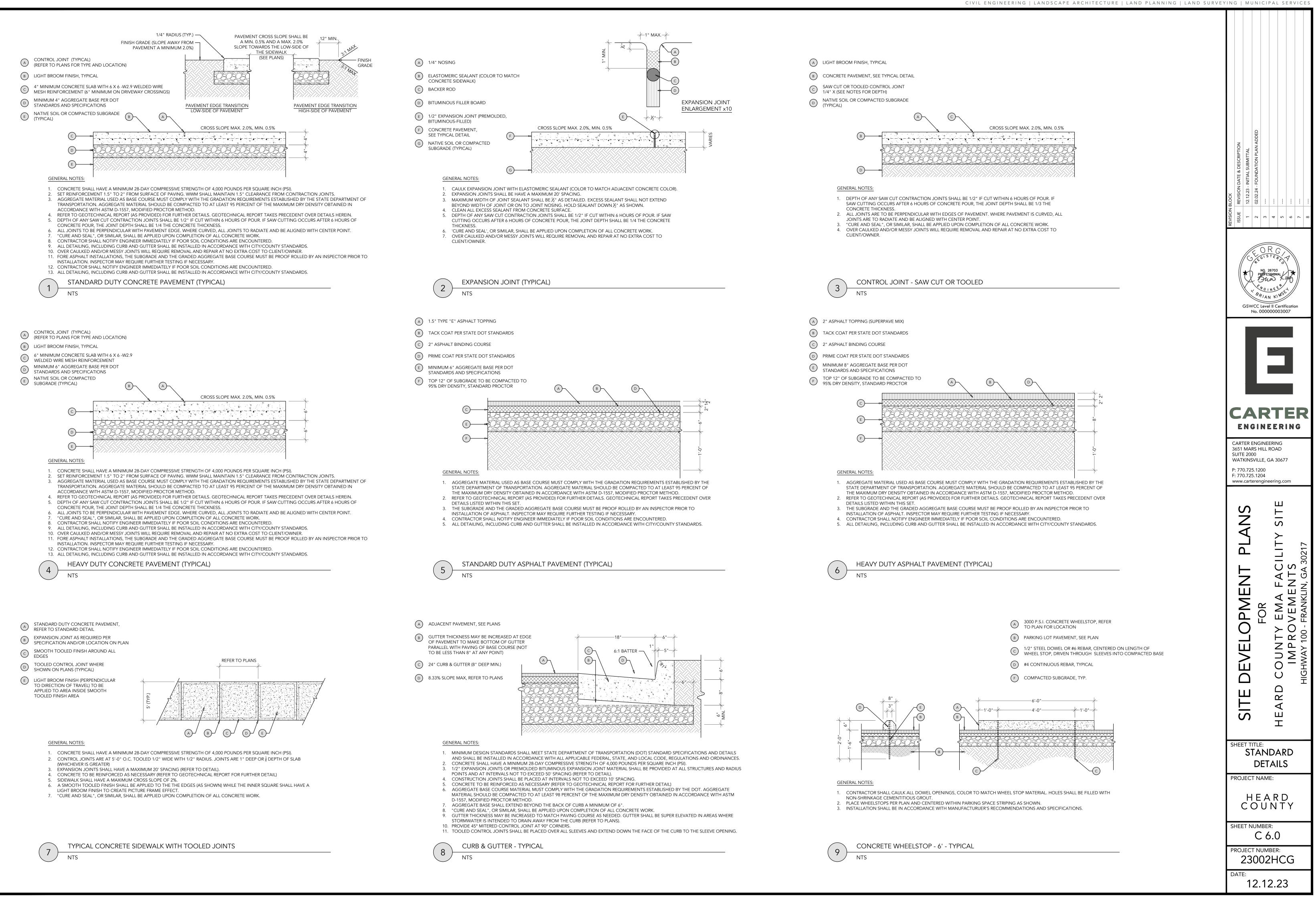


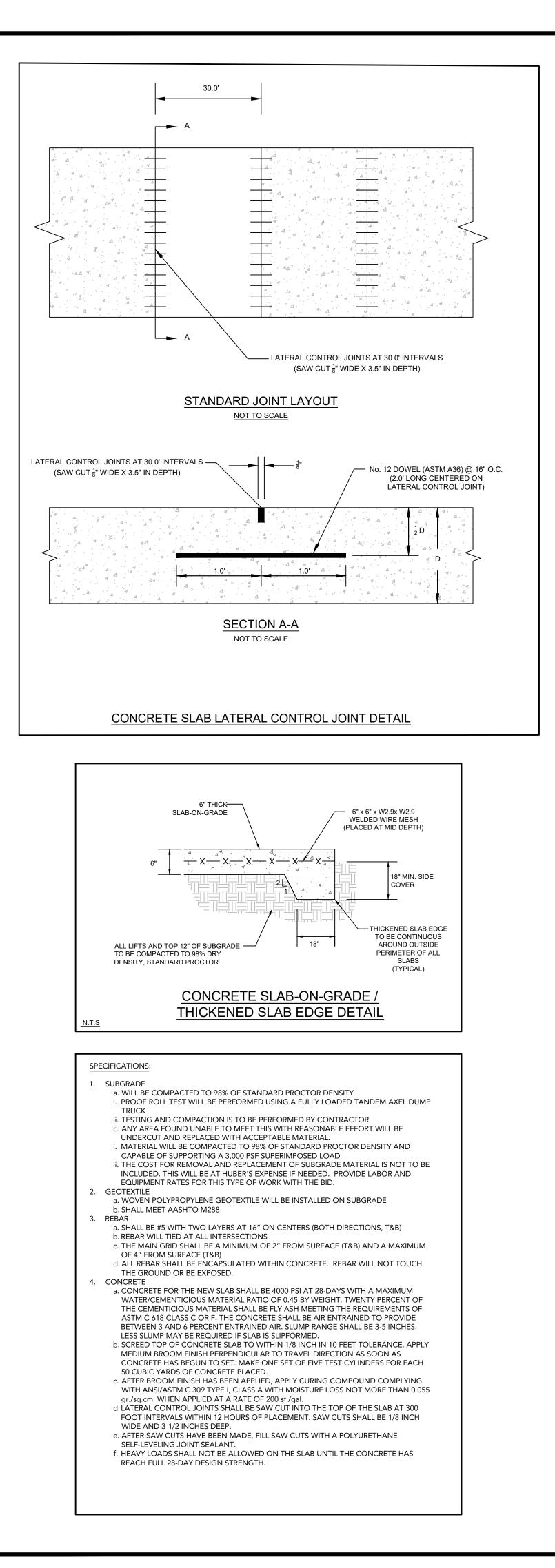


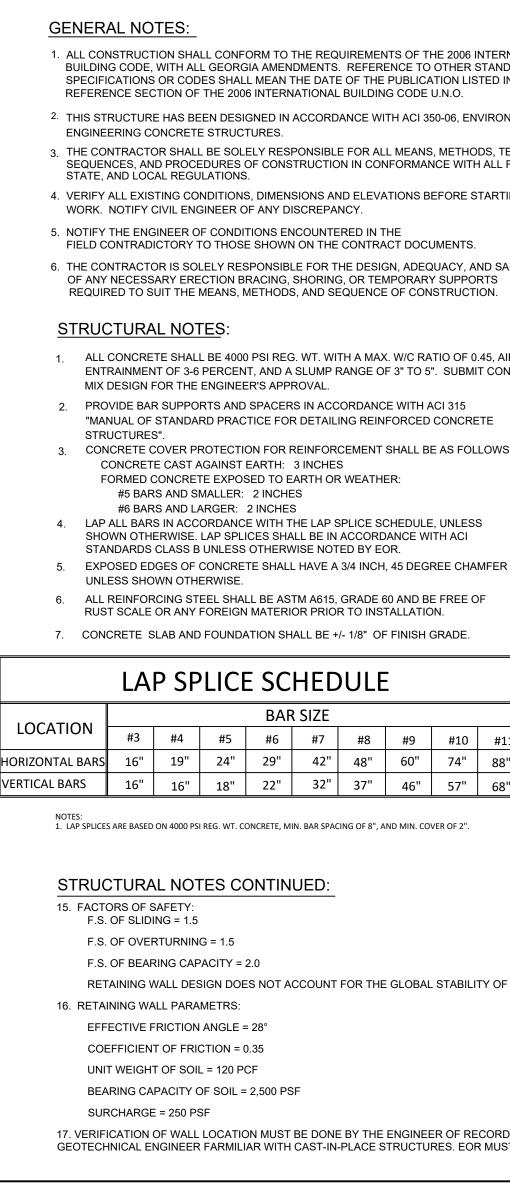


IGINEERING   LANDSCAPE ARCHITECTORE   LAND PLANNING   LAND SURVEY									ES	1	
				Ē							
		NOIT	AL	02.02.24 - FOUNDATION PLAN ADDED							
		REVISION DATE & DESCRIPTION	12.12.23 - INITIAL SUBMITTAL	ATION PI							
		DATE &	INITIAL 9	FOUND							
	LOCK	REVISION	12.12.23 -	02.02.24							
	REVISION BLOCK	ISSUE				4 ro		7	8		
	RE	<u>01</u>									
				0	) R		$\nearrow$				
				A L G	ς ς τ 0. 26	C C	Z I				
			Å	O	G LN	NONAL	116				
		۲ د		$\sim$	-	KIN <sup>S</sup>		on			
			N	lo. 00	0000	0003	)07				
			-								
					D					_ ·	
						E R				ABELED "ISSUE FOR CONSTRUCTION".	
						RING OAD				DR CONST	
	S	UITE	200	0		4 306:	7			"ISSUE FC	
	F:	: 770	).725 ).725 carte	.1204	4	ering.c	om				
										IN PLANS	
		<u>U</u>	$\mathbf{\hat{n}}$			HEARD COUNTY EMA FACILITY SITE				BASED C	
		<	Ī			۲ S				E REVISED	
		ō				É.			/   7	SHALL BI	
		CITE DEVIEI ODNJENIT DI ANIC				CL	S			k auotes	
		Ż	Ζ			БĀ	IMPROVEMENTS		5	D". BIDS 8	
				~		٩	Ш Д			UE FOR BI	
				ЧСЦ	5	<u>2</u> Ш	Ц>		L L L	ELED "ISS	
		(				Υ	R C		- 00	SETS LAB	
						Z N	ЧN		AI	ON PLAN	
		Ú				Ō			> こ ワ	E BASED (	
								Ξ	Ē	S SHALL B	
		H				AR				& QUOTE	
		Ū	<b>೧</b>			Ш Т				ASE. BIDS	
	SF	HEF.	T TI	TLF·						NARY PH	
			Е	RC	)S	IO . DI		<b>\ II</b>	c	engineer/designer not responsible for cost changes during preliminary phase. Bids & Quotes shall be based on plan sets labeled "issue for bid". Bids & Quotes shall be revised based on plans I	
			ECT				_ 1 /	<b>√</b> 1L	.J	es durin	
			н	F	Δ	R [	)			T CHANG	
		C		วัเ	Ĵ	NT	Ϋ́			FOR COS	
	Sł	HEE.	ΤΝ							PONSIBLE	
	DI	י רא	ECT							NOT RESF	
							G			ESIGNER	
	D,	ATE		2 ·	12	2.2	3			GINEER/C	
			14	•	<u>،</u> ۲	-• •				Z U	

CIVIL ENGINEERING | LANDSCAPE ARCHITECTURE | LAND PLANNING | LAND SURVEYING | MUNICIPAL SERVICES







#### 1. ALL CONSTRUCTION SHALL CONFORM TO THE REQUIREMENTS OF THE 2006 INTERNATIONAL BUILDING CODE, WITH ALL GEORGIA AMENDMENTS. REFERENCE TO OTHER STANDARD SPECIFICATIONS OR CODES SHALL MEAN THE DATE OF THE PUBLICATION LISTED IN THE REFERENCE SECTION OF THE 2006 INTERNATIONAL BUILDING CODE U.N.O.

2. THIS STRUCTURE HAS BEEN DESIGNED IN ACCORDANCE WITH ACI 350-06, ENVIRONMENTAL

3 THE CONTRACTOR SHALL BE SOLELY RESPONSIBLE FOR ALL MEANS, METHODS, TECHNIQUES, SEQUENCES, AND PROCEDURES OF CONSTRUCTION IN CONFORMANCE WITH ALL FEDERAL,

4. VERIFY ALL EXISTING CONDITIONS, DIMENSIONS AND ELEVATIONS BEFORE STARTING

5. NOTIFY THE ENGINEER OF CONDITIONS ENCOUNTERED IN THE FIELD CONTRADICTORY TO THOSE SHOWN ON THE CONTRACT DOCUMENTS.

6. THE CONTRACTOR IS SOLELY RESPONSIBLE FOR THE DESIGN, ADEQUACY, AND SAFETY OF ANY NECESSARY ERECTION BRACING, SHORING, OR TEMPORARY SUPPORTS REQUIRED TO SUIT THE MEANS, METHODS, AND SEQUENCE OF CONSTRUCTION.

1. ALL CONCRETE SHALL BE 4000 PSI REG. WT. WITH A MAX. W/C RATIO OF 0.45, AIR ENTRAINMENT OF 3-6 PERCENT, AND A SLUMP RANGE OF 3" TO 5". SUBMIT CONCRETE

#### 2. PROVIDE BAR SUPPORTS AND SPACERS IN ACCORDANCE WITH ACI 315 "MANUAL OF STANDARD PRACTICE FOR DETAILING REINFORCED CONCRETE

3. CONCRETE COVER PROTECTION FOR REINFORCEMENT SHALL BE AS FOLLOWS:

FORMED CONCRETE EXPOSED TO EARTH OR WEATHER:

4. LAP ALL BARS IN ACCORDANCE WITH THE LAP SPLICE SCHEDULE, UNLESS SHOWN OTHERWISE. LAP SPLICES SHALL BE IN ACCORDANCE WITH ACI

STANDARDS CLASS B UNLESS OTHERWISE NOTED BY EOR. 5. EXPOSED EDGES OF CONCRETE SHALL HAVE A 3/4 INCH, 45 DEGREE CHAMFER

6. ALL REINFORCING STEEL SHALL BE ASTM A615, GRADE 60 AND BE FREE OF

LICE SCHEDULE											
	BAF	R SIZE									
#5	#6	#7	#8	#9	#10	#11					
24"	29"	42"	48"	60"	74"	88"					

1. LAP SPLICES ARE BASED ON 4000 PSI REG. WT. CONCRETE, MIN. BAR SPACING OF 8", AND MIN. COVER OF 2".

- RETAINING WALL DESIGN DOES NOT ACCOUNT FOR THE GLOBAL STABILITY OF THE DAM.


17. VERIFICATION OF WALL LOCATION MUST BE DONE BY THE ENGINEER OF RECORD AS WELL AS THE ON SITE GEOTECHNICAL ENGINEER FARMILIAR WITH CAST-IN-PLACE STRUCTURES. EOR MUST PERFORM DAILY SITE VISITS.

#### STRUCTURAL NOTES CONTINUED:

- 1. ALL STRUCTURAL CONCRETE WORK SHALL BE IN ACCORDANCE WITH THE REQUIREMENTS OF THE AMERICA CONCRETE INSTITUTE 301-10 STANDARD\SPECIFICATIONS FOR STRUCTURAL CONCRETE, AMERICAN CONCRETE INSTITUTE 318-11, AND INTERNATIONAL BUILDING CODE 2012.
- 2. ALL STRUCTURAL CONCRETE SHALL BE F'c = 4000 PSI
- 3. ALL STRUCTURAL STEEL SHAPES SHALL CONFORM TO ASTM A992 4. CAST IN PLACE ANCHOR BOLTS SHALL BE ASTM F1554 GRADE 36

6. WELDING:

- 5. MATERIAL: ALL SUPERSTRUCTURE STEEL SHALL BE ASTM A709, GRADE 50 (A572), UNLESS NOTED OTHERWISE. ALL STEEL GALVANIZED AFTER FABRICATION. ALL FASTENERS, UNLESS NOTED OTHERWISE SHALL BE HIGH STRENGTH BOLTS, ASTM A325 TYPE 1 (GALV) WITH ASTM A563 GRADE DH OR HD3 NUT AND ONE F436 WASHER PER BOLT. FASTENERS SHALL BE FURNISHED WITH ROTATIONAL CAPACITY TEST.
- ALL WELDING SHALL BE IN ACCORDANCE WITH AASHTO/AWS D1.5 BRIDGE WELDING CODE AND THE AASHTO FRACTURE CONTROL, WHERE APPLICABLE.
- NON-DESTRUCTIVE TESTES OF ALL WELDS SHALL BE PERFORMED AS FOLLOWS: FILLET WELDS - VISUAL INSPECTION - 100%
- FILLET WELDS MAGNETIC PARTICLE TESTING 10% MIN PER AWS D1.5
- 7. ANCHOR BOLTS: THE ANCHOR BOLTS SHALL BE EITHER CAST-IN-PLACE DURING THE ABUTMENT CONSTRUCTION OR DRILLED AND ANCHORED TO THE ABUTMENTS PRIOR TO THE BRIDGE BEING ERECTED. IF DRILLED AND ANCHORED, THE AMBIENT TEMPERATURE OF AIR AND SUBSTRUCTURE MUST BE ABOVE 35° F AND BELOW 110° F. THE ANCHOR BOLTS SHALL BE ANCHORED USING ULTRABOND 1300 HIGH STRENGTH STRUCTURAL EPOXY OR EQUAL. THE EPOXY ADHESIVE SHALL BE MIXED AND INSTALLED IN ACCORDANCE WITH THE MANUFACTURER'S
- RECOMMENDATIONS. ULTRABOND IS A PRODUCT OF ADHESIVES TECHNOLOGY CORP., 450 EAST COPANS ROAD, POMPANO BEACH, FL 33064, PHONE: 800-892-1880. THE STRUCTURAL EPOXY IS FURTHER DESCRIBED AS A TWO COMPONENT 1:1 RATIO, 100% SOLIDS, HIGH MODULUS, SOLVENT FREE, MOISTURE INSENSITIVE, AND NON-SAG. MEETS ASTM C881-90, TYPE I, II, IV, V GRADE 3, CLASS A, B AND C, AASHTO M235 8. PROFILE GRADE:
- SLOPE IS ASSUMED TO BE 0%. MEMBERS AND BEARING PLATES ARE FABRICATED TO FIT UP ACCURATELY UP TO A GRADE OF 1.5%. IF PROFILE GRADE EXCEEDS 1.5%, THE FABRICATOR SHALL BE NOTIFIED.
- 9. GEOTECHNICAL ENGINEER SHALL APPROVE THE SOIL BEARING CAPACITY.
- 10. ON SITE GEOTECHNICAL ENGINEER SHALL APPROVE THE EXCAVATION FOR THE WALL AND MEET OSHA STANDARDS BEFORE THE START OF CONSTRUCTION.
- 11. THE CONTRACTOR IS RESPONSIBLE FOR ENSURING THE COMPLIANCE WITH OSHA REGULATIONS. 12. AN INDEPENDENT TESTING AGENCY SHALL INSPECT AND APPROVE THE BEARING MATERIALS AND APPROVE THE SUITABILTY OF THE MATERIAL
- 13. BACKFILL REQUIREMENTS: PLACEMENT IN 8-INCH LIFTS AT 95% STANDARD PROCTOR COMPACTION 14. ALL CONTROL JOINTS SHOULD BE INSTALLED WITH CAMFER EDGES AT 25 FT INTERVALS MINIMUM.



#### BUILDING CODE:

INTERNATIONAL BUILDING CODE (IBC), 2018 EDITION, WITH GEORGIA AMENDMENTS. BUILDING OCCUPANCY CLASSIFICATION = USTORIES: ONE

#### ROOF HEIGHT: 8'-6" AREA: 640 SQFT

TYPE OF CONSTRUCTION: II-B UNPROTECTED NON-COMBUSTIBLE

USE: THIS EQUIPMENT WILL BE USED TO SIMULATE A BUILDING FOR FIREFIGHTER SEARCH, RESCUE, AND LIVE-FIRE TRAINING DRILLS. THIS EQUIPMENT WILL ONLY BE USED BY TRAINED FIRE SERVICE PROFESSIONALS OR STUDENTS UNDER THE DIRECT SUPERVISION OF TRAINED FIRE SERVICE PROFESSIONALS AND WILL BE LOCKED/SECURED WHEN NOT IN USE. THE SCOPE OF THIS PROJECT DOES NOT INCLUDE ANY ELECTRIC, PLUMBING, GAS, OR HVAC.

METHOD OF CONSTRUCTION:

THIS EQUIPMENT IS CONSTRUCTED OF SHOP FABRICATED ISO SHIPPING CONTAINERS. SOME OF WHICH ARE INSULATED TO ALLOW REPEATED LIVE-FIRE TRAINING WITHOUT DAMAGING THE STRUCTURE. ONSITE WORK WILL INCLUDE CONSTRUCTING A SHALLOW SPREAD FOOTING FOUNDATION AND ANCHORING THE SHOP FABRICATED SHIPPING CONTAINERS TO THE FOUNDATION.

NRTL LABELING:

THE FACTORY FABRICATED WORK PRODUCT SHALL BE LABELED BY A NATIONALLY RECOGNIZED TESTING LABORATORY (NRTL) AS CONFORMING TO THE FOLLOWING STANDARD: NFPA 1402: 2019 - STANDARD ON FACILITIES FOR FIRE TRAINING AND ASSOCIATED PROPS.

LOADS: ROOFS:

ROOF LIVE LOAD: 50 PSF.

FLOORS: FLOOR LIVE LOAD: 50 PSF.

#### LATERAL:

WIND: 3 SECOND WIND GUST = 100 MPH. RISK CATEGORY = I. EXPOSURE = C.

#### SEISMIC:

IMPORTANCE FACTOR = 1.0. SS = 0.159.S1 = 0.082.

#### TL = 12.Soil Site Class = D.

SDS = 0.170.SD1 = 0.131.SEISMIC DESIGN CATEGORY = B.

BASIC SEISMIC-FORCE RESISTING SYSTEM = SHEAR WALLS OF OTHER CONSTRUCTION. RESPONSE MODIFICATION FACTOR (R) = 2.5. ANALYSIS PROCEDURE USED = EQUIVALENT LATERAL FORCE PROCEDURE.

FOUNDATIONS:

FOUNDATIONS ARE DESIGNED TO BE SUPPORTED ON APPROVED, FIRM, UNDISTURBED SOIL, OR APPROVED, CONTROLLED, COMPACTED, FIRM MATERIAL. DESIGN SOIL BEARING VALUE = 1,000 PSF. BOTTOM OF FOOTING SHALL BE LOCATED 36 INCHES MINIMUM BELOW LOWEST ADJACENT SOIL GRADE. THE ENGINEER ASSUMES NO RESPONSIBILITY FOR THE VALIDITY OF THE BEARING SURFACE CONDITIONS DESCRIBED IN THE DRAWINGS. IT IS RECOMMENDED THAT THE CONTRACTOR RETAIN THE SERVICES OF A REGISTERED GEOTECHNICAL ENGINEER TO VERIFY THE SOIL CONDITIONS PRIOR TO COMMENCEMENT OF EARTHWORK.

#### CONCRETE:

SPECIFIED 28 DAY COMPRESSIVE STRENGTH F'c:

#### FOUNDATIONS ----- 4,000 PSI

GENERAL:

ALL CAST-IN-PLACE CONCRETE CONSTRUCTION SHALL CONFORM TO THE LATEST EDITION OF THE ACI. MECHANICALLY VIBRATE ALL CONCRETE WHEN PLACED UNLESS NOTED OTHERWISE. ADMIXTURES CONTAINING CHLORIDES SHALL NOT BE USED. NO OTHER ADMIXTURES PERMITTED WITHOUT APPROVAL. FOR CONCRETE WITHOUT PLASTICIZER. MAXIMUM SLUMP 4 1/2" AT POINT OF PLACEMENT U.N.O. IF PLASTICIZER IS USED, A HIGHER FINAL SLUMP MAY BE ALLOWED UPON STRUCTURAL ENGINEER'S APPROVAL FOR REINFORCING INFORMATION, SEE REINFORCING SECTION OF G.S.N., PLANS, SCHEDULES AND DETAILS.

UNLESS NOTED OTHERWISE ON THE DRAWINGS, THE EMBEDMENT OF CONDUITS, PIPES, SLEEVES, ETC. OF ANY MATERIAL SHALL NOT BE PERMITTED WITHIN ANY CONCRETE STRUCTURAL ELEMENT.

FLY ASH - IF PERMITTED BY ARCHITECTURAL SPECIFICATIONS, SHALL BE LIMITED TO 25% OF TOTAL CEMENTITIOUS MATERIALS BY WEIGHT. FLY ASH SHALL BE INCLUDED IN THE CALCULATION OF W/C RATIOS SPECIFIED ABOVE. FLY ASH ADDITIVES SHALL NOT BE USED ON SLABS WITH A BURNISHED OR ACID FINISH.

TEST DATA FOR EACH CONCRETE MIX SHALL BE SUBMITTED FOR REVIEW PER CHAPTER 5 OF ACI 318. REFERENCE FIGURE R5.3 FOR SUBMITTAL REQUIREMENTS AND OPTIONS. CONCRETE MIX DESIGNS THAT ARE SUBMITTED WITHOUT THE APPROPRIATE TEST DATA CANNOT BE REVIEWED.

#### **REINFORCING:**

ALL REINFORCING PER CRSI SPECIFICATIONS AND HANDBOOK. ASTM A615 (Fy = 60 KSI / GRADE 60) DEFORMED BARS FOR ALL BARS #5 AND LARGER. ASTM A615 (Fy = 40 KSI / GRADE 40) DEFORMED BARS FOR ALL BARS #4 AND SMALLER. WELDED WIRE FABRIC PER ASTM A185, WIRE PER ASTM A82. NO TACK WELDING OF REINFORCING BARS ALLOWED WITHOUT PRIOR REVIEW OF PROCEDURE WITH THE STRUCTURAL ENGINEER. LATEST ACI CODE AND DETAILING MANUAL APPLY. CLEAR CONCRETE COVERAGES AS FOLLOWS:

CAST AGAINST AND PERMANENTLY EXPOSED TO EARTH ------ 3" EXPOSED TO EARTH OR WEATHER

#5 AND SMALLER ------ 1 1/2" ALL OTHER PER LATEST EDITION OF ACI 318

ASTM SPECIFICATION MARK OR TAG PER IBC 2202.1.

ALL REINFORCING SHALL BE CHAIRED TO ENSURE PROPER CLEARANCES. SUPPORT OF FOUNDATION REINFORCING MUST PROVIDE ISOLATION FROM MOISTURE/CORROSION BY USE OF A PLASTIC OR CONCRETE CHAIR. DUCT-TAPE COVERED REINFORCING IS NOT AN ACCEPTABLE CHAIR.

ALL DIMENSIONS REFERENCED IN DRAWINGS AS "CLEAR" SHALL BE FROM FACE OF STRUCTURE TO EDGE OF REINFORCING, AND SHALL NOT BE LESS THAN STATED, NOR GREATER THAN "CLEAR" DIMENSION PLUS 3/8". ALL OTHERS SHALL BE PLUS OR MINUS 1/4" TYPICAL UNLESS NOTED OTHERWISE.

FIELD BENDING OR STRAIGHTENING OF DEFORMED BARS SHALL BE LIMITED TO #5 BARS AND SMALLER AND SHALL BE FIELD BENT OR STRAIGHTENED ONLY ONCE. ANY BEND SHALL BE LIMITED TO 90 DEGREES. IF FIELD BENDING OR STRAIGHTENING OF #6 BARS OR LARGER IS REQUIRED, OR IF A SECOND BEND IS REQUIRED FOR #5 BARS AND SMALLER, HEAT SHALL BE APPLIED FOR BENDING OR STRAIGHTENING. CONTRACTOR SHALL SUBMIT PROCEDURE FOR APPLYING HEAT TO ENGINEER FOR REVIEW AND APPROVAL PRIOR TO BENDING OR STRAIGHTENING BARS.

#### STRUCTURAL STEEL:

GENERAL:

ALL CONSTRUCTION PER LATEST AISC HANDBOOK. ALL TUBE STEEL SHALL BE ASTM A500 (Fy = 46 KSI). ALL MISCELLANEOUS STEEL UNLESS NOTED OTHERWISE SHALL BE ASTM A36 (Fy = 36 KSI). ALL STRUCTURAL ROLLED STEEL MEMBERS WITH FY GREATER THAN 36 KSI ARE TO BE IDENTIFIED WITH AN

UNLESS NOTED OTHERWISE, ALL BOLTS SHALL BE ASTM A307. ALL BOLTS SHALL BE INSTALLED WITH STEEL WASHERS AT SHORT SLOTTED HOLES USING SNUG TIGHT INSTALLATION, UNLESS NOTED OTHERWISE.

ALL STEEL ASSEMBLIES WILL BE FABRICATED AT THE FIRE TRAINING STRUCTURES (FTS) SHOP IN PHOENIX, AZ. ALL WELDING WILL BE PERFORMED BY THOSE WHO ARE 3G AND 4G GMAW AWS D1.1 CERTIFIED. WELDING IS PERFORMED UNDER THE SUPERVISION OF AN AWS CERTIFIED WELDING INSPECTOR (CWI).

HIGH STRENGTH BOLTS:

ALL HIGH STRENGTH BOLTS SHALL BE ASTM A325N AND SHALL BE INSTALLED AS BEARING TYPE CONNECTIONS WITH THREADS INCLUDED IN SHEAR PLANE. INSTALL WASHERS AND TIGHTEN "SNUG TIGHT" PER AISC SPECIFICATIONS. NO DIRECT TENSION INDICATOR TIGHTENING DEVICES OR ALTERNATE DESIGN FASTENERS ARE PERMITTED WITH "SNUG TIGHT" APPLICATIONS WITHOUT PRIOR APPROVAL OF THE STRUCTURAL ENGINEER. FOR ADDITIONAL INFORMATION, SEE ABOVE.

#### EPOXY ANCHORS:

ALL POST-INSTALLED ANCHORS FOR CONCRETE INSTALLATION SHALL UTILIZE HILTI HIT-HY 200 EPOXY WITH GALVANIZED F1554 GR36 THREADED ANCHOR RODS INSTALLED PER ICC ESR-4868.

#### GENERAL NOTES:

THE STRUCTURAL CONSTRUCTION DOCUMENTS REPRESENT THE FINISHED STRUCTURE. EXCEPT WHERE NOTED, THEY DO NOT INDICATE THE METHOD OF CONSTRUCTION. THE CONTRACTOR SHALL PROVIDE ALL MEASURES NECESSARY TO PROTECT THE STRUCTURE DURING CONSTRUCTION. SUCH MEASURES SHALL INCLUDE, BUT NOT BE LIMITED TO, BRACING, SHORING FOR LOADS DUE TO CONSTRUCTION EQUIPMENT, ETC. THE ENGINEER OF RECORD SHALL NOT BE RESPONSIBLE FOR THE CONTRACTOR'S MEANS, METHODS, TECHNIQUES, SEQUENCES FOR PROCEDURE OF CONSTRUCTION, OR THE SAFETY PRECAUTIONS AND THE PROGRAMS INCIDENT THERETO (NOR SHALL OBSERVATION VISITS TO THE SITE INCLUDE INSPECTION OF THESE ITEMS).

WHERE REFERENCE IS MADE TO VARIOUS TEST STANDARDS FOR MATERIALS, SUCH STANDARDS SHALL BE THE LATEST EDITION AND/OR ADDENDA. ANY ENGINEERING DESIGN, PROVIDED BY OTHERS AND SUBMITTED FOR REVIEW, SHALL BEAR THE SEAL OF A REGISTERED ENGINEER RECOGNIZED BY THE BUILDING CODE JURISDICTION OF THIS PROJECT.

NOTES AND DETAILS ON DRAWINGS SHALL TAKE PRECEDENCE OVER GENERAL STRUCTURAL NOTES AND TYPICAL DETAILS. WHERE NO DETAILS ARE SHOWN, CONSTRUCTION SHALL CONFORM TO SIMILAR WORK ON THE PROJECT, AND/OR AS PROVIDED FOR IN THE CONTRACT DOCUMENTS. WHERE DISCREPANCIES OCCUR BETWEEN PLANS. DETAILS, GENERAL STRUCTURAL NOTES AND SPECIFICATIONS. THE GREATER REQUIREMENTS SHALL GOVERN.

CONTRACTOR SHALL BE RESPONSIBLE FOR VERIFICATION OF ALL DIMENSIONS PRIOR TO START OF CONSTRUCTION. ESTABLISH AND VERIFY ALL OPENINGS AND INSERTS FOR CIVIL, MECHANICAL, PLUMBING AND ELECTRICAL ITEMS WITH THE APPROPRIATE TRADE DRAWINGS AND SUBCONTRACTORS PRIOR TO CONSTRUCTION.

TYPICAL DETAILS MAY NOT NECESSARILY BE CUT ON PLANS, BUT APPLY UNLESS NOTED OTHERWISE.

SPECIAL INSPECTION - STRUCTURAL ONLY:

SPECIAL INSPECTIONS SHALL BE PERFORMED UNDER THE DIRECT SUPERVISION OF A STATE REGISTERED ENGINEER WHO IS FAMILIAR WITH THE STRUCTURAL DESIGN OF THIS PROJECT. THE SUPERVISING ENGINEER SHALL SEAL THE SPECIAL INSPECTION CERTIFICATE.

SPECIAL INSPECTION IS TO BE PROVIDED FOR THE ITEMS LISTED BELOW IN ADDITION TO THE INSPECTIONS CONDUCTED BY THE BUILDING JURISDICTION. "SPECIAL STRUCTURAL INSPECTION" SHALL NOT RELIEVE THE OWNER OR THEIR AGENT FROM REQUESTING THE BUILDING JURISDICTION REQUIRED INSPECTIONS. SPECIAL INSPECTION IS REQUIRED PER CHAPTER 17 FOR THE FOLLOWING:

#### CONCRETE CONSTRUCTION:

1. CONCRETE:

A. DURING THE TAKING OF TEST SPECIMENS. B. NO INSPECTION IS REQUIRED FOR THE PLACEMENT OF FOUNDATION CONCRETE. INSPECTION OF FOUNDATION REINFORCING IS REQUIRED PER "REINFORCING STEEL" SECTION BELOW.

2. REINFORCING STEEL: INSPECTION OF IN-PLACE REINFORCING FOR CONFORMANCE PRIOR TO THE CLOSING OF FORMS OR THE DELIVERY OF CONCRETE TO THE JOBSITE FOR THE FOLLOWING: A. REINFORCING FOR ALL CONCRETE REQUIRED TO HAVE INSPECTION NOTED ABOVE. B. REINFORCING FOR CONCRETE FOUNDATIONS.

. POST-INSTALLED ANCHORS: DURING THE PLACEMENT OF ALL ANCHORS SHOWN ON STRUCTURAL DRAWINGS. A. INSPECTION OF HOLE DIAMETER AND DEPTH. INSPECTION OF HOLE CLEANING WITH WIRE BRUSH AND COMPRESSED AIR. INSPECTION OF ANCHOR INSTALLATION USING SPECIFIED PRODUCT AND MANUFACTURER'S RECOMMENDED + INSTALLATION PROCEDURES.

DUTIES AND RESPONSIBILITIES OF THE SPECIAL INSPECTOR: A. THE SPECIAL INSPECTOR SHALL OBSERVE THE WORK ASSIGNED TO BE CERTAIN IT CONFORMS TO THE APPROVED DESIGN DRAWINGS AND SPECIFICATION. B. THE SPECIAL INSPECTOR IS NOT AUTHORIZED TO APPROVE DEVIATIONS FROM THE DESIGN DRAWINGS OR SPECIFICATIONS, AND ALL DEVIATIONS MUST BE APPROVED BY THE ENGINEER OF RECORD PRIOR TO PROCEEDING WITH THE WORK. ALL REQUESTS FOR DEVIATIONS SHALL BE INITIATED BY THE CONTRACTOR VIA

WRITTEN REQUEST FOR INFORMATION (RFI). C. THE SPECIAL INSPECTOR SHALL FURNISH INSPECTION REPORTS TO THE BUILDING OFFICIAL, AND TO THE ENGINEER OF RECORD. ALL DISCREPANCIES SHALL BE BROUGHT TO THE IMMEDIATE ATTENTION OF THE CONTRACTOR FOR CORRECTION, THEN, IF UNCORRECTED, TO THE DESIGN AUTHORITY AND THE BUILDING OFFICIAL.

D. CONTRACTOR SHALL PROVIDE THE SPECIAL INSPECTOR ACCESS TO ALL ITEMS REQUIRING SPECIAL INSPECTION. ACCESS SHALL BE PROVIDED BY IN-PLACE LADDERS, SCAFFOLDS, LIFTS AND/OR OTHER EQUIPMENT OPERATED BY THE CONTRACTOR'S PERSONNEL AS REQUIRED FOR SAFE OBSERVATION. INSPECTOR IS NOT RESPONSIBLE OR AUTHORIZED TO OPERATE CONTRACTOR'S EQUIPMENT. E. UPON COMPLETION OF THE ASSIGNED WORK THE ENGINEER SHALL COMPLETE AND SIGN THE APPROPRIATE FORMS CERTIFYING THAT TO THE BEST OF THEIR KNOWLEDGE THE WORK IS IN CONFORMANCE WITH THE APPROVED PLANS AND SPECIFICATIONS, AND THE APPLICABLE WORKMANSHIP PROVISIONS OF THE CODE.

		CLAS	s b tensio	n splice le	NGTHS	
CONC PSI	f'c=2,500,	/3,000 PSI	f'c = 4,	,000 PSI	f'c = 5,	000 PSI
BAR LOCATION SIZE (METRIC)	REGULAR	TOP	REGULAR	TOP	REGULAR	TOP
#3 (10)	24"	31"	19"	24"	17"	22"
#4 (13)	32"	41"	25"	32"	22"	29"
<b>#</b> 5 (16)	39"	51 <b>"</b>	31"	40" 28"		36"
#6 (19)	47"	61 <b>"</b>	37"	48"	33"	43"
<b>#</b> 7 (22)	69"	89"	54"	70" 49"		63"
<b>#</b> 8 (25)	78"	102"	62"	80"	55 <b>"</b>	72"
<b>#</b> 9 (29)	88"	115"	70"	91"	63"	81"
<b>#</b> 10 (32)	99"	129"	79"	102"	70 <b>"</b>	91"
<i>#</i> 11 (36)	110"	143"	87"	87" 113" 7		101"

. TOP BARS ARE ANY HORIZONTAL BARS PLACED SO THAT MORE THAN 12" OF FRESH CONCRETE IS CAST IN THE MEMBER BELOW THE REINFORCEMENT. LAP SPLICES SHALL BE CLASS "B" TENSION LAP SPLICES PER LATEST EDITION OF ACI 318 INLESS SPECIFICALLY NOTED OTHERWISE ON THE DRAWINGS OR SCHEDULES. CONTACT STRUCTURAL ENGINEER IF CLEAR SPACING OF REINFORCEMENT IS LESS THAN OR EQUAL TO 2 BAR DIAMETERS (≤2db), OR IF CLEAR COVER IS LESS THAN THE BAR DIAMETER (db). 4. THIS TABLE IS BASED ON NORMAL WEIGHT CONCRETE 5. FOR ADDITIONAL INFORMATION, SEE G.S.N., PLANS, SCHEDULES AND DETAILS.

LAP SCHEDULE FOR REINFORCING STEEL IN CONCRETE 01

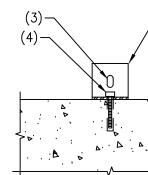


1. CONCRETE PEDESTAL PER DETAIL 03.

2. 6" X 6" X 3/8" BY 6" LONG STEEL ANGLE.

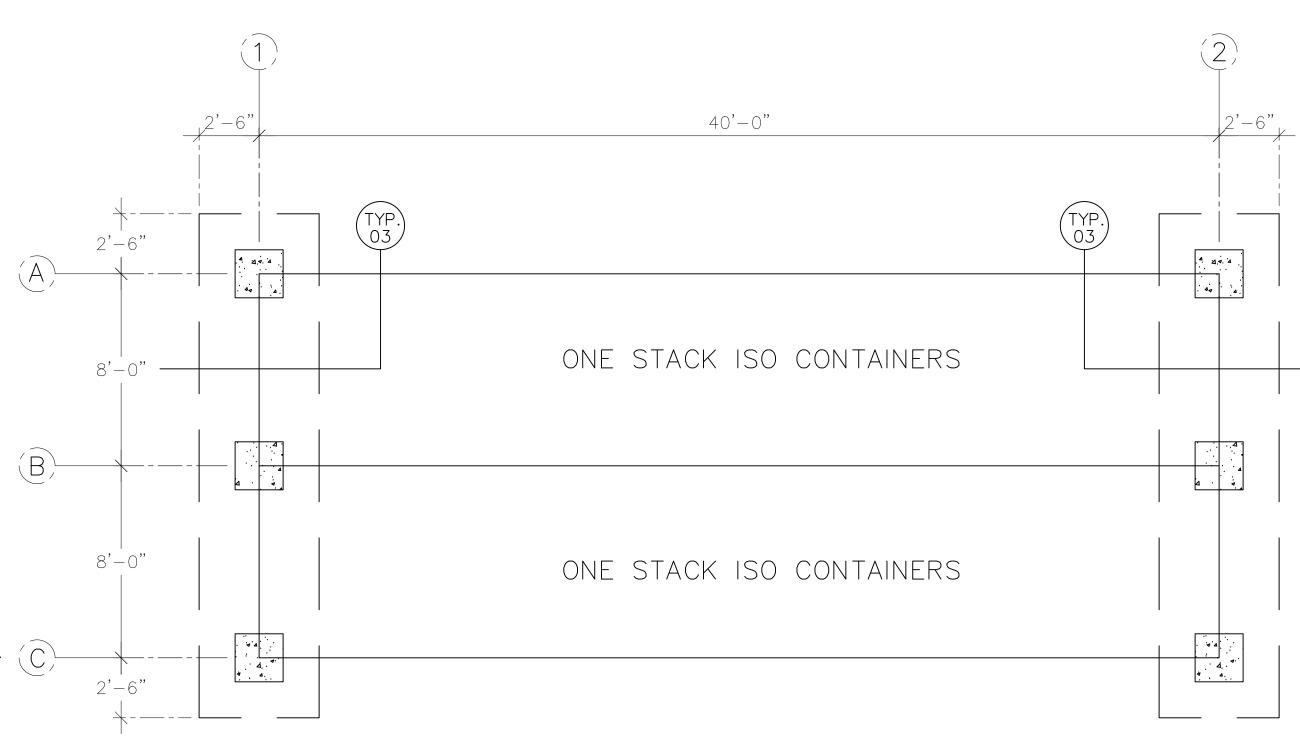
3. 7/8" DIA. A-325 BOLT WITH WASHER AT CONTAINER

ATTACHMENT. 4. 3/4" DIA. EPOXY ANCHOR PER GENERAL STRUCTURAL NOTES WITH EFFECTIVE EMBEDMENT OF 6-3/4" AT FOOTING PEDESTAL.

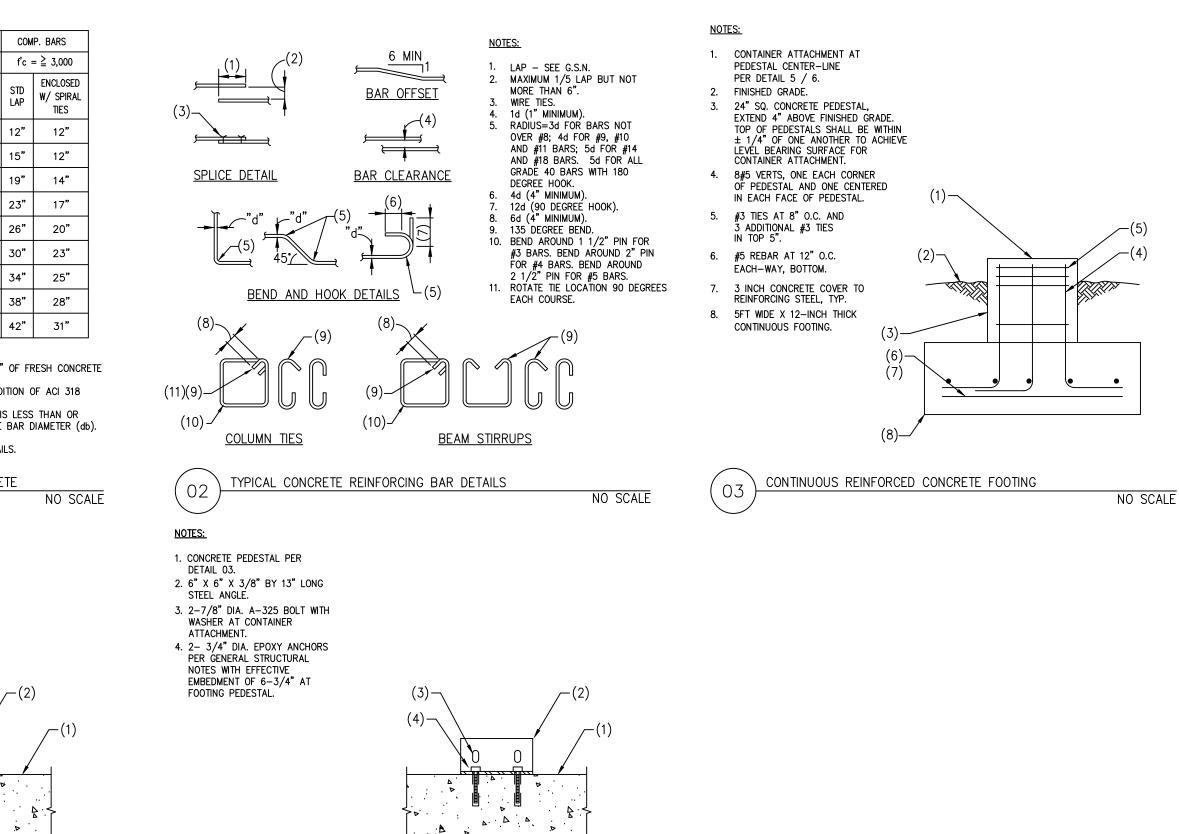


ATTACHMENT ANGLE AT REINFORCED CONCRETE PEDESTAL

04



FOUNDATION PLAN 1/4" = 1'



VDUAL ATTACHMENT ANGLE AT REINFORCED CONCRETE PEDESTAL NO SCALE

THESE DOCUMENTS ARE THE PROPERTY OF FIRE TRAINING STRUCTURES L.L.C (FTS). DOCUMENTS SHALL NOT BE UTILIZED OR REPRODUCED WITHOUT THE APPROVAL IN WRITING BY FTS.

NO SCALE

FIRE TRAINING STRUCTURES, L.L.C.	1005 NORTH 50TH STREET	PHOENIX, AZ 85008	T: (602) 268-6156 WWW.FIRETRAININGSTRUCTURES.COM
HEARD COUNTY, GA	LIVE-FIRE TRAINING FACILITY	<b>1816 GEORGIA 100</b>	FRANKLIN, GA 30217
JOB NC DRAWN ENGINEE DATE	JED R PTB	-2024	NTY, GA
SCALE SHEET	NO PL DET	<sup>'</sup> = 1 TES AN AILS	